United States Department of the Interior Office of Surface Mining Reclamation and Enforcement

> Environmental Assessment Spring Creek Mine Big Horn County, Montana Mining Plan Modification for Federal Coal Lease MTM-94378

> > September 2016



Prepared by: U.S. Department of the Interior Office of Surface Mining Reclamation and Enforcement Program Support Division 1999 Broadway, Suite 3320 Denver, CO 80202 PH: 303-293-5000 / FAX: 303-293-5032

TABLE OF CONTENTS

1.0 F	Purpos	e and Need	I-I
١.١	l Intro	oduction	
1.2	2 Bacl	ground	I-2
	1.2.1	Statutory and Regulatory Background	I-7
1.3	8 Purp	oose and Need	I-8
1.4	4 Reg	ulatory Framework and Necessary Authorizations	I-8
1.5	5 Issu	es Identification	
1.6	6 Cro	sswalk of Resource Areas	
1.7	7 Publ	ic Involvement	1-12
2.0	Prop	osed Action and Alternatives	2-1
2.1	l Des	cription of Alternatives	2-1
	2.1.1	Proposed Action	2-2
	2.1.2	No Action Alternative	2-3
	2.1.3	Alternatives Considered but Eliminated from Detailed Analysis	2-3
	2.1.3.	I Underground Mining Alternative	2-3
	2.1.3.2	2 Low or No Pollutant Emitting Equipment	2-4
	2.1.3.	3. Air Quality Mitigation Alternatives	2-4
2.2		ting Operations (Conditions Common to the Proposed Action and th on Alternative)	
	2.2.1	Mining Plan and Mining Operations	2-5
	2.2.2	Current Bonding and Bond Release Status	2-5
	2.2.3	Existing Stipulations and Mitigation Measures	2-6
3.0	Affec	ted Environment	3-1
3.1	l Air	Quality	3-1
	3.1.1	National and Montana Ambient Air Quality Standards	3-2
	3.1.2	Attainment/Non-Attainment Area Designations	3-2
	3.1.3	Background	3-3
	3.1.4	Existing Spring Creek Mine Air Quality Summary	3-5
	3.1.4.	I Air Quality-Particulate Matter	3-5
	3.1.4.2	2 Emissions of Oxides of Nitrogen (NO _{\times}) and Ozone (O ₃)	3-7
	3.1.4.	3 Air Quality Related Values (AQRVs)	3-10

	3	1.4.3.1 Visibility	3-10
		1.4.3.2 Air Quality Related Values Related to Coal Combustion	
		1.4.3.3 Acidification of Lakes	
		4 Greenhouse Gases (GHG)	
32		er Resources	
	.2.1	Groundwater	
_	.2.2	Surface Water	
_	.2.3	Water Rights	
_		llife	
	.3.1	Big Game	
3.	.3.2	Raptors	
3.	.3.3	Greater Sage-Grouse (GRSG)	
3.	.3.4	Threatened, Endangered, and Candidate Species and Other Species of	
		Special Interest	3-23
	3.3.4.1	Threatened, Endangered, and Candidate Species	3-23
	3.3.4.2	2 Other Species of Special Interest	3-24
3.4	Cult	ural Resources	3-24
3.5	Soci	oeconomics	3-25
3	.5.1	Local Economy	3-25
3	.5.2	Population	3-26
3.	.5.3	Employment	3-26
4.0	Envir	onmental Consequences/Cumulative Impacts	4-1
4 . I	Intro	oduction	4-1
4	.1.1	Summary Comparison of Direct and Indirect Environmental Impacts	4-3
4.2	Тор	ography and Physiography	4-3
4	.2.1	Direct and Indirect Effects	4-3
	4.2.1.1	Proposed Action	4-3
	4.2.1.2	2 No Action Alternative	4-6
4	.2.2	Cumulative Effects	4-6
4	.2.3	Mitigation Measures	4-6
4.3	Geo	logy, Mineral Resources, and Paleontology	
4	.3.1	Direct and Indirect Effects	
	4.3.1.1	Proposed Action	4-6

4.3.1.2 No Action Alternative	4-7
4.3.2 Cumulative Effects	4-7
4.3.3 Mitigation Measures	4-7
4.4 Air Quality	4-8
4.4.1 Particulate Matter	4-8
4.4.1.1 Direct and Indirect Effects	4-8
4.4.1.1.1 Proposed Action	4-8
4.4.1.1.2 No Action Alternative	4-11
4.4.1.2 Cumulative Effects	4-11
4.4.1.3 Mitigation Measures	4-11
4.4.2 Emissions of Nitrogen Oxides (NO _X) and Ozone (O ₃)	4-11
4.4.2.1 Direct and Indirect Effects	4-11
4.4.2.1.1 Proposed Action	4-11
4.4.2.1.2 No Action Alternative	4-12
4.4.2.2 Cumulative Effects	4-13
4.4.2.3 Mitigation Measures	4-13
4.4.3 Air Quality Related Values (AQRVs)	4-13
4.4.3.1 Direct and Indirect Effects	4-13
4.4.3.1.1 Proposed Action	4-13
4.4.3.1.2 No Action Alternative	4-14
4.4.3.2 Cumulative Effects	4-14
4.4.3.3 Mitigation Measures	4-15
4.4.4 Greenhouse Gas Emissions	4-15
4.4.4.1 Direct and Indirect Effects of the Proposed Action	4-15
4.4.4.1.1 Proposed Action	4-15
4.4.4.1.2 No Action Alternative	4-16
4.4.4.2 Cumulative Effects	4-17
4.4.4.3 Mitigation Measures	4-17
4.4.5 Climate Change Cause and Effect	4-18
4.4.5.1 Proposed Action/No Action Alternative	4-18
4.4.5.2 Cumulative Effects	4-19
4.4.5.2.1 Direct and Indirect Effects on the Proposed Action/No Action Alternative	4-20

4.5 Water Resources	4-21
4.5.1 Groundwater	4-21
4.5.1.1 Direct and Indirect Effects	4-21
4.5.1.1.1 Proposed Action	4-21
4.5.1.1.2 No Action Alternative	4-22
4.5.1.2 Cumulative Effects	4-26
4.5.1.3 Mitigation Measures	4-26
4.5.2 Surface Water	4-26
4.5.2.1 Direct and Indirect Effects	4-26
4.5.2.1.1 Proposed Action	4-26
4.5.2.1.2 No Action Alternative	4-26
4.5.2.2 Cumulative Effects	4-27
4.5.2.3 Mitigation Measures	4-27
4.5.3 Water Rights	4-27
4.5.3.1 Direct and Indirect Effects	4-27
4.5.3.1.1 Proposed Action	4-27
4.5.3.1.2 No Action Alternative	4-28
4.5.3.2 Cumulative Effects	4-28
4.5.3.3 Mitigation Measures	4-28
4.6 Alluvial Valley Floors	4-28
4.6.1 Direct and Indirect Effects	4-28
4.6.1.1 Proposed Action	4-28
4.6.1.2 No Action Alternative	4-28
4.6.2 Cumulative Effects	4-29
4.6.3 Mitigation Measures	4-29
4.7 Wetlands (Aquatic Resources)	4-29
4.7.1 Direct and Indirect Effects	4-29
4.7.1.1 Proposed Action	4-29
4.7.1.2 No Action Alternative	4-29
4.7.2 Cumulative Effects:	4-29
4.7.3 Mitigation Measures	4-29
4.8 Soil	

4.8.1 Direct and Indirect Effects	
4.8.1.1 Proposed Action	4-29
4.8.1.2 No Action Alternative	4-30
4.8.2 Cumulative Effects	4-30
4.8.3 Mitigation Measures	4-30
4.9 Vegetation	4-30
4.9.1 Direct and Indirect Effects	4-30
4.9.1.1 Proposed Action	4-30
4.9.1.2 No Action Alternative	4-30
4.9.2 Cumulative Effects	4-31
4.9.3 Mitigation Measures	4-31
4.10 Wildlife	4-31
4.10.1 Big Game	4-32
4.10.1.1 Direct and Indirect Effects	4-32
4.10.1.1.1 Proposed Action	4-32
4.10.1.1.2 No Action Alternative	4-32
4.10.1.2 Cumulative Impacts	4-33
4.10.1.3 Mitigation Measures	4-33
4.10.2 Raptors	4-33
4.10.2.1 Direct and Indirect Effects	4-33
4.10.2.1.1 Proposed Action	4-33
4.10.2.1.2 No Action Alternative	4-33
4.10.2.2 Cumulative Impacts	4-34
4.10.2.3 Mitigation Measures	4-34
4.10.3 Greater Sage-Grouse (GRSG)	4-34
4.10.3.1 Direct and Indirect Effects	4-34
4.10.3.1.1 Proposed Action	4-34
4.10.3.1.2 No Action Alternative	4-35
4.10.3.2 Cumulative Impacts	4-35
4.10.3.3 Mitigation Measures	4-35
4.10.4 Threatened, Endangered, and Candidate Species and Other Species Special Interest	
4.10.4.1 Direct and Indirect Effects	

4	.10.4.1.1 Proposed Action	4-36
4	.10.4.1.2 No Action Alternative	4-37
4.10.4	I.2 Cumulative Impacts	4-37
4.10.4	I.3 Mitigation Measures	4-37
4.11 Ow	nership and Use of Land	4-37
4.11.1	Direct and Indirect Effects	4-37
4.11.	.I Proposed Action	4-37
4.11.	.2 No Action Alternative	4-38
4.11.2	Cumulative Impacts	4-38
4.11.3	Mitigation Measures	4-38
4.12 Cul	tural Resources	4-38
4.12.1	Direct and Indirect Effects	4-38
4.12.	.I Proposed Action	4-38
4.12.	.2 No Action Alternative	4-38
4.12.2	Cumulative Impacts	4-38
4.12.3	Mitigation Measures	4-39
4.12.4	Unanticipated Discoveries	4-39
4.13 Visu	al Resources	4-39
4.13.1	Direct and Indirect Effects	4-39
4.13.	.I Proposed Action	4-39
4.13.	.2 No Action Alternative	4-39
4.13.2	Cumulative Impacts	4-40
4.13.3	Mitigation Measures	4-40
4.14 Noi	se	4-40
4.14.1	Direct and Indirect Effects	4-40
4.14.	.I Proposed Action	4-40
4.14.	.2 No Action Alternative	4-40
4.14.2	Cumulative Impacts	4-41
4.14.3	Mitigation Measures	4-41
4.15 Tra	nsportation Facilities	4-41
4.15.1	Direct and Indirect Effects	4-41
4.15.	.I Proposed Action	4-41

	4.15.1	I.2 No Action Alternative	.4-41
4	.15.2	Cumulative Impacts	.4-42
4	.15.3	Mitigation Measures	.4-42
4.10	6 Haza	ardous and Solid Waste	.4-42
4	.16.1	Direct and Indirect Effects	.4-42
	4.16.1	I.I Proposed Action	.4-42
	4.16.1	I.2 No Action Alternative	.4-42
4	.16.2	Cumulative Impacts	.4-43
4	.16.3	Mitigation Measures	.4-43
4. 1	7 Soci	ioeconomics	.4-43
4	.17.1	Direct and Indirect Effects	.4-43
	4.17.1	I.I Proposed Action	.4-43
	4.17.1	I.2 No Action Alternative	.4-44
4	.17.2	Cumulative Impacts	.4-44
4	.17.3	Mitigation Measures	.4-44
4.18	B Shoi	rt Term Uses and Long Term Productivity	.4-44
4.19	9 Una	voidable Adverse Effects	.4-44
5.0	Cons	sultation and Coordination	5-1
5. I	Publ	lic Comment Process	5-1
5.2	Prep	parers and Contributors	5-I
5.3	Dist	ribution of the EA	5-2
6.0	Refer	rences and Abbreviations/Acronyms	6-I
6. I	Refe	erences	6-1
6.2	Abb	previations/Acronyms	.6-10
LIST	OF T	ABLES	
Table	1-1.	Comparison of the Past and Present Actions Related to the Addition of the Remaining Federal Coal Associated with Federal Coal Lease MTM 94378	I -7
Table	I-2.	Crosswalk of Resources Analyzed in the 2006 LBA Expansion EA ⁺ and in OSMRE's 2016 LBA1 EA	

Table 2-1.	Summary Comparison of Coal Production, Surface Disturbance, Mine Life,	
	and Employees for the No Action Alternative and Proposed Action	
	Specific to MTM 94378, as of December 31, 2015	2-2

Table 2-2.	Total Mine Disturbance/Reclamation/Bond Release Acres ¹ , 2012 through December 31, 2015	2-6
Table 3-1.	Federal and Montana Ambient Air Quality Standards	3-3
Table 3-2.	PM_{10} Concentration Values (Annual Mean STP $\mu g/m^3)$ for the SCM, 2008 – 2015 1	3-6
Table 3-3.	PM ₁₀ Concentration Values (Annual High [24-Hour] STP μg/m ³) for the SCM, 2008-2015	3-6
Table 3-4.	Measured PM _{2.5} Concentrations ¹ in Sheridan, Wyoming-Highland Park (2008-2012) and Meadowlark Elementary (2012-2015)	3-7
Table 3-5.	Estimated Annual Mean STP PM _{2.5} Concentrations (µg/m³)	3-7
Table 3-6.	Estimated Annual High 24-Hour STP PM _{2.5} Concentrations (µg/m ³)	3-7
Table 3-7.	Measured NO ₂ Concentrations in Rosebud County, Montana, 2008-2015, 98th Percentile 1-Hour NO ₂ Concentrations (μ g/m ³)	3-8
Table 3-8.	Measured O_3 Concentrations (4 th -Highest Daily Maximum Value) at AQS Monitoring Site 300870001, 2010 – 2015	3-8
Table 3-9.	Estimated Annual PM _{10,} PM _{2.5} , SO2, NO _x , and Hg Contributions from Coal Combustion ¹ , 2012-2015	3-11
Table 3-10.	Measured Hydrogen Ion (H+) Concentrations ¹ at Monitoring Site MT00, 2008–2014	3-12
Table 3-11.	Estimated Equivalent CO_2 (CO_2e) Emissions ¹ From Coal Mined at the SCM, 2012-2015	3-12
Table 3-12.	Peak GRSG Counts at Leks Within the Spring Creek Mine Annual Monitoring Area During Spring 2015	3-23
Table 3-13.	Historic Coal Production for Montana and Big Horn and Rosebud Counties	3-25
Table 3-14.	Historic Values of Coal Sold for Montana	3-26
Table 3-15.	Royalty Payments from Coal Production at the SCM, 2012-2015	3-26
Table 4-1.	Summary Comparison of Direct and Indirect Environmental Impacts	4-4
Table 4-2.	SCM Particulate Matter Dispersion Modeling Results	4-9
Table 4-3.	Estimated Annual PM ₁₀ , PM _{2.5} , SO ₂ , NO _x , and Hg Contributions from Coal Combustion for 2012-2015 and 2016-2021, Compared to U.S. Total Emissions	4-14
Table 4-4.	Estimated Annual Equivalent CO_2 (CO_2e) Emissions ¹ for the Proposed Action from Coal Mined at the SCM (2012 through 2015, and 2016-2021 Average)	4-16

Table 4-5.	Estimated Annual Equivalent CO ₂ (CO ₂ e) Emissions ¹ for the No Action Alternative from Coal Mined at the SCM (2012 through 2015, and 2016- 2021 Average)4-17
Table 4-6.	Unavoidable Adverse Effects of the Proposed Action4-45
Table 5-1.	OSMRE Personnel
Table 5-2.	Third Party Contractor Personnel5-2
LIST OF F	IGURES
Figure 3-1.	Visibility in the Northern Cheyenne Indian Reservation Area – Site MT003-11
	1APS
Map I-I.	General Location Map with of the EA TractI-4
Map I-2.	Configuration of the Proposed EA Tracts and Coal Leases within the Spring Creek Mine Permit BoundaryI-5
Map 3-1.	Wind Rose and Air Quality and Meteorological Monitoring Stations at the Spring Creek Mine
Мар 3-2.	Regional Air Quality Monitoring Sites3-9
Мар 3-3.	Active Groundwater Monitoring Locations at the Spring Creek Mine
Map 3-4.	Interpretative Potentiometric Groundwater Surface in the Uppermost Aquifers (Overburden, Clinker, Spoils and Anderson/Dietz Coal Seam), as of 2015
Мар 3-5.	Watersheds and Surface Drainages Associated with the Spring Creek Mine3-17
Map 3-6.	Surface Drainages and Surface Water Monitoring Sites at the Spring Creek Mine3-18
Мар 3-7.	Wildlife Use Associated with the EA Tracts within the Spring Creek Mine Area
Мар 4- 1.	Maximum Modeled PM10 and PM2.5 Concentrations at the Spring Creek Mine Ambient Air Boundary for the Year 20184-10
Мар 4-2.	Predicted Drawdown in the Anderson-Dietz Aquifer4-23
Мар 4-3.	Predicted 10-Foot Drawdown in the DI, DIL, and DIU Aquifers4-24
Map 4-4.	Predicted 10-Foot Drawdown in the D2 and D3 Aquifers4-25

LIST OF APPENDICES

Appendix A	Court-Related Documents for Federal Lease Modification Approval - MTM 94378
Appendix B	Standard and Special Lease Stipulations Developed for Lease by Application Tracts

- Appendix C Spring Creek Mine Observed Wildlife Species List and special Status Species Affects Determinations Summary Tables for Federal Lease Modification Approval-MTM 94378
- Appendix D Cultural Resource Management Inside SMP C1979012
- Appendix E Public Mailing Lists and Summaries of Scoping and LBA1 EA Review Comment Summaries and LBA1 EA Review Comment Response Log
- Appendix F Greenhouse Gas Emissions Calculations
- Appendix G PM₁₀, PM_{2.5}, SO₂, NO_x, and Hg Contributions from Coal Combustion Calculations

I.0 Purpose and Need

I.I Introduction

The Environmental Assessment for the Spring Creek Mine Federal Coal Lease MTM 94378 Mining Plan Modification (EA) has been prepared by the Office of Surface Mining Reclamation and Enforcement (OSMRE), Western Region. This environmental assessment is related to developments associated with the U.S. Department of the Interior (DOI) Assistant Secretary, Land and Minerals Management (ASLM) 2012 federal mining plan modification approval for the Spring Creek Mine (SCM) for federal coal lease MTM 94378, as applied for by Spring Creek Coal Company (SCC). The 2012 federal mining plan modification approval was challenged by two sets of plaintiffs in separate legal actions that were consolidated and considered together by the United States District Court for the District of Montana (Montana District Court). On January 21, 2016, the Court issued a decision largely adopting the Magistrate Judge's findings and recommendations and holding that OSMRE had failed to fulfill certain of its obligations under the National Environmental Policy Act (NEPA) when it approved the 2012 federal mining plan modification. WildEarth Guardians v. U.S. Office of Surface Mining Reclamation and Enforcement, et al., Civil Nos. 14-13-SPW & 14-103-SPW (U.S. District Court of Montana 2016). According to the Court's order, OSMRE had failed to notify the public after it had issued its Finding of No Significant Impact (FONSI) for the federal mining plan modification in contravention of 43 CFR § 46.305(c). The Court also held that OSMRE had failed to adequately explain in its FONSI that OSMRE had taken a "hard look" at the environmental effects of approving the 2012 federal mining plan modification. Because of these deficiencies in OSMRE's NEPA compliance, the Court ordered OSMRE to prepare an updated EA within 240 days to analyze the environmental effects of the mining plan modification for lease MTM 94378. The Court did not vacate the 2012 federal mining plan modification, but instead deferred vacatur for 240 days (until September 17, 2016) to provide OSMRE time to prepare the updated EA. As indicated in the Court's 2016 Decision, the deferral of the vacatur for 240 days would allow OSMRE the opportunity to correct the NEPA violations without having detrimental consequences for SCC and its employees. In order to allow additional time for public comment, on June 27, 2016, the Court deferred vacatur for an additional 14 days (until October 3, 2016). Copies of the Magistrate Judge's October 23, 2015 recommendation and the Court's January 21, 2016 opinion and order are provided in **appendix A**.

OSMRE is the lead federal agency responsible for development of this EA because OSMRE has been delegated the authority to make a recommendation to the ASLM regarding the approval, disapproval, or approval with conditions of federal mining plan modifications (OSMRE 1999). Using criteria outlined in OSMRE's Handbook for Implementing the National Environmental Policy Act (OSMRE 1989), the DOI's Departmental Manual (DM) Part 516 (DOI 2004), the Council on Environmental Quality (CEQ) Regulations for Implementing the Procedural Provisions of the National Environmental Policy Act (CEQ 2005), and NEPA regulations (43 Code of Federal Regulations (CFR) Part 43), OSMRE determined that this EA would tier to and incorporate by reference analyses included in the Environmental Assessment for Spring Creek Coal Lease by Application MTM 94378 EA# MT-020-2007-34 (hereafter 2006 LBA EA, BLM 2006), which was prepared by the Bureau of Land Management (BLM). OSMRE was a cooperating agency on the 2006 LBA EA. The 2006 LBA EA was the NEPA analysis document used by OSMRE to recommend approval of the 2012 SCC federal mining plan modification.

Incorporation by reference and tiering provide opportunities to reduce paperwork and redundant analysis in the National Environmental Policy Act (NEPA) process. When incorporating by reference, the author refers to other available documents that cover similar issues, effects, and/or resources considered in the NEPA analysis that is being prepared. Incorporation by reference allows brief summarizations of relevant portions of other documents rather than repeating them. Tiering is a form of incorporation by reference that refers to previous EAs or Environmental Impact Statements (EIS).

Incorporation by reference is a necessary step in tiering, but tiering is not the same as incorporation by reference. Tiering allows for narrowing the scope of the subsequent analysis and focuses on issues that are ripe for decision-making, while incorporation by reference does not. Only EAs or EISs may be tiered to, whereas one may incorporate by reference from any type of document.

Tiering uses the coverage of general matters in broader NEPA documents in subsequent, narrower NEPA documents (40 CFR 1508.28, 40 CFR 1502.20). This allows the tiered NEPA document to narrow the range of alternatives and concentrate solely on the issues not already addressed. Tiering is appropriate when the analysis for the proposed action will be a more site-specific or project-specific refinement or extension of the existing NEPA document.

The author may tier to a NEPA document for a broader action when the narrower action is clearly consistent with the decision associated with the broader action. In the tiered document, there is no need to reexamine alternatives analyzed in the broader document. The tiered document is focused on those issues and mitigation measures specifically relevant to the narrower action but not analyzed in sufficient detail in the broader document. The 2006 LBA EA can be accessed on line at:

http://www.blm.gov/pgdata/etc/medialib/blm/mt/field_offices/miles_city/coal.Par.88925.File.tmp/s pringcreekEA.pdf.

OSMRE has not reevaluated all potential impacts previously analyzed in the 2006 LBA EA. Rather, this EA will rectify those specific procedural deficiencies in OSMRE's documentation and approval of the NEPA analysis for the 2012 federal mining plan modification and will also analyze potential changes to the extent or nature of those potential impacts previously evaluated, based on information included in State Mining Permit (SMP) C1979012 (SCC 2014) and new information related to the environmental consequences specific to this action. Disturbance and permitboundary changes incorporated at the SCM since June 27, 2012 have been included in this EA.

I.2 Background

The SCM is located in Big Horn County, Montana, approximately 32 miles north of Sheridan, Wyoming (map I-I). Coal has been mined on a commercial scale at the SCM since 1979. Ownership of the surface and mineral estate within the permit boundary was thoroughly discussed in section 3.11 of the 2006 LBA EA and surface and mineral estate ownership has not changed since 2006. The SCM is currently recovering coal under eight distinct coal leases, as indicated below and shown on map I-2:

- I. State Coal Lease 1099-00,
- 2. State Coal Lease 1100-00,
- 3. State Coal Lease 1101-00,
- 4. State Coal Lease 1088-05,
- 5. Federal Coal Lease MTM 069782,
- 6. Federal Coal Lease MTM 088405,
- 7. Federal Coal Lease MTM 094378, and
- 8. Scrutchfield Coal Lease (private coal).

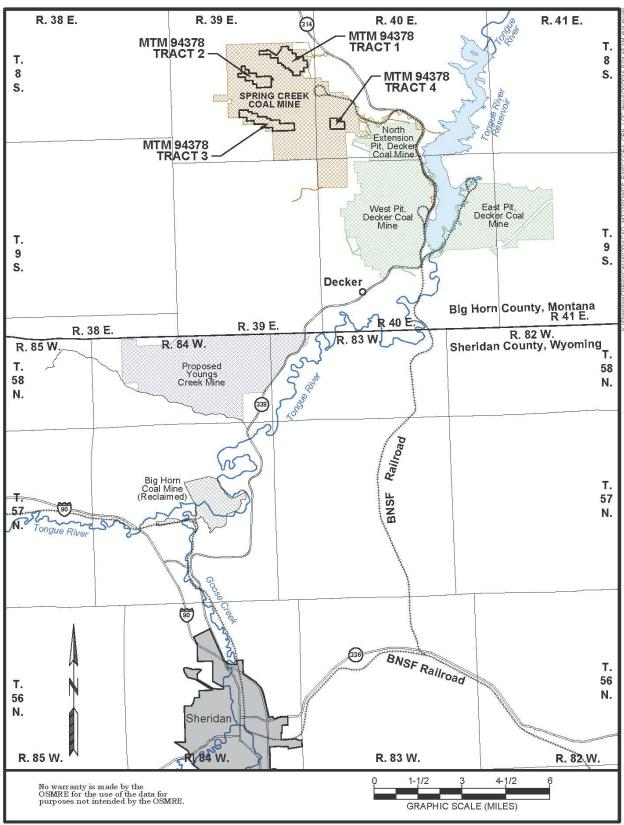
Coal is mined using conventional surface-mining methods and shipped from an onsite railroad loading facility to electric utilities and industrial customers in the northwest, midwest, northeast, and southwest United States, various Canadian provinces, and exported to Asian utility customers via the Westshore Terminal in British Columbia, Canada (Cloud Peak Energy [CPE] 2015a). In 2014, approximately 73 percent of coal from the SCM was shipped to U.S. markets, approximately 24 percent went to Asian markets, and approximately three percent went to Canadian markets. As approved in the 2012 federal mining plan modification, SCC could continue mining operations (mining, processing, and shipping coal) through approximately 2025.

In anticipation of needed additional coal reserves, SCC, operator of the SCM, filed an application in 2005 with BLM to lease federal coal in four separate tracts, under leasing on application regulations (also known as LBA regulations) at 43 CFR §3425.1 and the provisions of the Energy Policy Act of 2005 (EPCA, Government Publishing Office (GPO) 1982 and U.S. Congress Public Law No: 109-58 2005, respectively). The four tracts were applied for as maintenance tracts for the SCM to maintain operation at the mine's current average annual level of production of 18 million tons per year (Mtpy), and were assigned case file number MTM 94378.

BLM prepared the 2006 LBA EA to satisfy LBA NEPA requirements for LBAs. The 2006 LBA EA analyzed the potential impacts associated with approving the lease of the federal coal associated with MTM 94378, which would allow SCM to continue producing coal at the current rate of 18 Mtpy instead of ceasing production, as recoverable coal reserves were nearly exhausted. As stated previously, OSMRE was a cooperating agency on this EA. Based on the NEPA evaluation included in the 2006 LBA EA, BLM concluded that the coal within the tracts was acceptable for leasing and that maximum economic recovery of the federal coal would be achieved by mining the tracts. BLM selected a modification of the 2006 LBA EA Proposed Action that removed approximately 89.9 acres of federal coal from the proposed lease that was associated with a prairie falcon eyrie and a rock art site in Tract 1. The modified tracts included approximately 1,117.7 acres of federal coal.

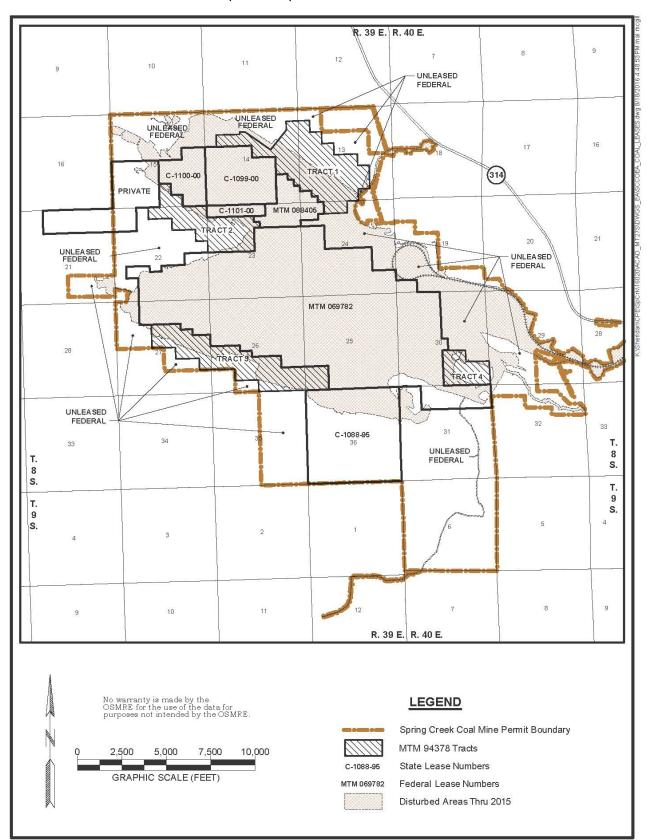
After providing the public a 30-day public comment period and after conducting a public hearing on the proposed lease sale in Billings, MT, BLM issued a FONSI for the modified lease on March 2, 2007. The only comment received during the 30-day public comment period and BLM's December 6, 2006 public meeting in Billings, MT was one verbal comment at the public hearing in support of the project. BLM offered lease MTM 94378 for competitive sale on April 17, 2007. The lease of federal coal associated with MTM 94378 was issued to SCC on November 9, 2007 with an effective date of December 1, 2007. The MTM 94378 tracts as leased are shown on **map 1-2**.

Chapter I- Purpose and Need



Map I-I. General Location of the Court-Ordered EA Tracts.

Chapter I- Purpose and Need



Map 1-2. Configuration of the Proposed Court-Ordered EA Tracts and Coal Leases within the Spring Creek Coal Mine Permit Boundary.

In order to comply with the Surface Mining Control and Reclamation Act of 1977 (SMCRA), SCC requested a permit revision from the Montana Department of Environmental Quality (MDEQ) to include the federal coal from the newly acquired MTM 94378. SCC submitted the permit application package (PAP) to MDEQ on January 23, 2008 under the approved Montana State Program for a permit revision (Amendment Application 00183) for SMP C1979012. The PAP included modifications to include coal from MTM 94378 and from previously approved MTM 069782 and MTM 088405, which would open access to MTM 94378. MDEQ determined SCC's application to be administratively complete on August 6, 2009. MDEQ completed a checklist EA pursuant to the Montana Environmental Policy Act (MEPA) to assess the potential environmental impacts of the PAP in May 2011 (MDEQ 2011a). While checklist EAs generally provide a less detailed form of NEPA analysis, the MDEQ checklist EA fulfilled MEPA requirements based on the level of analysis and the anticipated degree of public involvement, which depended on the significance of the potential or identified environmental impacts (Montana Legislature 2002). Following a public comment period during which no comments were received, MDEQ approved the permit revision on June 21, 2011 (MDEQ 2011b).

SCC also received mining authorization for federal lease MTM 94378 through the federal mining plan modification process required by the Mineral Leasing Act of 1920 (MLA). The federal mining plan modification was initially proposed to OSMRE by SCC in 2008. Following a consultation and review process, OSMRE issued a FONSI on June 5, 2012 recommending to the ASLM approval of the SCM federal mining plan modification. The ASLM approved the federal mining plan modification on June 27, 2012 to add approximately 1,117.7 acres of federal coal and approximately 1,224.0 acres of disturbance to the previously approved federal mine plan area that included all of leases MTM 069782 and MTM 088405. The BLM issued FONSI and DR for the 2006 LBA EA suggested that approximately 799.4 acres could be disturbed associated with MTM 94378. Based on a reevaluation of available data for the 2011 amendment to SMP C1979012, the disturbance amount specific to MTM 94378 was revised downward to 627.9 acres. Because mining has been ongoing within the MTM 94378 tracts since the federal mining plan modification was approved in 2012, as of December 2015, approximately 18.4 million tons (Mt) of the 103.2 Mt of federal coal have been recovered and 124.2 acres of the 627.9 acres have been disturbed in association with recovering the federal coal within the four tracts (table 1-1). Therefore, approximately 84.8 Mt of federal coal remain to be recovered and approximately 503.7 acres of approved disturbance associated with MTM 94378 have yet to be disturbed. The 2012 federal mining plan modification boundary and the federal coal lease tracts in relation to the SCM, including the current disturbance, are shown on map 1-2.

Table I-I provides a comparison of the tonnages of federal coal *added* as a result of the approval of the MTM 94378 federal coal lease, the 2011 revision to SMP C1979012, the 2012 federal mining plan modification, and the 2015 tonnages with and without the federal mining plan approval. It is important to note that the estimates of recoverable federal coal included in the MDEQ's 2011 environmental assessment for SCC's Pearson Creek Amendment for SMP C1979012 and OSMRE's 2012 federal mining plan decision document (MPDD) differ from the amount of recoverable federal coal included in federal lease MTM 94378 approved by BLM in 2007. The 5.3 Mt difference in the amount of recoverable coal is due to the reanalysis of geologic data by SCC and the subsequent refinement of estimates of the federal coal available for recovery. For the purposes of this environmental analysis, the recoverable tons of 103.2 Mt from the 2007 BLM approval of MTM 94378 lease sale was chosen to estimate the environmental effects of the project.

Table 1-1.Comparison of the Past and Present Actions Related to the Addition of
the Remaining Federal Coal Associated with Federal Coal Lease MTM
94378

ltem	BLM Approval of 2007 MTM 94378 Lease Sale EA	State Approval of 2011 MDEQ Pearson Creek Amendment	ASLM Approval of 2012 SCM's Federal Mining Plan	Federal Mining Plan Modification Not Approved As of December 31, 2015	Federal Mining Plan Modification Approved As of December 31, 2015 (Proposed Action)
Mineable Federal Coal ¹	108.6 Mt	102.9 Mt	102.9 Mt	0 Mt	89.3 Mt
Recoverable Federal Coal ²	103.2 Mt	97.9 Mt ^{<u>3</u>}	97.9 Mt	0 Mt	84.8 Mt ⁴
Coal Lease Area- Federal Leases	I,II7.7 acres	I,II7.7 acres	I,II7.7 acres	0 acres	I,II7.7 acres
Total Area to Be Disturbed	799.4 acres	1,224.0 acres ⁵	1,224.0 acres ⁵	35.5 acres ⁶	503.7 acres ^z
Estimated Average Annual	15 Mt	20 Mt	19 Mt	5 Mt ^ª	l8 Mt
Years Added	6.9 yrs.	4.9 yrs.	5.2 yrs.	0 yrs.	4.7 yrs.

Calculated from recoverable coal, assuming a 95 percent recovery factor of mineable coal

BLM Lease Sale Notice Federal Register 3-30-07 Vol 72. No. 61 Says "total recoverable reserves are estimated to be 108.6 Mt (BLM uses this number as mineable tons for the R2P2 for this reason it is used as "mineable" for this table. 108.6 x 0.95 = 103.2 Mt

³ Includes only recoverable federal coal from MTM 94378. The MDEQ approved Pearson Creek Amendment also added 16.38 Mt of federal coal from MTM 069782 and 3.05 Mt MTM 088405

⁴ This number reflects the amount of recoverable coal from the lease sale MTM 94378 (103.2 Mt) minus the recovery of 18.4 Mt of federal coal from MTM 94378 since 2012

⁵ This number reflects the acres of disturbance approved in the 2012 ASLM Approval of SCM's Federal Mining Plan Modification

⁶ This number reflects the estimated acres within the 627.9 acres to be disturbed to reclaim the MTM 94378 lease area, if the lease is not reapproved

This number reflects the remaining acres of approved disturbance associated with the four tracts, as of December 31, 2015 (627.9 – 124.2)

Approximately 2 years at 0 Mtpy to revise the state and federal permits. Annual production to resume at a rate of approximately 5 Mt starting in 2018

I.2.1 Statutory and Regulatory Background

For existing approved federal mining plans that are proposed to be modified, OSMRE prepares a MPDD for a federal mining plan modification. The ASLM reviews the MPDD and decides whether or not to approve the federal mining plan modification, and if approved, whether any conditions may be needed. Pursuant to 30 CFR Part 746 (GPO 2012), OSMRE prepared and submitted an MPDD to the ASLM recommending approval of SCM's 2012 federal mining plan modification (OSMRE 2012). OSMRE's recommendation regarding the reevaluation of the federal mining plan modification will be based, at a minimum, on

- I. the PAP,
- 2. the Resource Recovery and Protection Plan (R2P2),
- 3. information prepared in compliance with NEPA, including this EA,
- 4. documentation demonstrating compliance with the applicable requirements of federal laws, regulations, and executive orders other than NEPA,
- 5. comments and recommendations or concurrence of other federal agencies and the public,
- 6. findings, recommendations, and contractual commitments and requirements of BLM with respect to lease MTM 94378, the R2P2, and the MLA,

- 7. findings and recommendations of MDEQ with respect to the mine permit revision application and the Montana State SMCRA regulatory program,
- 8. the findings and recommendations of OSMRE with respect to the additional requirements of 30 CFR Chapter VII, Subchapter D (30 CFR Parts 740 to 746),
- OSMRE's obligations under MLA and DOI regulations to ensure that Spring Creek achieves maximum economic recovery of the federal coal reserves in MTM 94378 (30 U.S.C. § 201(a)(3)(C); 30 CFR § 746.13(e); 43 CFR § 3482.1(c)(7)), and
- Spring Creek's obligations under the MLA, DOI regulations, and the terms of MTM 94378 to diligently develop the leased federal coal reserves and maintain continued operation (30 U.S.C. § 207(b)(1); 43 CFR §§ 3480(a)(8),(12) and 3483.1(a)(1)-(2)).

OSMRE's recommendation is also guided by the following existing documents:

- 1. BLM's 2007 leasing decision which conveyed property and contract rights to Spring Creek through the issuance of MTM 94378; and
- 2. MDEQ's mining permit Amendment Application 00183 for SMP C1979012 and Montana Air Quality Permit (MAQP) #1120-12, both of which established substantive operational standards for the development of the coal that is subject to the federal mine plan.

I.3 Purpose and Need

On January 21, 2016, the Court held that NEPA violations occurred associated with the ASLM's 2012 approval of SCM's federal mining plan modification, which approved the mining of the federal coal within MTM 94378 and the federal coal within MTM 069782 and MTM 088405 within the boundaries of SMP C1979012. The Court required OSMRE to correct the NEPA violations by preparing an updated EA that takes a hard look at the direct and indirect environmental effects of the SCC federal mining plan amendment and complies with applicable public notice and participation requirements. The Court allowed the 2012 federal mining plan approval to remain in force for 240 days (until September 17, 2016). The Court also provided that the deadline for vacatur could be extended for good cause, and, on June 27, 2016, the court deferred vacatur until October 3, 2016 to allow time for additional public comment. OSMRE, thus, needs to re-evaluate its 2012 federal mining plan modification recommendation to the ASLM, pursuant to the requirements of NEPA, so that the ASLM can issue a new decision whether to approve, disapprove, or approve the federal mining plan modification with conditions.

The purpose of the EA is to allow OSMRE the opportunity to take a hard look at the direct and indirect environmental effects of the SCM federal mining plan modification request, and comply with the applicable public notice and participation requirements. The mining sequence included in the 2012 federal mining plan modification approval and reevaluated in this EA primarily involved federal coal reserves associated with MTM 94378 but also included the federal coal within MTM 069782 and MTM 088405.

I.4 Regulatory Framework and Necessary Authorizations

The following key laws, as amended, establish the primary authorities, responsibilities, and requirements for developing federal coal resources:

- I. MLA,
- 2. NEPA,
- 3. Mining and Minerals Policy Act of 1970 (MMPA),
- 4. Federal Coal Leasing Act Amendment, 1976 (FCLAA),

- 5. Federal Land Policy Management Act of 1976 (FLPMA),
- 6. SMCRA,
- 7. Multiple-Use Sustained Yield Act of 1960,
- 8. Endangered Species Act of 1973 (ESA),
- 9. Clean Air Act, as amended (CAA),
- 10. Clean Water Act (CWA),
- 11. Safe Drinking Water Act, as amended (SDWA),
- 12. National Historic Preservation Act, as amended (NHPA),
- 13. American Indian Religious Freedom Act of 1978 (AIRFA), and
- 14. Migratory Bird Treaty Act of 1918, as amended (MBTA).

In addition, this EA follows guidance in DOI 516 DM (DOI 2004), which, as outlined in 43 CFR Part 46 (GPO 2011), is the DOI manual guiding the implementation of the NEPA process. An MPDD will be prepared and submitted to the ASLM for the reconsidered federal mining plan modification.

The MLA and FCLAA provide the legal foundation for the leasing and development of federal coal resources. BLM is the federal agency delegated the authority to offer federal coal resources for leasing and to issue leases. The MMPA declares that it is the continuing policy of the federal government to foster and encourage the orderly and economic development of domestic mineral resources. In that context, BLM complies with FLPMA to plan for multiple uses of public lands and determine those lands suitable and available for coal leasing and development. Through preparation of land use plans and/or in response to coal industry proposals to lease federal coal, BLM complies with NEPA to disclose to the public the potential impacts from coal leasing and development, and also complies with the NHPA, CAA, CWA, ESA, and other applicable environmental laws to ensure appropriate protection of other resources. BLM then makes the federal coal that is determined suitable for coal development available for leasing. BLM also is responsible for ensuring that the public receives fair market value for the leasing of federal coal. Once a lease is issued, BLM ensures that the maximum economic recovery of coal is achieved during the mining of those federal leases and ensures that waste of federal coal resources is minimized through review and approval of a mine's R2P2 as required under the MLA. BLM implements its responsibilities for leasing and oversight of coal exploration and development under its regulations at Public Lands, Subtitle B, Chapter II, BLM, DOI, Subchapter C - Minerals Management (43 CFR Parts 3400-3480).

For new mining plans, OSMRE prepares a MPDD in support of its recommendation to the ASLM, delegated by the Secretary of the DOI (Secretary). For existing approved mining plans that are proposed to be modified, OSMRE prepares a MPDD for a mining plan modification. The ASLM reviews the MPDD and decides to approve, disapprove or conditionally approve the mining plan modification. SMCRA provides the legal framework for the federal government to regulate coal mining by balancing the need for continued domestic coal production with protection of the environment and ensuring the mined land is returned to beneficial use when mining is finished. OSMRE was created in 1977 under SMCRA to carry out and oversee those federal responsibilities. OSMRE implements its MLA and SMCRA responsibilities under regulations at CFR Title 30 - Mineral Resources, Chapter VII - Office of Surface Mining Reclamation and Enforcement, Department of the Interior, Subchapters A-T, Parts 700-955. As provided for under SMCRA, OSMRE has worked with coal producing states to develop their own regulatory programs to permit coal mining with OSMRE in an oversight role. MDEQ manages its own coal regulatory program under SMCRA and the Montana Strip and Underground Mine Reclamation

Act. MDEQ has the authority and responsibility to make decisions to approve SMCRA mine permits and regulate coal mining.

1.5 Issues Identification

Following a review of OSMRE's 2012 federal MPDD, the 2006 LBA EA, and 2011 MDEQ Checklist Environmental Assessment (MDEQ 2011a) and written findings on the Pearson Creek Amendment, Application 00183 (MDEQ 2011b), OSMRE determined that further analyses were appropriate, based on newly available information and changes to the environmental consequences of the Proposed Action that have occurred since the 2006, 2011, and 2012 analyses mentioned above. Internal discussions within OSMRE identified a preliminary set of issues to be considered during the NEPA analysis. Substantive issues identified during the public scoping period (February 11 through March 12, 2016) were also considered during the document preparation. The public scoping comment letters are included in **appendix E** and the summarized issues and the number of comments received associated with each issue (in parentheses) include

- I. water quality (3),
- 2. air quality (3),
- 3. wildlife (2),
- 4. level of NEPA/ NEPA process (8),
- 5. noise (1),
- 6. reclamation (2),
- 7. climate change/global warming (3),
- 8. adequacy of permitting (2),
- negative effects (loss of revenue) on economy from any delay or shutdown of mining at SCM (1,883*), and
- 10. pro mining (1,885*).

* An asterisk indicates that the number includes form letters comments

I.6 Crosswalk of Resource Areas

Because OSMRE relied heavily on the 2006 LBA EA for its 2012 FONSI and for its subsequent recommendation of approval for the 2012 federal mining plan modification, this EA tiers to and incorporates by reference the 2006 LBA EA. **Table 1-2** identifies the location of resource discussions included in the 2006 LBA EA and lists their location in this EA, where present. While all of the resources have been considered, not all of the resources have been brought forward to **chapter 3** (Affected Environment) for further analysis in this EA. OSMRE determined that issues related to some resources had been documented in a sufficient manner in the 2006 LBA EA, BLM FONSI and Decision Record (DR) and had not have changed significantly enough to require updating affected environment discussions. These affected environment discussions were not brought forward to **chapter 3**. **Table 1-2** identifies those resources where no new issues were identified and the affected environment discussions were not brought forward. The 2006 LBA EA, the BLM FONSI and the BLM DR are incorporated by reference into this EA and are not reiterated. New issues or affected environment information that could potentially change the environmental consequences discussions originally described in the 2006 LBA EA are included herein.

Table I-2. Crosswalk of Resources Analyzed in the 2006 LBA Expansion EA¹ and in OSMRE's 2016 LBA1 EA

Resource	2006 Expansion LBA EA Affected Environment	2016 LBAI Environmental Consequences	2016 LBA I Affected Environment	2016 LBA1 Issues Revisited	2016 LBA1 Environmental Consequences
General Setting	3.1	4.1.1	Incorporated by reference	No new general setting issues identified	Not carried forward
Topography and Physiography	3.2	4.1.1	Incorporated by reference	No new topography and physiography issues identified	4.2
Geology, Minerals, and Paleontology	3.3 (3.3.1 & 3.3.2)	4.1.2	Incorporated by reference	General refresher	4.3
Air Quality	3.4 (3.4.1 through 3.4.6)	4.1.3	3.1	Update AQ discussions to include new AQ information and add greenhouse gas discussions	4.4
Water Resources	3.5 (3.5.1 & 3.5.2)	4.1.4	3.2 (3.2.1 & 3.2.2)	Update surface and groundwater rights.	4.5
Alluvial Valley Floors	3.6	4.1.5	Incorporated by reference	No new alluvial valley floors issues identified	4.6
Aquatic Resources (Wetlands)	3.7	4.1.6	Incorporated by reference	No new aquatic resources issues identified	4.7
Soils	3.8	4.1.7	Incorporated by reference	No new soils issues identified	4.8
Vegetation	3.9	4.1.8	Incorporated by reference	No new vegetation issues identified	4.9
Wildlife (Including Threatened and Endangered and Special Status Species)	3.10 (3.10.1 through 3.10.7) Appendices C & F	4.1.9	3.3 (3.3.1 & 3.3.2)	Update raptor nest locations from annual reports; Update Greater sage- grouse discussions; Update T&E and special status species discussions	4.10
Ownership and Use of Land	3.11	4.1.10	Incorporated by reference	No new land use issues identified	4.11
Cultural Resources	3.12	4.1.11	3.4	Update related to BLM stipulations	4.12
Visual Resources	3.13	4.1.12	Incorporated by reference	No new visual resources issues identified	40.13
Noise	3.14	4.1.13	Incorporated by reference	No new noise related issues identified	4.14
Transportation	3.15	4.1.14	Incorporated by reference	No new transportation issues identified	4.15
Hazardous and Solid Waste	3.16	4.1.15	Incorporated by reference	No new hazardous and solid waste issues identified	4.16
Socioeconomics	3.17 (3.17.1 through 3.17.6)	4.1.16	3.5 (3.5.1 & 3.5.2)	Update Economics Discussions to Reflect Current Conditions	4.17
Local Short-Term Uses of Man's Environment and the Maintenance and Enhancement of Long-Term Productivity	Not Addressed	Not Addressed	This resource is not Addressed in chapter 3	Add discussion to chapter 4 , as required in 40 CFR §1502.16	4.18

Environmental Assessment for Spring Creek Coal Lease Modification MTM 94378 (BLM 2006)

I.7 Public Involvement

On February 10, 2016, OSMRE posted an announcement of the EA on their Initiatives webpage (OSMRE 2016). The announcement initiated a comment period that extended from February 11 through March 12, 2016. OSMRE also published a notice of intent (NOI) to prepare this EA in both the *Sheridan Press* and *Big Horn County News* on February 11 and 25, 2016 initiating a comment period, ending on March 12, 2016. Public outreach and tribal consultation letters were also sent out to interested parties, stakeholders, and tribes that could be affected by the project.

OSMRE received written and e-mailed comments from 1,889 entities. A form letter in favor of the SCM accounted for 1,875 comments. Public comments were reviewed and new substantive concerns were considered during the issues identification process. Lists of agencies, tribes, and individuals included on mailing lists and the public scoping comment letters received are included in **appendix E**. OSMRE announced the availability of the EA on their *Initiatives* webpage (OSMRE 2016) on June 2, 2016 and published a notice of availability (NOA) for the EA and unsigned FONSI in the *Sheridan Press* and the *Big Horn County News* on June 2, 2016, and June 16, 2016. Public outreach and Tribal consultation letters were also sent out to interested parties, stakeholders and tribes that could be affected by the project. The EA and unsigned FONSI were being provided to the public for review and comment for a 33-day period. At the request of one commenter, OSMRE extended the public comment period on the EA and unsigned FONSI by 14 days, to July 19, 2016. The comments were evaluated and considered before the FONSI was signed and the MPDD was issued.

2.0 Proposed Action and Alternatives

An EA must evaluate the proposal, the need for the proposal, the environmental impacts of the proposed action, and the environmental impacts of the alternatives considered (43 CFR 46.310). The DOI's NEPA implementing regulations define reasonable alternatives as those that are "technically and economically practical or feasible and meet the purpose and need of the proposed action" (43 CFR 46.420)

Therefore, this chapter describes the Proposed Action and the No Action Alternative considered and analyzed in detail in this EA. In addition, it identifies alternatives considered but eliminated from detailed analysis.

For the purposes of clarifying the Proposed Action and No-Action Alternative discussions included in this EA, a distinction needs to be made between the 2012 federal mining plan modification approved by the ASLM and MDEQ's 2011 approval of Amendment Application 00183 for SMP C1979012. The 2012 federal modification updated the federal mining plan to add federal coal lease MTM 94378 (1,117.7 acres), which contained approximately 97.9 Mt of recoverable federal coal. The 2012 federal mining plan modification memo also discussed 19.43 Mt of recoverable coal associated with federal coal leases MTM 069782 and MTM 088405 but this federal coal had already been added to SCC's federal mining plan (OSMRE 2012). The 2011 MDEQ permit amendment (Application 183) approval included mining additional federal (117.3 Mt [97.9 Mt from MTM 94378]), state (48.9 Mt), and private (4.5 Mt) recoverable coal that had not been included in the previous revision to SMP C1979012. It is important to note that, due to a reanalysis of geologic and engineering data by SCC, the estimated amount of recoverable coal included in MTM 94378 and referred to in this EA has been increased from 97.9 Mt to 103.2 Mt.

2.1 Description of Alternatives

Because OSMRE relied on the 2006 LBA EA for its 2012 FONSI and for its subsequent recommendation of approval for the 2012 federal mining plan modification, the Proposed Action and No Action Alternative analyzed in this EA reflect the alternatives considered in the 2006 LBA EA. In addition, this EA also reflects the modified alternative selected by BLM when approving the lease of the federal coal associated with MTM 94378 (BLM 2007) and on MDEQ's 2011 written findings to SCC's 2008 PAP for a permit revision to include MTM 94378 (MDEQ 2011c). Descriptions of the alternatives analyzed by this EA are summarized in **table 2-1** and discussed below.

Although coal will be recovered from MTM 94378 between December 31, 2015 and October 2016 (the anticipated ASLM decision date), this quantity is constantly changing. Because using the December 31, 2015 cutoff date would evaluate the greatest potential for impacts, this EA will evaluate impacts based on the quantity of coal remaining as of December 31, 2015. For the purposes of this analysis, an 18 Mtpy recovery rate proposed by SCC will be used for the Proposed Action analysis (SCC 2016a). SCC based the 18 Mtpy recovery rate on anticipated demand. While the annual rate of 18 Mtpy is a reasonable analytical estimate given current coal demand, SCC has the option of producing coal up to its annual limit under their current Montana Air Quality Permit (MAQP) #1120-12, which allows a maximum coal production of 30 Mtpy (MDEQ/PCD 2014).

Table 2-1.	Summary Comparison of Coal Production, Surface Disturbance, Mine
	Life, and Employees for the No Action Alternative and Proposed Action
	Specific to MTM 94378, as of December 31, 2015

Item	2012 Mine Values	December 31, 2015 Projections Under No Action Alternative	December 31, 2015 Projections Under Proposed Action
Remaining MTM 94378 Recoverable Federal Coal	97.9 Mt [⊥]	0.0 Mt	84.8 Mt
Total Area to Be Disturbed	6,022.0 acres	5,553.8 acres	6,022.0 acres
Estimated Average Annual Production	l9 Mt	5 Mt ²	18 Mt
Remaining Years from Recovering Federal Mine Plan Coal	9.0 yrs. ³	1.4 yrs. ³	5.1 yrs. <u>³</u>
Average Number of Employees	259	80	282

This amount reflects the tonnage of recoverable coal indicated in the 2012 federal mining plan approval

² Under the No Action Alternative, annual production would be 0 Mt for approximately 2 years while SCC revised the state and federal permits. Annual production would resume at a rate of approximately 5 Mt starting in 2018

³ Mining of federal coal would be done in sequence with mining other state and private coal leases, which extends the estimated LOM beyond the years indicated

Under the No Action Alternative, annual production would be 0 Mt for approximately 2 years while SCC revised the state and federal permits to accommodate for the loss of the federal coal associated with MTM 94378. Annual production would resume at a rate of approximately 5 Mt starting in 2018. The SCM's current MAQP #1120-12 allows a maximum coal production of 30 Mtpy (MDEQ/PCD 2014).

2.1.1 Proposed Action

The Proposed Action reflects the potential impacts of any new decision by OSMRE and the ASLM to re-approve 2012 federal mining plan modification approval that allowed the mining of the federal coal associated with MTM 94378. The 2012 approved federal mining plan modification included adding approximately 97.9 Mt of recoverable federal coal associated with MTM 94378, disturbing an additional 799.4 acres of surface land within the permit area, and conducting mining operations from 2012 through 2025. The 2006 LBA EA projected the additional disturbance from MTM 94378 to be 799.4 acres. The actual permitted additional disturbance from MTM 94378 is 627.9 acres, leaving 503.7 acres to be disturbed. Approximately 18.4 Mt of federal coal had been recovered from MTM 94378 as of December 31, 2015, which means that approximately 84.8 Mt of federal coal would be recovered from MTM 94378 under the Proposed Action. An additional 6.8 Mt of federal coal remained in federal leases MTM 069782 and MTM 088405, as of December 31, 2015. A majority of the federal coal included in the Proposed Action would be shipped to coal-fired power plants in the U.S. (SCC 2016a). In 2014, approximately 73 percent of coal mined at the SCM was shipped to U.S. markets.

While the impacts analyses included in **chapter 4** span the timeframe from 2012 (after the approval of the federal mining plan modification, through 2025, inclusive of the mining operations and disturbance that have already occurred over the last 4 years) the Proposed Action spans the timeframe from December 31, 2015 through 2025. Mining of federal coal would be done in sequence with mining other state and private coal leases. This sequential mining would extend the estimated life of mine (LOM) to 2025, beyond the 5.1 years estimated in **table 2-1**, which was determined by dividing the tons of federal coal reserves remaining in MTM 94378 by an estimated 18 Mtpy recovery rate. New mine facilities, associated surface disturbances, and subsidence repairs would not be required in connection with the Proposed Action.

2.1.2 No Action Alternative

Under the No Action Alternative, ASLM would not approve the 2012 federal mining plan modification described above under the Proposed Action. The 2012 approval would be vacated and the federal coal remaining within the MTM 94378 federal lease tracts as of October 3, 2016 (254 days from the January 21, 2016 order of the U.S. District Court for the District of Montana) would not be recovered. The No Action Alternative spans the timeframe from December 31, 2015 through 2020 and assumes there would be no further coal recovery from the MTM 94378 tracts beginning in October 2016. If the 2012 mining plan is not reapproved but is instead vacated as contemplated under the No Action Alternative, SCC would be unable in the near-term to complete its required reclamation commitments within the boundaries of the MTM 94378 tracts. According to 30 CFR §746.11, "[n]o person shall conduct surface coal mining and *reclamation operations* on lands containing Federal coal until the Secretary has approved the mining plan" (emphasis added) (GPO 2012). In addition, vacating the 2012 federal mining plan would require revisions to the MDEQ-approved SMP C1979012 and the BLM-approved R2P2 to modify the reclamation plan, maximum economic recovery conditions, and coal recovery plans for areas within boundaries of the SMP C1979012, but outside the MTM 94378 tracts.

As stated above, approximately 18.4 Mt of federal coal were recovered from MTM 94378 from 2012 through December 31, 2015, and approximately 84.8 Mt of recoverable federal coal remains in MTM 94378. Under the No Action Alternative, mining would cease within the boundaries of MTM 94378 and would also cease on other federal and non-federal leases within the SMP boundary for approximately 2 years while SCC reconfigured its mining operations and applied for, and obtained, MDEQ approval for a revised SMP. Assuming that mining at the SCM was still economical without lease MTM 94378 and assuming that MDEQ approved any required revisions to SMP C1979012, coal at SCM would be produced at an estimated production rate of approximately 5 Mtpy at the SCM after 2018. No additional federal coal would be limited to recovering the remaining federal coal reserves associated with MTM 069782 and MTM 088405 federal leases and coal within state and private leases. A majority of the federal coal included in the No Action Alternative would continue to be shipped to coal-fired power plants in the U.S.

2.1.3 Alternatives Considered but Eliminated from Detailed Analysis

OSMRE considered alternative scenarios to the approval or denial of the federal mining plan modification. However, because OSMRE's decision would be limited to approving, approving with conditions, or denying the mining plan modification, OSMRE concluded that there are no other reasonable action alternatives to the Proposed Action that would meet the agency's purpose and need. The following alternatives were considered but eliminated from detailed analysis. The discussions include reasons the alternatives were eliminated from detailed analysis.

2.1.3.1 Underground Mining Alternative

An alternative to require SCC to use underground mining methods to extract the coal was identified in public comments received during the outreach period, considered by OSMRE, and eliminated from detailed study because MDEQ has approved a surface mining permit for this project using surface mining techniques, and underground mining is inconsistent with the approved permit. The purpose and need for this EA is predicated upon review of a surface mining plan included as part of the MDEQ-approved surface mining permit. An Underground Mining Alternative would, thus, be inconsistent with the Purpose and Need for this action.

Also, lease MTM 94378 is a surface reserve lease only. The lease was sold by the federal government and purchased and held by the SCC with the clear understanding by all parties concerned that the lease would be mined by surface mining methods only (BLM 2007).

This alternative is also economically infeasible at current permitted production rates, and the economics of initiating an underground longwall mining operation in the SCM are not cost effective. The facilities and equipment needed for underground mining are different from surface mining. Because the infrastructure for underground mining is not in place at the SCM, new infrastructure for underground mining would need to be constructed. The capital expenditure to develop an underground mine would be prohibitive. In addition, all new surface facilities would need to be constructed, including, but not limited to, conveyors, coal stock piles, a wash plant, and maintenance and support facilities. In addition, all new underground mining equipment would need to be purchased such as, but not limited to, a long wall mining system, conveyor systems/drives/power stations, vehicles for transporting employees and supplies, several continuous miners, shuttle cars, large and small ventilation fans, and roof bolters.

In addition, approval by MDEQ of an application for a permit revision would be required to authorize underground mining. The process for SCC to design and engineer a new underground mine and for MDEQ to process a new permit application would take a number of years. Underground mining methods are inconsistent with the approved R2P2 and would result in much lower recovery rates; approximately 75 percent (Kentucky Geological Survey 2012) compared to 95 percent (SCC 2016a). These factors also result in this potential alternative being economically infeasible.

This alternative was not brought forward for detailed analysis because underground mining does not respond to the purpose and need for this action and the economic burden to shift to underground mining would be prohibitive.

2.1.3.2 Low or No Pollutant Emitting Equipment

Public comments suggested considering an alternative that required reduced air emissions at the mine by changing or modifying mining related equipment to equipment which would produce lower air emissions. The SCM is a relatively small contributor of the emissions related to engine combustion (primarily carbon dioxide $[CO_2]$ and oxides of nitrogen $[NO_X]$) in the region.

The cost to make the switch to equipment powered by a different fuel (such as natural gas or solar powered equipment) for 1,117.7 acres of federal coal would be cost prohibitive for the minimal benefit to the regional air quality. In addition, the use of natural gas powered engines in mining equipment is relatively new and some types of equipment would not be available for replacement with natural gas powered engines. The use of solar power to run large equipment has not been tested and is not considered technologically feasible at this time. Similarly, retrofitting existing equipment with additional emissions control devices would be expensive with limited effect on regional air emissions.

OSMRE has not brought forward this alternative for full analysis because requiring natural gas and solar powered engine technology and retrofitting existing equipment is not economically or technically feasible for all equipment at the SCM; and would likely have substantially similar effects to an alternative that is analyzed.

2.1.3.3. Air Quality Mitigation Alternatives

Some public comments suggested that OSMRE consider alternatives that mitigate air quality impacts, specifically by imposing more stringent emission limits at power plants fueled by the SCM

and by requiring oil and gas operators in the region to reduce their emissions. These proposals are not alternatives to the proposed action being considered. The effects of coal combustion are analyzed in the Proposed Action as well as in the No Action Alternative because they are considered to be indirect effects. CEQ regulations at 40 CFR 1508 (b) define "indirect effects" as those which are caused by the proposed action and are later in time or farther removed in distance, but are still reasonably foreseeable. These indirect effects would occur as a result of burning the coal that is mined. The analysis concluded impacts to air resources under the Proposed Action would be minor and there would not be significant impacts to air resources under the Proposed Action and no mitigation was recommended. Any mitigation measure proposed by OSMRE imposing more stringent emission limits at generating stations and upon oil and gas operators is beyond OSMRE's authority and its implementation would be highly remote and speculative.

2.2 Existing Operations (Conditions Common to the Proposed Action and the No Action Alternative)

2.2.1 Mining Plan and Mining Operations

The SCM is currently permitted to mine coal under the ASLM-approved federal mining plan (OSMRE 2012), the MDEQ-approved SMP C1979012 (MDEQ 2014a), and the BLM-approved R2P2 (BLM 2011). SCC continues to use conventional surface-coal mining techniques described in Section 2.1.1 of the 2006 LBA EA. SCC is permitted to mine a maximum of 30 Mtpy under MDEQ MAQP #1120-12 (MDEQ/PCD 2014). SCC mined approximately 17.0 Mt of coal in 2015 (SCC 2016a). In 2015, the majority of coal mined at the SCM was shipped to coal-fired power plants in seven states, including Washington, Montana, Wyoming, Arizona, Minnesota, and Illinois. As stated in **section 1.2**, the SCM currently operates under three federal coal leases, four state coal leases, and one fee coal lease. Federal, state, and fee coal lease areas are depicted on **map 1-2**.

Through December 31, 2015, approximately 305.3 Mt of federal coal reserves have been recovered at the SCM, with a majority (89 percent) of that coal associated with federal coal lease MTM 069782 (SCC 2016a). From 2013 through 2015, SCC recovered approximately 52.0 Mt of coal from all permitted operations, at an average rate of 17.3 Mtpy (SCC 2016a). Approximately 93 percent of the remaining federal coal within SMP C1979012 is within MTM 94378 (SCC 2016a).

2.2.2 Current Bonding and Bond Release Status

SMCRA provides that, as a prerequisite for obtaining or modifying a coal mining permit, permittees must post a reclamation bond to ensure that the regulatory authority will have sufficient funds to reclaim the site if the permittee fails to complete obligations set forth in the approved reclamation plan (OSMRE 2015). As part of SMP C1979012 permit amendment (Application 00183), MDEQ determined that SCM's bond should increase from \$109.6 million to \$114.96 million (MDEQ 2011c). Spring Creek Coal Company submitted a bond rider for an addition \$5.3 million to ensure that reclamation for the amendment area will be completed in accordance with the permit, MDEQ rules, and SMCRA and the bond rider was subsequently approved by MDEQ on June 23, 2011 (MDEQ 2011b). The current bond amount is \$119.9 million and was approved by MDEQ on August 4, 2015.

There are four phases of bond release that Montana mine operators may request for the release of a performance bond or deposit regarding areas disturbed by coal removal. As outlined in

Administrative Rule of Montana (ARM) 17.24.1116 (Bonding: Criteria and Schedule for Release of Bond [Montana Secretary of State 2015]), the four bond release phases for lands disturbed by coal mining are

- 1. Phase I when the permittee completes the backfilling, regrading, and drainage control of a bonded area,
- Phase II when the permittee has completed soil replacement and spoil and soil tillage, and vegetation is established in accordance with the approved reclamation plan,
- 3. Phase III when the revegetation criteria applicable to and consistent with the approved post-mining land use is met, and
- 4. Phase IV the remaining portion of the bond may be released after the permittee has successfully completed all surface coal mining and reclamation activities and all disturbed lands within any designated drainage basin have been reclaimed in accordance with the Phase I, II, and III requirements.

The acres of reclamation at the SCM from 2012 through December 2015, by bond release phase, are indicated in **table 2-2**.

Table 2-2.	Total	Mine	Disturbance/Reclamation/Bond	Release	Acres ¹ ,	2012
	throug	<mark>gh Dece</mark>	ember 31, 2015			

Year	Total Disturbance	Facility Disturbance	Active Mining Area	Available for Seeding	Soiled & Seeded	Phase I	Phase II	Phase III	Phase IV
2012	4,058.5	975.3	1,983.3	۱,099.9	1,066.3	982.0	622.2	0.0	0.0
Ratio of Total		24%	49%	27%	26%	24%	15%	0%	0%
2013	4,229.0	988.7	2,095.8	1,144.5	1,097.9	979.7	619.7	0.0	0.0
Ratio of Total		23%	50%	27%	26%	23%	15%	0%	0%
2014	4,371.1	996.8	2,171.5	1,202.8	1,173.5	982.0	622.2	0.0	0.0
Ratio of Total		23%	50%	28%	27%	22%	14%	0%	0%
2015	4,626.8	1,074.3	2,296.6	1,255.9	1,213.3.3	1,042	780.2	407	0.0
Ratio of Total		23%	50%	27%	26%	23%	17%	9%	0%

 Source:
 2012 through 2015 Annual Mining Reports for the SCM for SMP C1979012. Total disturbance includes the Facility

 Disturbance, Active Mining Area, and the area Available for Seeding

2.2.3 Existing Stipulations and Mitigation Measures

Mitigation measures stipulated for MTM 94378 federal coal lease, in the context of resourcespecific impacts, are summarized in **appendix B** and further discussed in **chapter 4**. The mitigation measures and stipulations presented in the DR for the 2006 LBA EA remain in effect and would be carried forward if the federal mining plan modification is approved by the ASLM.

3.0 Affected Environment

This chapter discusses the existing conditions of the physical, biological, cultural, and human resources that reasonably could be affected by implementation of the alternatives described in **chapter 2** as they relate to the approval of the federal mining plan modification for the SCM. For the purpose of this analysis, the project area is considered the SCM Permit Area and a surrounding study area. Study areas vary by resource and are described below. Elements of the environment specified by statute, regulation, executive order, or the Standards for Public Land Health are described and analyzed in this section except where the 2006 LBA EA previously concluded they were not present and no information has been identified to change that conclusion.

Baseline information presented in the 2006 LBA EA that has not substantively changed is incorporated by reference. Updated information pertaining to the baseline data is presented in this chapter when applicable. Unless otherwise noted below, the baseline conditions described in the 2006 LBA EA as related to the MTM 94378 have not substantively changed, no new data are available, or the condition has only been minimally affected as a result of current mining operations and further presentation of information would not affect the decision-making process. **Table I-2** in **chapter I** is a crosswalk table that indicates resources presented in the 2006 LBA EA and those carried forward for discussion in this EA.

3.1 Air Quality

Air Quality regulations applicable to surface coal mining may include the National Ambient Air Quality Standards (NAAQS), Montana Ambient Air Quality Standards (MAAQS), and Prevention of Significant Deterioration (PSD). These regulatory programs are described in section 3.4.1 of the 2006 LBA EA. Additional air quality regulations applicable to surface coal mining include the New Source Performance Standards (NSPS), Hazardous Air Pollutants (HAPs), Mercury and Air Toxics Standards (MATS), and the Federal Operating Permit Program (Title V).

Air quality information specific to the SCM is included in SCC's MAQP #1120-12 (MDEQ/Permitting and Compliance Division (PCD) 2014). Section 3.4 of the 2006 LBA EA includes detailed discussions of air quality issues related the leasing and mining of coal related to MTM 94378. The analysis presented herein serves to summarize attainment/non-attainment areas discussions; update discussions with recent air quality monitoring findings; revise air quality modeling results; and update discussions on carbon monoxide (CO), sulfur dioxide (SO₂), nitrogen dioxide (NO₂), ozone (O₃), fine particulate matter (PM_{2.5}), lead (Pb), hydrogen sulfide (H₂S), visibility, and HAPs (specifically mercury [Hg]). Because the completion of the 2006 LBA EA, the MAQP #1120-12 has been revised to increase the maximum permitted production level from 24 Mt to 30 Mt per year, which required new air quality modeling. The results of this modeling are presented in **section 4.4**.

There is substantial scientific evidence that increased atmospheric concentrations of greenhouse gases (GHG) and land use changes are contributing to increases in average global temperatures. GHG are not currently regulated pollutants (not subject to NAAQS or MAAQS regulations) but EPA has established CO_2 emission guidelines for existing fossil fuel-fired electric generating units (EGUs), which is commonly referred to as the Clean Power Plan¹ (CPP), and Montana has

¹ On February 9, 2016, the Supreme Court stayed implementation of the Clean Power Plan pending judicial review. The Court's decision was not on the merits of the rule. EPA firmly believes the Clean Power Plan will be upheld when the merits are considered because the rule rests on strong scientific and legal foundations (EPA 2015a).

formulated a climate action plan that evaluated GHG reduction opportunities in various sectors of Montana's economy (EPA 2015a and Climate Change Advisory Committee [CCAC] 2007, respectively). GHG discussions are included in **section 3.1.4.4** and in **section 4.4**.

3.1.1 National and Montana Ambient Air Quality Standards

As summarized by EPA, the CAA requires the U.S. Environmental Protection Agency (EPA) to establish NAAQS to protect public health and welfare (EPA 2015b). These standards define the maximum level of air pollution allowed in the ambient air. The CAA established NAAQS for six pollutants, known as "criteria" pollutants, which "cause or contribute to air pollution which may reasonably be anticipated to endanger public health or welfare and the presence of which in the ambient air results from numerous or diverse mobile or stationary sources" (U.S. Senate 2015). The six, present-day criteria pollutants are Pb, NO₂, SO₂, CO, O₃, and particulate matter (PM₁₀ and PM_{2.5}), where PM₁₀ is coarse particulate with mean aerodynamic diameters less than 10 microns and PM_{2.5} is fine particulate matter with aerodynamic diameter of less than 2.5 microns.

The CAA allows states to promulgate additional ambient air standards that are at least as stringent, or more stringent, than the NAAQS (U.S. Senate 2015). The NAAQS and MAAQS (established by the MDEQ/Air Resources Management Bureau (ARMB) for the six criteria pollutants are listed in **table 3-1**. MAAQS values also include H_2S and visibility.

3.1.2 Attainment/Non-Attainment Area Designations

Pursuant to the CAA, EPA developed a method for classifying existing air quality in distinct geographic regions, known as air basins, air quality control regions, and/or metropolitan statistical areas. For each federal criteria pollutant, each air basin (or portion of a basin or statistical area) is classified as in "attainment" if the area has complied with the adopted NAAQS for that pollutant, as "non-attainment" if the levels of ambient air pollution exceed the NAAQS for that pollutant, or as "unclassifiable" if the area cannot be classified on the basis of available information as meeting or not meeting the national primary or secondary ambient air quality standard for the pollutant.

Through the State Implementation Plan (SIP) process, which is approved by EPA, states use the EPA method to designate areas within their borders as being in "attainment", "non-attainment", or "unclassifiable" with the NAAQS. Because the tracts are near the border of Montana and Wyoming, the attainment status of nearby areas in both states is considered. The SCM LBM tract is in an area that is designated an attainment area for all pollutants (EPA 2015b). However, the town of Sheridan, Wyoming, located about 32 miles south of the project area, is a non-attainment area for PM₁₀. The town of Lame Deer, Montana, located about 35 miles north, is also a non-attainment areas for SO₂, are located about 90 miles northwest of the project area. As indicated on **map 3-1**, the prevailing wind in the vicinity of the SCM is from the north/northwest, so these non-attainment areas are not downwind of the SCM.

Emissions	Averaging Period	Montana Standard (MAAQS)	Federal Standard (NAAQS)		
Carbon Monoxide (CO)	l-hour	23 ppm ^a	35 ppmª		
	8-hour	9 ppm ^a	9 ppmª		
Sulfur Dioxide (SO ₂)	I-Hour	0.50 ppm ^c	0.075 ppm ^e		
	3-hour		0.50 ppm ^a		
	24-hour	0.10 ppm ^a			
	annual	0.02 ppm ^b			
Oxides of Nitrogen (NO _x)	I-Hour	0.30 ppm ^a	0.100 ppm ^h		
	annual	0.05 ppm ^b	0.053 ppm ^g		
Ozone (O ₃)	I-hour	0.10 ppm ^a			
	8-hour		0.070 ppm ^f		
PM ₁₀	24-hour	I 50 μg/m ^{3 d}	150 μg/m ^{3 d}		
	annual	50 μg/m ^{3 d}			
PM _{2.5}	24-hour annual		35 μg/m ^{3 j} 12 μg/m ^{3 i}		
Lead (Pb)	90-Day	I.5 μg/m ^{3 b}	0.15 μg/m ^{3 b}		
Hydrogen Sulfide (H ₂ S)	I-Hour	0.05 ppm ^a			
Visibility	annual	3 x 10 ⁻⁵ per meter ^b			

 Table 3-1.
 Federal and Montana Ambient Air Quality Standards

^a Not to exceeded more than once per calendar year

 $^{\scriptscriptstyle b}~$ Not to be exceeded

 $^{\rm c}$ Violation when exceeded more than 18 times in any 12 consecutive months

^d Not to exceed more than once per calendar year on averaged over 3 years

^e 99th percentile of I-hour daily maximum concentrations, averaged over 3 years

^f Annual 4th-highest daily max. 8-hour concentration, averaged over 3 years

^g Annual mean

^h 98th percentile of I-hour daily maximum concentration, averaged over 3 years

Annual mean, averaged over 3 years

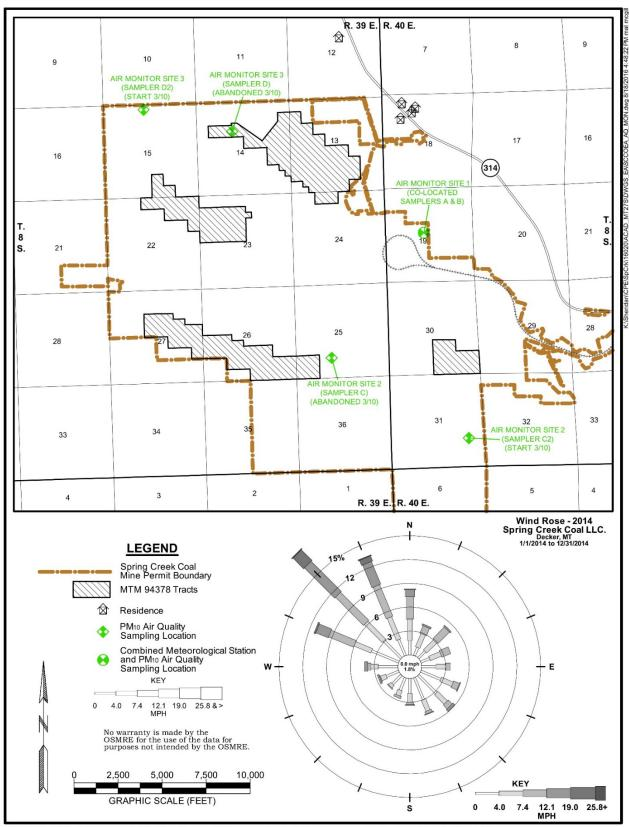
^j 98th percentile, averaged over 3 years

-- Values not included in NAAQS or MAAQS and were not calculated.

Source: EPA (2015c) and MDEQ (2015)

3.1.3 Background

Information regarding background air quality for the SCM was included in section 3.4.1 of the 2006 LBA EA and in SCC's MAQP #1120-12 (MDEQ/PCD 2014). An inventory of all point sources, controls, and emissions for the MAQP #1120-12 air quality permit showed a maximum potential to emit (PTE) of 21.0 tons per year (tpy). This PTE value is below the PSD 250 tpy major source threshold limit specified in ARM 17.8.801 and below the 100 tpy major source threshold for Title V permitting specified in ARM 17.8.1201. SCM is also not subject to Title V regarding HAPs because its PTE is less than 25 tpy for HAPs and less than 10 tpy for any single HAP. According to MAQP #1120-12, a PSD increment consumption analysis is not necessary and SCC is not required to obtain a Title V Operating Permit (MDEQ/PCD 2014).



Map 3-1. Wind Rose and Air Quality and Meteorological Stations at the Spring Creek Coal Mine.

Regulated air pollutants associated with coal extraction and processing activities and coal combustion include

- 1. particulates generated from mining activities such as blasting, excavating, loading and hauling of overburden and coal, and wind erosion of disturbed and unreclaimed mining areas,
- 2. NO₂ produced from overburden and coal blasting,
- 3. CO, NO_x , particulates (PM_{10} and $PM_{2.5}$), SO_2 , and volatile organic compounds (VOCs) from gasoline and diesel vehicle tailpipe emissions,
- 4. NO_2 and PM_{10} emissions from railroad locomotives used to haul coal, and
- 5. SO_2 , NO_x , VOCs, CO, PM_{10} , ammonia (NH_3), HAPS (Hg, etc.) produced from power plants and regulated under the CPP (the closest coal-fired power plants are the Colstrip plant, located about 55 miles north-northeast of the tract and the Hardin plant, located about 56 miles northwest of the tract. Coal mined at the SCM has not historically been shipped to either of these power plants.

3.1.4 Existing Spring Creek Mine Air Quality Summary

Baseline air quality data for the surface facilities area for the SCM are found in the sections 3.4.2, 3.4.3, and 3.4.4 of the 2006 LBA EA. The following discussions include updated (2008-2015) air quality monitoring results.

3.1.4.1 Air Quality-Particulate Matter

SCC has monitored particulate matter levels around the mine throughout the life of the operation. The mine expressed particulate matter using TSP concentrations until 1987. This measurement included all particulates generally less than 100 microns in diameter. In 1987, the form of the standard was changed from TSP to PM_{10} to better reflect human health effects. MDEQ removed the requirement for SCC to sample for PM_{10} in September 2009, based on SCC's history of relatively low ambient monitoring readings and MDEQ's confidence in current permit conditions. SCC has voluntarily chosen to continue the PM_{10} sampling program. These data are used internally and not submitted to MDEQ, per MDEQ's request. $PM_{2.5}$ monitoring at the SCM is not required by MDEQ and is not conducted at this time.

Current, voluntary air monitoring consists of four samplers at three sites that monitor concentrations of PM_{10} and a meteorological site (**map 3-1**). Air quality monitoring sites C and D were relocated in 2010 to sites C2 and D2, respectively, to account for the progression of mining operations (**map 3-1**).

Tables 3-2 and **3-3** list the current estimated annual mean and annual high PM_{10} micrograms per cubic meter (μ g/m³) values under standard temperature and pressure (STP) conditions for the SCM. The average annual STP PM_{10} values for the 2008-2015-time period ranged between 14.5 and 39.4 μ g/m³. These concentrations ranged from about 29 to 79 percent of the annual standard of 50 μ g/m³. During the same time period, the annual high STP PM_{10} values ranged between 33 and 120 μ g/m³. Thus, these maximum concentrations have ranged from approximately 22 to 80 percent of MDEQ/ARMB's 24-hour standard of 150 μ g/m³. Because $PM_{2.5}$ monitoring is not required by MDEQ, data were not gathered onsite. Therefore, data from $PM_{2.5}$ monitors located in Sheridan, Wyoming (approximately 20 miles southwest of SCM, **map 1-1**) were used to estimate $PM_{2.5}$ emissions at the mine. $PM_{2.5}$ data were gathered from Highland Park Monitor #560330003 between 2008 and 2012 and from Meadowlark Elementary School Monitor

#560331003 between 2012 and 2015, these data were used to assess $PM_{2.5}$ levels (table 3-4). Exceptional events (if observed) are noted in the data acquired from the EPA database. Exceptional events are defined as occasional instances where a natural and exceptional occurring event impacts monitoring, causing a reading that is in exceedance with the NAAQS (WDEQ/Air Quality Division [AQD] 2016). In the case that this occurs, the Final "Treatment of Data Influenced by Exceptional Events" Rule (40 CFR 50.14) allows the state to request a data flag and justify the flag by submitting documentation showing that NAAQS exceedance would not have occurred in the absence of a natural/exceptional event. Monitoring during the period of 2008-2015 demonstrated that ambient concentrations of $PM_{2.5}$, as determined by the 98th Percentile 24-hour standard and annual average values, were within established short-term (24-hour) and long term (annual) NAAQS values indicated in table 3 1 (no $PM_{2.5}$ MAAQS exists).

Table 3-2. PM₁₀ Concentration Values (Annual Mean STP μ g/m³) for the SCM, 2008 – 2015¹

Site Name ²	2008	2009	2010	2011	2012	2013	2014	2015
A PMI0	17.9	21.7	27.1	22.6	26.2	20.7	26.9	26.6
B PM10	18.3	22.0	26.1	23.3	26.4	19.7	26.9	27.3
C PMI0	25.7	28.7	39.4	**	**	**	**	**
C2 PM10	**	**	31.5	22.1	35.3	28.0	21.7	33.2
D PMI0	16.0	20.1	30.3	**	**	**	**	**
D2 PMI0	**	**	15.6	15.9	15.5	14.5	18.0	16.6

¹ Data collected after 2009 was not submitted to MDEQ, per their request.

² See **map 3-1** for site locations

** Indicates that the site is inactive

Source: SCM Ambient Air Quality Monitoring Network 4th Quarterly Report 2015 (IML 2015)

Table 3-3. PM₁₀ Concentration Values (Annual High [24-Hour] STP μg/m³) for the SCM, 2008-2015

Site Name ¹	2008	2009	2010	2011	2012	2013	2014	2015
A PM10	48	79	84	97	95	33	65.I	75.2
B PM10	54	82	82	96	88	38	68.9	79.5
C PMI0	120	83	114	**	**	**	**	**
C2 PM10	**	**	106	44	119	96	39	94.2
D PMI0	56	116	120	**	**	**	**	**
D2 PM10	**	**	33	47	42	38	100.8	51.5

See map 3-1 for site locations

** Indicates that the site is inactive

Source: SCM Ambient Air Quality Monitoring Network 4th Quarterly Report 2015 (IML 2015)

Table 3-4 presents the available EPA data for these site and shows there were no exceedences of the PM_{25} standard between 2008 and 2015 for either site.

EPA referenced emission factors are available for use in estimating $PM_{2.5}$ values based on PM_{10} values (Pace 2005). Because no specific data were available for western coal mines, these emission factors were developed from sources with similar characteristics, including large open cut aggregate mines and large-scale construction projects with considerations toward unpaved fugitive emissions from heavy haul trucks. Generally accepted estimates consistently presented emission fractions of $PM_{2.5}$ values at a range of 0.1 to 0.15 of PM_{10} values for unpaved roadways and 0.15 to 0.2 for wind erosion from industrial and construction sites (Pace 2005). SCM-specific PM_{10} monitoring data were used to estimate $PM_{2.5}$ ambient concentrations for annual mean and annual high 24-hour STP by application a 0.2 factor ($PM_{2.5}$ to PM_{10}) (**tables 3-5** and **3-6**, respectively).

Site ID	Year	24-hour (µg/m³)	Annual (µg/m³)
	2008	14	5.3
	2009	10	4.9
Highland Park (560330003)	2010	14	5.5
	2011	15	5.5 *
	2012	10	4.3 *
	2012	19	7.1 *
	2013	14	5.0
Meadowlark Elementary #I	2014	14	4.4
(560331003)	2015	33 ²	5.9 ²
. ,		23 ³	5.2 ³

Table 3-4.Measured PM2.5 Concentrations I in Sheridan, Wyoming-Highland Park
(2008-2012) and Meadowlark Elementary (2012-2015)

¹ The 24-hour standard is met when the 98th percentile 24-hour concentration, as determined by Appendix N of 40 CFR 50 is less than or equal to 35 micrograms per cubic meter. The annual standard is met when the arithmetic mean concentration, as determined by Appendix N of 40 CFR 50 is less than or equal to 12 micrograms per cubic meter.

² Exceptional event included

³ Exceptional events excluded

The mean does not satisfy minimum data completeness criteria

Source: U.S. EPA AirData (EPA 2015c)

Table 3-5. Estimated Annual Mean STP PM2.5 Concentrations (µg/m3)

Site Name ¹	2008	2009	2010	2011	2012	2013	2014	2015
А	3.6	4.3	5.4	4.5	5.2	4.I	5.4	5.3
В	3.7	4.4	5.2	4.7	5.3	3.9	5.4	5.5
С	5.1	5.7	7.9	**	**	**	**	**
C2	**	**	6.3	4.4	7.1	5.6	4.3	6.6
D	3.2	4	6.1	**	**	**	**	**
D2	**	**	3.1	3.2	3.1	2.9	3.6	3.3

See map 3-1 for site locations

** Indicates that the site is inactive

Table 3-6. Estimated Annual High 24-Hour STP PM_{2.5} Concentrations (µg/m³)

Site Name ¹	2008	2009	2010	2011	2012	2013	2014	2015
Α	9.6	15.8	16.8	19.4	19	6.6	13	15
В	10.8	16.4	16.4	19.2	17.6	7.6	13.8	15.9
С	24	16.6	22.8	**	**	**	**	**
C2	**	**	21.2	8.8	23.8	19.2	7.8	18.8
D	11.2	23.2	24	**	**	**	**	**
D2	**	**	6.6	9.4	8.4	7.6	20.2	10.3

See map 3-1 for site locations

** Indicates that the monitoring site was inactive

These data indicate that projected $PM_{2.5}$ ambient design concentrations should be below the prescribed NAAQS, which supports the findings of Sheridan $PM_{2.5}$ data evaluation presented in **table 3-5**.

3.1.4.2 Emissions of Oxides of Nitrogen (NO_x) and Ozone (O₃)

Gases that contain nitrogen and oxygen in varying amounts are referred to as nitrogen oxides, or NO_X. One type of NO_X is NO₂, which is a highly reactive, reddish-brown gas that is heavier than air and has a pungent odor that is a product of incomplete combustion of gasoline and diesel fuel. NO₂ is by far the most toxic of several species of NO_X. NO₂ can combine with atmospheric moisture to form nitric acid and nitric oxide. Because several NO_X species can be chemically converted to NO₂ in the atmosphere, NO₂ emissions control is focused on all NO_X species, while the ambient standard is expressed in terms of NO₂. Ozone (O₃) has been included in discussions on emissions of NO_X because NO_X is one of the main ingredients involved in the formation of ground-level O₃. Ground-level O₃ is not emitted directly into the air but is created by chemical reactions between NO_X and VOCs (precursors) in the presence of sunlight.

NO₂ concentrations (98th percentile, 1-hour) are currently being monitored in Rosebud County at one AQS monitoring site near Birney (**table 3-7**). NO₂ concentrations were also monitored through 2013 at three other AQS monitoring sites near the town of Lame Deer (**table 3-7**). These monitoring sites are the closest to the SCM and the distances from the tract range between approximately 28 and approximately 44 miles (**map 3-2**).

AQS Site ID	Sampler ID	2008	2009	2010	2011	2012	2013	2014	2015
300870001	3 Miles North of Birney	**	**	9	7	8	6	8	4
300870760	Morningstar	40	12	15	9	14	12	**	**
300870761	Garfield Peak	6	59	31	39	48	50	**	**
300870762	Badger Peak	22	10	12	48	14	9	**	**

Table 3-7.	Measured NO ₂ Concentrations in Rosebud County, Montana, 20	-800
	2015, 98th Percentile 1-Hour NO ₂ Concentrations (µg/m ³)	

AQS-Air Quality System

** Indicates the monitoring site was inactive

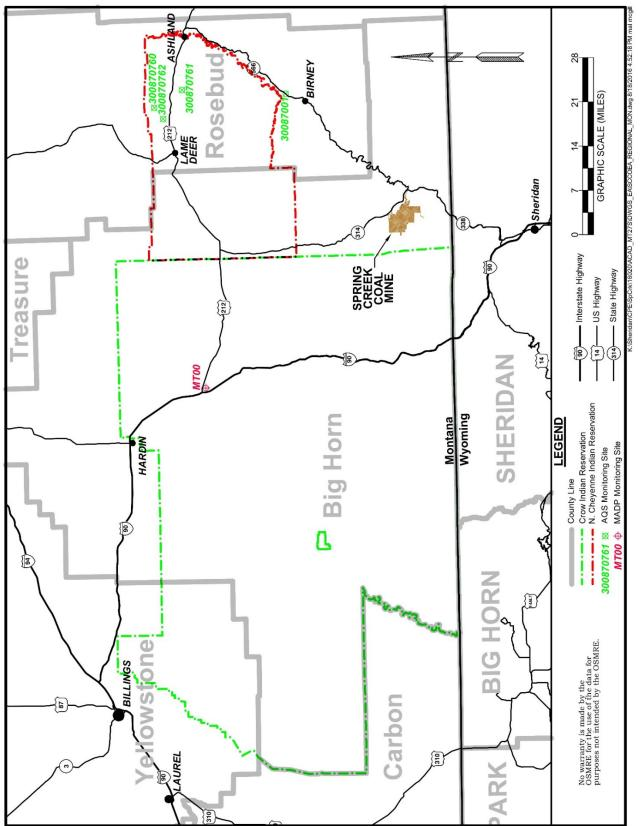
Source: EPA 2015d

Under the CAA, EPA has set protective health-based standards for O_3 in the air we breathe. Prior to May 27, 2008, the NAAQS 8-hour standard for O_3 was 0.080 ppm (157 µg/m³ at STP). On March 27, 2008 (effective May 27, 2008), EPA revised the 8-hour standard to 0.075 ppm (148 µg/m³ at STP) and EPA revised the 8-hour standard for O_3 again on October 26, 2015 (effective on December 28, 2015) to 0.070 ppm (138 µg/m³ at STP). O_3 monitoring is not required at the SCM but levels have been monitored since 2010 at AQS Site 300870001, which is located approximately 28 miles northeast of the tract (**map 3-2**). An exceedance of the O_3 8-hour standard occurs if the 4th-highest daily maximum value is above the level of the standard (0.08 ppm prior to 2008 0.075 ppm from 2008 to October 2015). **Table 3-8** shows that no exceedances of the 8-hour or O_3 standard have occurred at Site 300870001 since monitoring began in 2010.

Table 3-8.	Measured O ₃ Concentrations (4 th -Highest Daily Maximum Value) at	
	AQS Monitoring Site 300870001, 2010 – 2015	

Parameter Measure	2010	2011	2012	2013	2014	2015
8-hour (ppm) ¹	0.059	0.052	0.059	0.056	0.055	0.056
8-hour (μg/m³) at STP	116	102	116	110	116	110
# of Days Maximum Exceeded 0.12 ppm*	0	0	0	0	0	0

ppm – parts per million. The standard is attained when the expected number of days per calendar year with maximum hourly average concentrations above 0.12 parts per million (235 µg/m³) is equal to or less than 1, as determined by Appendix H of 40 CFR 50.



Map 3-2. Regional Air Quality Monitoring Sites.

3.1.4.3 Air Quality Related Values (AQRVs)

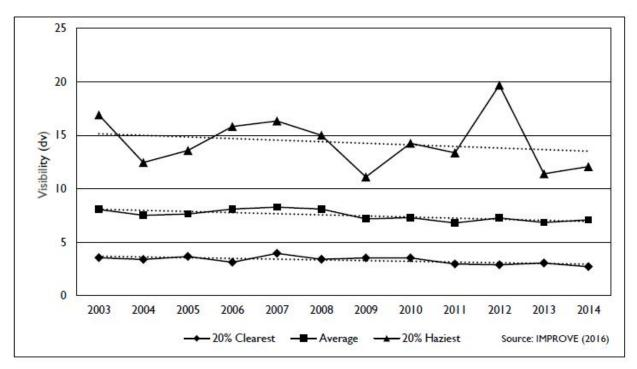
AQRVs as related to the MTM 94378 were discussed in sections 3.4.5 and 3.4.6 of the 2006 LBA EA. Updated information regarding AQRVs is included below. AQRVs are evaluated by the land management agency responsible for a Class I area, according to the agency's level of acceptable change (LAC). These AQRVs include potential air pollutant effects on visibility and the acidification of lakes and streams. The AQRVs, and the associated LAC, are applied to PSD Class I and sensitive Class II areas and are the land management agency's policy and are not legally enforceable as a standard. MDEQ MAAQS do include a standard for visibility. Class I areas are afforded specific AQRV protection under the Clean Air Act. The Class I designation allows very little deterioration of air quality. The AQRVs associated with this action include visibility and acidification of lakes. The nearest Class I area is located approximately 19 miles north of the proposed tracts at the Northern Cheyenne Indian Reservation.

3.1.4.3.1 Visibility

Table 3-1 includes the MAAQS standards for visibility. In accordance with ARM 17.8.818, the state of Montana does not require mines to evaluate visibility impacts on Class I areas (MDEQ/PCD 2014). Because MDEQ has determined that the SCM is not a major stationary source and because the SCM is not required by MDEQ to monitor visibility, a direct comparison to MAAOS standards is not possible. The current visibility discussions have been inferred from the currently permitted mining activities related to the existing coal leases at the SCM. Visibility can be defined as the distance one can see and the ability to perceive color, contrast, and detail. Particulates finer that 2.5 microns in effective diameter (PM2.5) are the main cause of visibility impairment. Visibility impairment is expressed in terms of deciview (dv). The dv index was developed as a linear perceived visual change (Pitchford and Malm 1994), and is the unit of measure used in the EPA's Regional Haze Rule to achieve the National Visibility Goal. A change in visibility of 1.0 dv represents a "just noticeable change" by an average person under most circumstances. Increasing dv values represent proportionately larger perceived visibility impairment. Figure 3-1 shows annual averages for the 20 percent best, worst, and middle visibility days at Northern Cheyenne Indian Reservation monitoring site (the nearest PSD Class I area, see map 3-2) for 2003 through 2014 (Interagency Monitoring of Protected Environments [IMPROVE] 2016). Increasing dv values represent proportionately larger perceived visibility impairment (BLM 2003). As indicated on figure 3-1, the long-term trend in visibility at the Northern Cheyenne Indian Reservation appears to be relatively stable, if not improving slightly.

3.1.4.3.2 Air Quality Related Values Related to Coal Combustion

Emissions that affect air quality also result from combustion of fossil fuels. **Table 3-9** presents the estimated PM_{10} , $PM_{2.5}$, SO2, NO_x , and Hg emissions estimates for coal mined at the SCM that was used for power generation.



- Figure 3-1. Visibility in the Northern Cheyenne Indian Reservation Area Site MT00.
- Table 3-9.Estimated Annual PM10, PM2.5, SO2, NOx, and Hg Contributions from
Coal Combustion¹, 2012-2015

Source	2012	2013	2014	2015
Tons of Coal Recovered	17.2	17.7	17.3	17.0
PM ₁₀ (Tons)	3,845.0	3,956.8	3,867.4	3,800.3
PM _{2.5} (Tons)	1,172.7	1,026.8	1,179.6	1,159.1
SO ₂ Emissions (Tons)	70,906.4	70,081.9	71,318.6	70,081.9
NO _x Emissions (Tons)	27,398.3	27,079.7	27,557.6	27,079.7
Hg Emissions (Tons)	0.28	0.27	0.28	0.27

Source: WWC Engineering (WWC) completed the calculations, which are provided in **appendix G**

3.1.4.3.3 Acidification of Lakes

Table 3-1 includes the MAAQS standards for H₂S. MDEQ has determined that the SCM is not a major stationary source, in accordance with ARM 17.8.818. Therefore, the state of Montana does not require mines to monitor H₂S (MDEQ/PCD 2014). Because the SCM is not required by MDEQ to monitor H₂S, a direct comparison to MAAQS standards is not possible. The current H₂S values for the SCM have been inferred from the currently permitted impacts of mining the existing coal leases at the SCM. The primary concern related to H₂S associated with mining is from acid deposition. Acid deposition causes acidification of lakes and streams, which has direct impacts on aquatic habitats, and contributes to the damage of trees at high elevation and many sensitive forest soils (EPA 2016a). According to the EPA (2002), hydrogen ion (H⁺) concentrations are the primary indicator of precipitation acidity. **Table 3-10** provides the measured hydrogen ion concentrations as determined at the Site MT00, the closest to the SCM for the years 2008 through 2014. The location of MT00 in relationship to the SCM is indicated on **map 3-2**.

	00, 2000-	2014					
Parameter	2008	2009	2010	2011	2012	2013	2014
PН	5.4	5.3	5.4	5.4	5.7	5.6	5.4
Wet (kg/hectare)	0.01	0.01	0.01	0.02	0.01	0.01	0.02

Table 3-10. Measured Hydrogen Ion (H+) Concentrations¹ at Monitoring Site MT00, 2008–2014

Measures as pH and WET (whole effluent toxicity) deposition

As indicated on in **table 3-10**, the 2008-2014 trend in H+ at monitoring site MT00 appears to be relatively stable.

3.1.4.4 Greenhouse Gases (GHG)

According to the EPA and the Montana Climate Change Action Plan, GHG include CO₂, methane (CH₄), nitrous oxide (N₂O) and several fluorinated species of gas (EPA 2016b and CCAC 2007, respectively). CO₂ is emitted from the combustion of fossil fuels, including coal. CH₄ can be emitted during the production and transport of coal and N₂O is emitted during agricultural and industrial activities, as well as during combustion of fossil fuels and solid waste. CO₂ and other GHGs are naturally occurring gases in the atmosphere; their status as a pollutant is not related to their toxicity but instead is due to the added long-term impacts they have on climate because of their increased incremental levels in the earth's atmosphere.

Each GHG has a different lifetime in the atmosphere and a different ability to trap heat in the atmosphere. To allow different gases to be compared and added together, emissions can be converted into carbon dioxide equivalent (CO_2e) emissions. The CO_2e emissions that occurred at the SCM from 2012 through 2015 have been estimated, based on an estimated annual coal production (**table 3-11**). The inventories included emissions from all sources, including all types of carbon fuels used in the mining operations; electricity used on site (i.e., lighting for facilities, roads, and operations and electrically powered equipment and conveyors); and mining processes (i.e., blasting, coal fires caused by spontaneous combustion, and methane released [vented] from exposed coal seams). CO_2e emissions generated by transporting the coal via rail to final destinations at power plants and loading terminals are also estimated, which were calculated using an average of 1,100 rail miles from the SCM to final destinations. The average haul distance was calculated using the weighted average of haul distances for 2015 coal sales from the SCM (SCC 2016a).

Table 3-11. Estimated Equivalent CO_2 (CO_2e) Emissions¹ From Coal Mined at the SCM, 2012-2015

Source	2012	2013	2014	2015
Tons of Coal Recovered	17.2	17.7	17.3	17.0
Fuel	43,799	44,651	45,080	47,241
Electricity Consumed in Mining Process	19,077	19,702	19,077	19,606
Mining Process ²	145,535	150,110	146,614	144,678
Total of Three Mining Sources	208,411	214,463	210,771	211,525
Rail transport	646,692	676,667	652,632	634,896
From Coal Combustion	28,807,592	29,645,022	28,975,078	28,472,620
Total Estimated CO ₂ e Production	29,662,695	30,536,153	29,838,480	29,319,040

¹ CO₂e in metric tons-from WWC (2016), calculations are provided in **appendix F**

² Blasting and methane emission

The amount of CO_2e emitted during the combustion of fossil fuels varies according to the carbon content and heating value of the fuel used (EPA 2008). As indicated in **table 3-11**, approximately 28.5 million metric tons of CO_2e were produced in 2015 from the combustion of the 17.0 million tons of coal mined at the SCM (see **appendix F** for calculations).

Approximately 95 percent of the coal mined in 2014 in the Montana Powder River Basin (PRB) was used to generate electricity by coal-fired power plants in the United States (U.S. Energy Information Administration [USEIA] 2016).

3.2 Water Resources

Section 3.5 of the 2006 LBA EA included detailed discussions of water resources related to MTM 94378. The analysis included herein serves to update discussions with recent groundwater and surface-water quality monitoring findings and update groundwater and surface-water rights discussions.

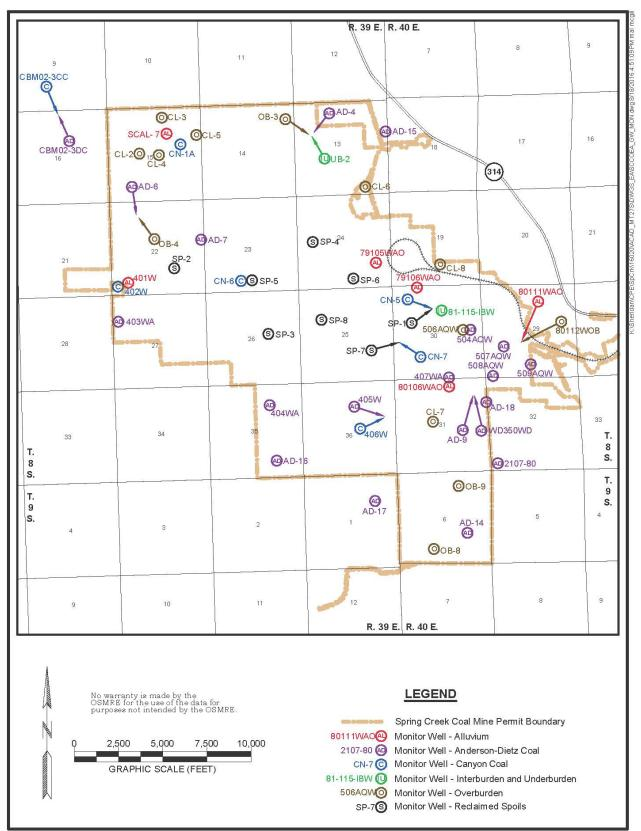
There are four major shallow geologic units related to the MTM 94378 containing groundwater that could be impacted by coal mining. These shallow units are the Quaternary alluvium, clinker (scoria or burn), overburden, and the Anderson/Dietz coal seam.

3.2.1 Groundwater

Current groundwater monitoring well locations are indicated on **map 3-3**. Monitoring wells are identified by well number and completion aquifer, such as alluvium (six wells), overburden/clinker (10 wells), interburden/underburden (two wells), coal (27 wells), and backfill/spoil (eight wells).

According to groundwater quality monitoring results included in the SCM 2015 Annual Hydrology Report submitted to MDEQ, groundwater quality analyzed during the October 1, 2014 through September 30, 2015 reporting period was similar to the previous reporting period (SCC 2015a).

Water quality is highly variable depending on the source aquifer. The dominant ionic constituents within the coal waters are sodium and bicarbonate. The average total dissolved solids (TDS) concentration in the Anderson/Dietz coal aquifer (from 17 wells monitored in 2015) was recorded at approximately 2,093 milligrams per liter (mg/L), indicating a moderate to severe restriction for irrigation purposes (Ayers and Westcot 1976). As the groundwater moves downward through the overburden and into the coalbed aquifers, the water becomes less mineralized, which is due mainly to cation exchange (softening and sulfate reduction) mechanisms. The quality of groundwater from the Anderson/Dietz coal seam is generally suitable for domestic and livestock purposes; however due to the high sodium adsorption ratio (SAR) (average 21.8), only crops with high salt tolerance can be irrigated with water directly from the Anderson/Dietz coal seam (Ayers and Westcot 1976). Based on pre-mining potentiometric maps (Van Voast and Hedges 1975), the flow direction of the pre-mine groundwater system was from recharge zones in highlands east and west of the mine toward the hydrologic discharge boundary formed by the Tongue River. Current groundwater conditions have changed in the SCM area as a result of coalbed natural gas (CBNG) development and ongoing mining operations at the Spring Creek and Decker mines. Because CBNG production requires the reduction of pressure head, pumping produced substantial, widespread water level decline in numerous coal aquifers in the Decker area (MDEQ 2014b). Interpretative drawdown for the hydraulic properties of coal and overburden aquifers, such as conductivity and the capacity to store water, are changed in the process of removing overburden strata and returning it as spoil to mined-out pits. The relatively homogenous spoil backfill has a more uniform hydraulic conductivity in contrast to undisturbed, bedded lithology where vertical conductivity is usually lower than horizontal conductivity.



Map 3-3. Active Groundwater Monitoring Locations at the Spring Creek Mine.

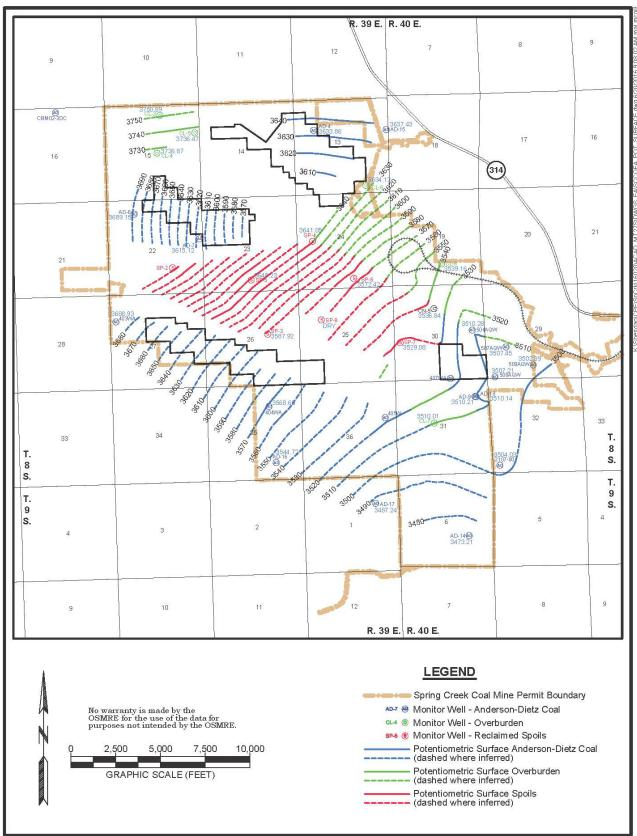
Dewatering and removal of aduifers during mining has caused temporary modifications of flow direction in the vicinity of the mine pits as groundwater moves toward depressed water levels in the pit area (MDEQ 2014b). The interpretative potentiometric groundwater surface in the uppermost aduifers (overburden, clinker, spoils and Anderson/Dietz coal seam), as of 2015, is indicated on **map 3-4**.

3.2.2 Surface Water

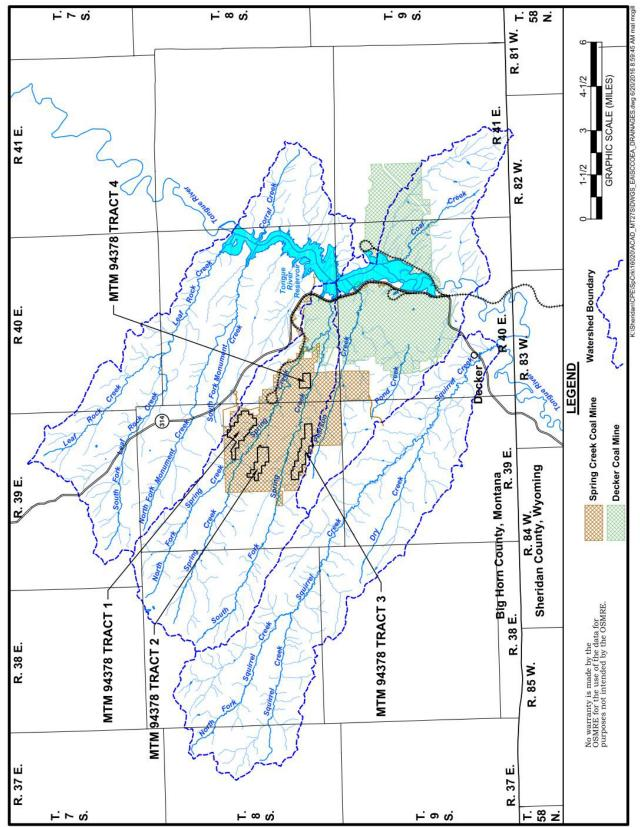
Surface water conditions related to MTM 94378 were thoroughly discussed in section 3.5.2 of the 2006 LBA EA. The tracts are located primarily within the Pearson Creek and Spring Creek watersheds. A very small portion of Tract I is within the Monument Creek watershed. Monument Creek, Pearson Creek, and Spring Creek are ephemeral tributaries of the Tongue River watershed (map 3-5). The main surface water features within and adjacent to the area proposed for mining activities include the Tongue River Reservoir, North Fork Spring Creek, South Fork Spring Creek, Spring Creek, Pearson Creek, and Monument Creek. The stream flows in the Pearson Creek and Spring Creek watershed basins are ephemeral, occurring only in direct response to rainfall or snowmelt runoff events. Snowmelt runoff events can last for several days or more but rarely have large peak flows. Most of the peak annual flow events occur during the late spring and summer as a result of precipitation events. The flows of Spring Creek and its north and south forks are currently detained in flood control reservoirs located upstream from the mining operation to keep the runoff out of the SCM pits. Pearson Creek flow is not currently detained by the mine but downstream flows have been substantially altered by a constructed diversion and impoundment associated with the West Pit of the Decker Mine. These flood controls have been in place for several years, effectively cutting off Spring Creek and Pearson Creek flows upstream of the Tongue River during mining.

Streamflow and surface-water quality associated with the SCM are currently being monitored at 10 monitoring sites (map 3-6). Two surface-water monitoring sites (RS-1 and SF-1) have been removed and two sites (RS-8 and SF-1R) have been added to the MDEQ-approved surface-water monitoring network for the SCM since the publication of the 2006 LBA EA.

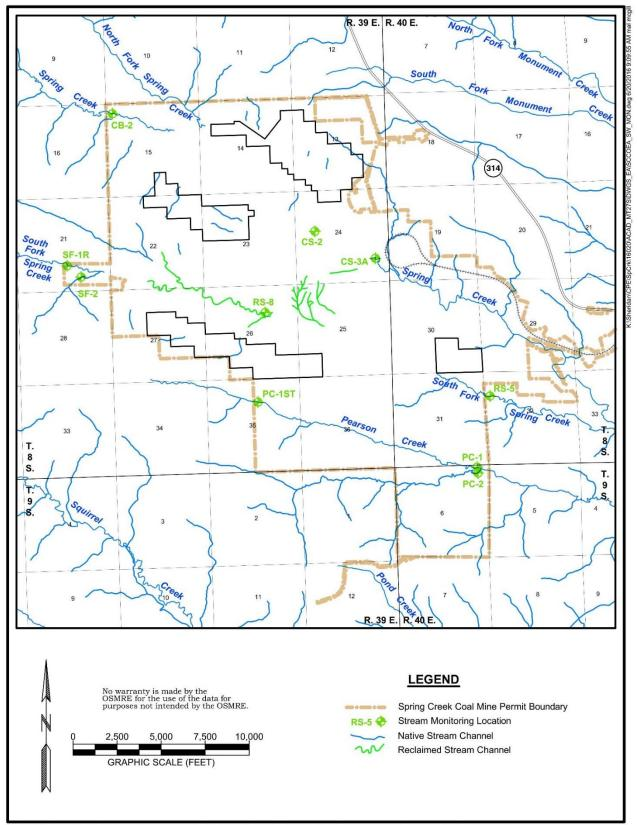
The surface-water quality varies with stream flow rate; the higher the flow rate, the lower the TDS concentration but the higher the suspended solids concentration. Due to the flow fluctuations in Spring Creek, South Fork of Spring Creek, and Pearson Creek, the surface water quality is usually unsuitable for domestic use but suitable for irrigation and livestock use (Ayers and Westcot 1976). In 2015, levels of dissolved aluminum, total iron, and SAR levels at several surface-water monitoring sites were reported at levels above the MDEQ comparison criteria (SCC 2015a). Although elevated above the MDEQ comparison criteria, these monitoring results represent ambient surface water conditions because elevated levels were recorded at sites either upstream of the mine, or at sites located downstream of the mine. These sites do not receive mine-affected runoff.



Map 3-4. Interpretive Potentiometric Groundwater Surface in the Uppermost Aquifers (Overburden, Clinker, SpoilsandAnderson/DietzCoalSeam),asof2015.



Map 3-5. Watersheds and Surface Drainage Associated with the Spring Creek Mine.



Map 3-6. Surface Drainages and Surface Water Monitoring Sites at the Spring Creek Coal Mine.

3.2.3 Water Rights

The Montana Department of Natural Resources and Conservation (DNRC) oversees surface water and groundwater rights in Montana. Prior to energy development in the area, water appropriations (either groundwater or surface water) were typically for livestock use. Currently, mining companies hold the majority of the water rights in the vicinity of the project area. Records of the DNRC were searched for surface water and groundwater rights within a 2-mile radius of each tract to update water-rights information.

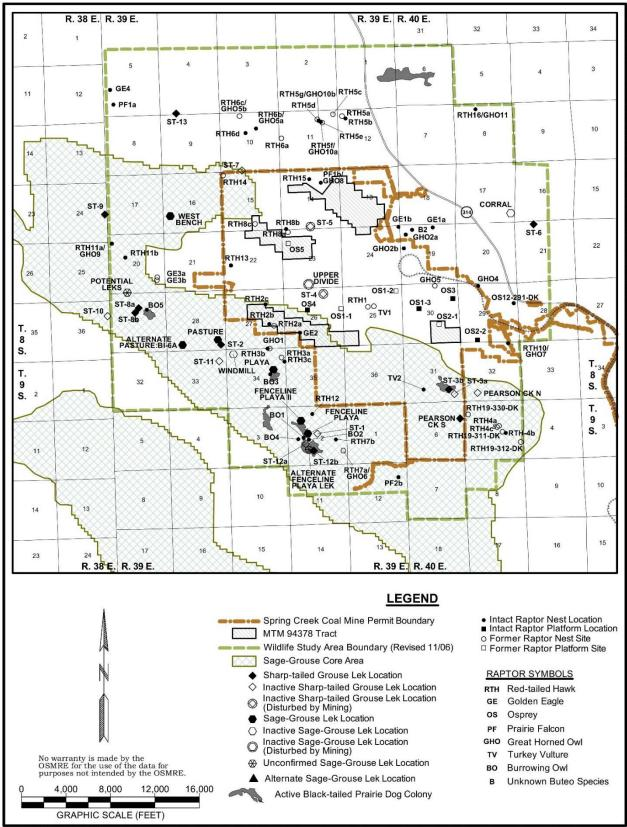
DNRC records indicate that as of February 2016, there were 52 surface water rights within the 2-mile search area, of which 16 were owned by coal mining companies and were related to industrial uses. Of the other 36 non-coal mine-related, permitted surface water rights, 34 were permitted for livestock and two were permitted for wildlife.

DNRC records indicate that, as of February 2016, there were 120 permitted water wells within 2 miles of the tracts, of which, 69 are owned by coal mining companies. The other 51 non-coal mine related, permitted water wells, which include only one well permitted for uses related to CBNG development, are permitted for the following uses:

- I. 21 miscellaneous
- 2. 12 monitoring
- 3. 8 livestock
- 4. 6 domestic
- 5. 2 Research
- 6. I CBNG
- 7. Unused

3.3 Wildlife

The initial wildlife baseline inventory for the SCM was conducted in 1974, with additional baseline inventories conducted periodically since that time to accommodate permit expansion. Annual monitoring was initiated in 1978 and continues at present. The information included in the 2006 LBA EA was derived from the baseline data and the subsequent studies and MDEQ Annual Reports. The occurrence of wildlife related to the mining of the federal coal within the Spring Creek LBA tracts was thoroughly discussed in section 3.10 of the 2006 LBA EA. No substantial changes to wildlife use areas for other mammals, upland game birds (excluding the Greater sage-grouse [GRSG] [*Centrocercus urophasianus*]), other birds, reptiles and amphibians, and aquatic species populations have been noted from the discussion presented in the 2006 LBA EA. There have been changes in discussions related to big game; raptors; threatened, endangered, and candidate (T&E) species; and other species of special interest (SOSI, federal Birds of Conservation Concern, and Montana Species of Greatest Conservation Need). The status of GRSG has also changed since publication of the 2006 LBA EA. Therefore, these species discussions have been updated in this EA.



Map 3-7. Wildlife Use Associated with the Court-Ordered EA Tracts within the Spring Creek Coal Mine Area.

3.3.1 Big Game

Extensive discussions of big game species (primarily pronghorn [Antilocapra americana], mule deer [Odocoileus hemionus], and white-tailed deer [Odocoileus virginianus]) were included in the 2006 LBA EA and in subsequent annual wildlife monitoring reports. The discussion included in this EA is related to an evaluation of Montana Department of Fish, Wildlife and Parks' (MFVP) classification of the tracts relative to their Crucial Areas Planning System (CAPS) for winter range habitat. The classification assigns a relative value of habitats providing big game winter range according to three levels of scoring. A score of 0 indicates the area was not identified as having winter range present. A score of 1 indicates important, or moderate, winter range habitats. A score of 2 indicates high value winter range habitats (MFWP 2016). Approximately 766 acres (69.1 percent) within the tracts are considered high value big game winter range habitat, though much of that area is comprised of upland grasslands, which may not be as important to local big game species as sagebrush-steppe habitats. The remaining area is classified by MFWP as moderate big game winter range; no big game migration corridors have been identified within or near the wildlife study area boundary.

3.3.2 Raptors

The 2015 annual report identified the location of and annual status of raptor nests for 2015 (SCC 2016b). The location and status of raptor nests monitored at the SCM are included on **map 3-7**. Three intact raptor nests (GE2, RTH2b, and RTH2c) are located within the boundaries of MTM 94378 Tract 3; a third nest (PF1b/GHO8) is located just north of Tract 1. Golden eagle nest GE2 has not been used since at least 1994. Red-tailed hawk nest RTH2b was last used in 2004, when two young fledged from the nest. Nest RTH2c, which is located in an active highwall just north of Tract 3, produced three young in 2015. Nest PF1b/GHO8 was last used in 2012, when greathorned owls fledged one young from the site. Prairie falcons last used the site in 2006, but the nest attempt was not successful.

BLM's approval of federal coal lease MTM 94378 included the implementation of a mitigation plan specific to the potential disturbance of an existing prairie falcon eyrie (PF1b/GHO8), north of Tract 1. The mitigation plan included a commitment to construct three artificial nest sites; with one site constructed on a suitable native cliff/bluff and two sites constructed on reclaimed bluff features developed from competent highwall segments. An artificial nest site was constructed on a native bluff/cliff in Section 14, T8S:R38E in fall 2011, beyond the western edge of the annual monitoring area. Although PF1b/GHO8 was not removed through mining, the eyrie was blocked with netting in 2014 to preclude nesting to prevent "take" of nesting raptors due to proximate mine operations. The mitigation plan also included a commitment to expand monitoring of prairie falcons to add an additional 10 off-site prairie falcon territories to assess the impacts of mining on site PF1b. Only two of the additional 10 off-site prairie falcon territories monitored for mitigation purposes were active during the required monitoring period (2011-2013): the PF4 and PF5 territories. Although the mitigation requirement of enhanced monitoring was completed in 2013, SCC has voluntarily continued to monitor these 10 territories to provide additional data related to mining operations occurring near PF1b/GHO8.

SCC has developed a general management plan regarding SOSI that are known to or could occur in the vicinity of the mine. The intent of this SOSI monitoring and management plan is to provide broad, long-term direction for

I. monitoring populations of SOSI within the SCC wildlife study area boundary,

- 2. eliminating, minimizing, or mitigating potential impacts to these species due to mine operations, and
- 3. maintaining, enhancing, and/or reclaiming habitats upon which such species depend.

Raptor SOSI that could potentially occur in the area include the burrowing owl (Athene cunicularia), Short-eared owl (Asio flammeus), ferruginous hawk (Buteo regalis), bald eagle (Haliaeetus leucocephalus), golden eagle (Aquila chrysaetos), northern goshawk (Accipiter gentilis), peregrine falcon (Falco peregrinus) and prairie falcon (Falco mexicanus) (**appendix C**). Of these species, golden eagles and prairie falcons have nested within or immediately adjacent to the tracts (**map 3-7**).

3.3.3 Greater Sage-Grouse (GRSG)

On September 22, 2015, U.S. Fish and Wildlife Service (USFWS) determined that listing the GRSG as an endangered or threatened species under the ESA was not warranted (USFWS 2015). Recent documents regarding GRSG include the Montana Greater Sage-Grouse Amendment (BLM 2015a), the Approved Resource Management Plan (RMP) and Final Environmental Impact Statement (FEIS) for the Miles City Field Office Planning Area (Miles City RMP/FEIS) (BLM 2015b), and the State of Montana, Office of the Governor, Executive Order No. 12-2015 (Office of the Governor 2015). The documents include management procedures to consolidate GRSG protection within the state of Montana in light of the federal government's recent decision not to list the GRSG under the ESA. According to Executive Order No. 12-2015, existing land uses and activities (including those authorized by existing permit but not yet conducted) would be recognized and respected by state agencies, and those uses and activities that exist at the time the Program becomes effective would not be managed under the stipulations of the Montana Sage Grouse Conservation Strategy.

The MFWP, in collaboration with Montana's Greater Sage-grouse Advisory Council (MGRSR Advisory Council 2014) and various other partners, defined GRSG core population and connectivity areas across the state. These areas are considered to play a critical role in GRSG conservation in the region. One area (PRB-2-north area) within Core Area 12 overlaps portions of the tracts 2 and 3 (map 3-7). The remaining areas are considered GRSG general habitat, which can provide additional important habitat but do not have the same conservation value as core areas. No GRSG connectivity areas have been defined in the wildlife study area boundary. Based on the current classification system for GRSG, the SCM annual monitoring area includes six confirmed active lek sites, two confirmed inactive leks, two unconfirmed sites, and one confirmed extirpated (mined through) lek (table 3-12, map 3-7). Long-term results from annual lek monitoring suggest that GRSG populations in the SCM annual monitoring area are cyclic, with periodic peaks and declines (SCC 2016b). This pattern is common throughout their range (Crawford et al. 2004). The population at SCM was highest during the late 1970s and early 1980s. Especially low counts occurred during the mid-1990s and from 2009 through 2015. Despite occasionally elevated GRSG numbers, peak counts were below the long-term average of 4.1 grouse per lek during 30 of the last 32 years (1984-2015) (SCC 2016b). Peak male counts only exceeded 10 birds per lek in four (1977-1980) of the last 40 years of monitoring. These data suggest that the SCM area may only support larger groups of GRSG when regional populations are especially high. However, even the highest peak count recorded in the SCM area was only approximately 27 males per lek (SCC 2016b).

LEK	MALES	FEMALES	TOTAL	CURRENT MANAGEMENT STATUS '				
Windmill	0	0	0	Inactive				
Pasture/ Alternate Pasture	3/0	0	3/0	Active/Active				
Playa	0	0	0	Active				
Corral	0	0	0	Inactive				
Fenceline Playa/ Alternate Fenceline Playa	0	0	0	Active/Unconfirmed lek				
Fenceline Playa II	0	0	0	Active				
West Bench	0	0	0	Active				
Unconfirmed Lek (Sec. 20)	0	0	0	Unconfirmed lek				
Upper Divide				Confirmed Extirpated by fall 1984				

 Table 3-12.
 Peak GRSG Counts at Leks Within the Spring Creek Mine Annual Monitoring Area During Spring 2015

As defined by Montana's Greater Sage-grouse Habitat Conservation Advisory Council (2014): Active = at least two males present in at least 1 year followed by fresh sign within 10 years of that observation; lnactive = no males present for last 10 consecutive years; Confirmed extirpated = lek site physically disturbed; Unconfirmed-Possible lek = grouse activity documented but insufficient data to classify as active.

3.3.4 Threatened, Endangered, and Candidate Species and Other Species of Special Interest

3.3.4.1 Threatened, Endangered, and Candidate Species

The USFWS maintains a list of T&E species, and designated critical habitats on their official website for each county in Montana (USFWS 2016). The USFWS also provides the Information for Planning and Conservation (IPaC) system to evaluate the potential of encountering USFWS trust resources, including T&E species, related to a specific project area. The agency updates those species lists annually, or more frequently if any listing changes occur.

Vertebrate T&E species were discussed in section 3.10.7 of the 2006 LBA EA, which included evaluations of bald eagles, interior least terns (*Sterna antillarum athalassos*), and black-footed ferrets (*Mustela nigripes*). The current USFWS list of T&E species that may occur in Big Horn, County, Montana includes the black-footed ferret (USFWS 2016). The bald eagle was removed from the federal list of T&E species on August 9, 2007 (USFWS 2011) and the interior least tern is not included on the current T&E list for Big Horn County (USFWS 2016). The USFWS has not designated any "critical" habitat for any of these two species in the vicinity of the SCM at this time (USFWS 2016). While the official list of T&E species that may occur in the area specific to MTM 94378 (USFWS 2016) indicated that there are no listed species identified within project area, the one species included on the county list will be reevaluated.

The black-footed ferret is listed as endangered for the SCM area. Targeted surveys for this species have not yet been required or conducted for mine-related activities due to the lack of disturbance in potential habitat (prairie dog colonies). However, neither ferrets nor their sign (e.g., trenching, scat, tracks) have ever been documented in the vicinity of the SCM, or at other regional mines, despite long-term annual monitoring (diurnal and nocturnal) of other wildlife species, including prairie dogs, and periodic targeted ferret surveys conducted in similar habitats elsewhere in the vicinity. Based on the USFWS's (2013) recent update to the black-footed Ferret Recovery Plan, the SCM is not located near an active or potential reintroduction area for this species. The nearest active reintroduction site is within the Northern Cheyenne Indian Reservation, approximately 30 miles north of the SCM (SCC 2015b).

3.3.4.2 Other Species of Special Interest

For the purposes of this discussion, other SOSI include federal birds of conservation concern and Montana species of greatest conservation need. The USFWS has identified birds of conservation concern as species, subspecies, and populations of migratory and non-migratory birds that "...without additional conservation actions, are likely to become candidates for listing under the Endangered Species Act" (USFWS 2008). As defined by the USFWS, bird species considered for inclusion on lists of birds of conservation concern include nongame birds, gamebirds without hunting seasons, candidate and proposed endangered or threatened species, and recently delisted species (USFWS 2008). These species represent the USFWS's highest conservation priorities beyond those species already designated as T&E species. The conservation concerns may be related to population declines, small range or population sizes due to natural or human-caused influences, threats to habitat, or other factors.

The MFWP manages resident wildlife populations and migratory game birds in Montana. While the USFWS provides regulatory oversight for all T&E species, the management of the proposed or candidates species remains with individual states until actual listing occurs. The USFWS also administers the MBTA, Bald and Golden Eagle Protection Act (BGEPA), and other relevant federal laws that protect migratory bird species.

Appendix C lists the vertebrate SOSI, summarizes their habitat requirements, and indicates if they have been observed in or immediately adjacent to the SCC wildlife study area boundary during long-term annual monitoring conducted for SCC.

The SCC wildlife study area boundary is within Bird Conservation Region (BCR) 17 (Badlands and Prairies) of the United States (USFWS 2008). The 2008 (most current list available) list of birds of Conservation Concern for BCR 17 contains 28 species (**appendix C**). Several of the species in BCR17 have been documented at least once within the SCM wildlife study area boundary over time, though nearly half of those observations occurred with varying degrees of infrequency. The most abundant species recorded over time consisted of common raptors and passerine species known to nest in the survey area.

Twenty-three of the 40 Montana SOSI that could potentially occur in the area have been documented within or immediately adjacent to the SCC wildlife study area boundary, from 1994 through 2015. The entire SOSI list is included in **appendix C**.

3.4 Cultural Resources

Information regarding background cultural resources within the current SMP C1979012 permit boundary was included in section 3.12 of the 2006 LBA EA. A summary of the cultural resources management process for cultural resource sites inside SMP C1979012 as of 2015 is included in **appendix D**. According to information provided in SCC's 2015 Annual Mining Report, 116 cultural resources sites have been identified within the SMP C1979012 permit boundary, of which, 11 have been designated as eligible for listing on the National Register of Historic Places (NRHP). Only two of the 11 NRHP eligible sites within the permit boundary are within the Proposed Action tracts.

Native American tribes were consulted during the preparation of the 2006 LBA EA and this EA. In response to the 2006 LBA EA consultation, the Northern Cheyenne Tribe Preservation Office requested additional information and participated in a discussion of the cultural resource issues related to the EA tracts and accompanied mine personnel on tour of several of the sites on February 14, 2006. As a result of the discussions, it was agreed that the Northern Cheyenne

Tribe would conduct a tribal cultural survey for SCC and surveys have been conducted on all tracts. On February 11, 2016, OSMRE requested continued consultation with Native American tribes for the stages of the proposal development and implementation of the final federal action. On May 23, 2016, the Cheyenne and Arapahoe Tribes provided a letter in response to OSMRE's consultation request, confirming no properties would be affected. No other Native American tribes responded to OSMRE's consultation request.

3.5 Socioeconomics

Information regarding socioeconomics was included in section 3.4.1 of the 2006 LBA EA. Discussions related to housing, local government services, and environmental justice have not significantly changed enough to require reevaluation in the EA. Updated discussions on the local economy, population, and employment are included below.

3.5.1 Local Economy

Montana has relied on its natural resources as a primary source of tax revenue. Generally, natural resource taxes are categorized as either severance/license taxes or some form of ad valorem (property) taxes. Total natural resource tax collection for the State of Montana in 2014 was \$342,431,381. Montana coal severance taxes accounted for approximately 16 percent of the total 2014 revenues (Montana Department of Revenue 2015).

Coal production, as reported by the Montana Coal Council (2016), showed Montana's coal production was 42.1 Mt in 2015. This was an increase of approximately 14.7 percent over the 36.7 Mt produced in 2012 and an increase of approximately 0.7 percent over the 41.8 Mt produced in 2006. The 2015 production was less than the record 44.9 Mt produced in 2008. Coal production figures for Montana, and Big Horn, and Rosebud counties are shown on **table 3-13**. Montana's output of coal has remained relatively constant since 1988, with relatively significant annual fluctuations. Montana was the sixth-largest coal producer among the 50 states in 2014 (Montana Coal Council 2016).

In 2015, SCC coal production was 17.0 Mt, which is 13.5 percent lower than the peak that occurred in 2010 (19.3 Mt).

The average unit value and cost of coal sold in Montana is shown on **table 3-14**. The value of coal sold for the state of Montana was determined by multiplying the total amount of coal produced in Montana by the average unit value of coal sold from 2012 through 2015.

Table 3-13.	Historic Coa	I Production	for	Montana	and	Big	Horn	and	Rosebud
	Counties					-			

Year	2012	2013	2014	2015	
Montana	36.7	41.9	44.5	42.1	
Percent Change		14.4	6.2	-5.4	
Big Horn County	22.6	24.9	27.3	25.8	
Percent Change		10.2	9.4	-5.5	
Rosebud County	8.0	8.0	8.8	9.6	
Percent Change		-0.5	9.9	9.1	
Big Horn & Rosebud Co.	30.7	32.9	36.0	35.4	
Percent Change		7.4	9.5	-1.7	

Production is in million tons.

Source: Montana Coal Council (2016)

Year	2012	2013	2014	2015
Average Unit Value (\$/ton)	12.14	12.23	16.02	16.41
Total Value (\$ million)	445.5	512.4	712.9	690.9

Source: Montana Coal Council (2012, 2013, 2014, 2015, and 2016)

As shown on table 3-15, total cumulative royalties from the Spring Creek Mine amounted to approximately \$448.1 million in 2015. SCC is the third largest surface coal mining monetary payer in the State of Montana (Montana Coal Council 2016). Table 3-15 shows that the state and federal governments are the major beneficiaries of these payments, whereas private owners of pre-mining land leases are minor beneficiaries of these payments. Mineral royalties are collected on the amount of production and the value of that production. The current royalty rate for federal coal leases at surface mines is 12.5 percent, with half of this revenue returned to the state. Coal severance taxes are collected by the state of Montana. Currently, Montana collects 15 percent of the price of the coal as severance tax.

Table 3-15. Royalty Payments from Coal Production at the SCM, 2012-2015					
Year	2012	2013	2014	2015	
Federal Collections	24.5	23.6	21.4	20.3	

6.4

2.3

33.2

5.9

1.8

31.2

6.8

1.6

29.7

7.8

0.7

28.8

Table 3-15.	Royalty Payments from	Coal Product	tion at t	he SCM,	2012-20	15

Collections are in million dollars

Total Royalty Collections¹

Source: SCC (2016)

State Collections

Private Collections

3.5.2 Population

According to U.S. census data, in 2015 Sheridan County had a population of 30,009 (U.S. Census Bureau 2016a). The 2012 population of Sheridan County was 29,596. Therefore, there was an increase of 893 persons or 3.0 percent since SCM's 2012 federal mining plan modification was approved.

Population in Big Horn County, Montana continues to be sparse. According to the U.S. Census Bureau, Big Horn County had a population of 13,242 in 2015. The 2012 population of Big Horn County was 12,994. Between 2012 and 2015, the population of Big Horn County grew by approximately 1.9 percent (U.S. Census Bureau 2016b).

3.5.3 Employment

A majority of the employees at the SCM reside in Sheridan County. The average total labor force in Sheridan County in March 2016 stood at 15,590 with an unemployment rate of 5.6 percent, compared to 5.7 percent in 2012 (Wyoming Department of Employment 2016). At the end of the second quarter of 2015, approximately 199 people in Sheridan County were employed in mining (including oil & gas extraction), representing about 1.4 percent of the employed labor force (Wyoming Department of Employment 2016). Total employment in Sheridan County generally decreased as of March 2016, when compared to March 2015. In March 2016, there were 15,069 employed persons in the county (Wyoming Department of Employment 2016). In 2014, the largest employment sector in Sheridan County was the management, business, science, and arts sector, with 37.2 percent of the employees. This was followed by sales (20.1 percent), service (16.7 percent), natural resources, construction, and maintenance (14.0 percent), and production, transportation, and materials moving (12.0 percent) (U.S. Census Bureau 2016c).

Decker and Spring Creek Mines are two of the three primary mining employers in Big Horn County. Montana receives the payroll taxes, royalties, and production taxes, but most of the 3-26 Spring Creek Mine LBA1 EA employees reside in Sheridan County. In 2015, the Decker and Spring Creek mines employed 130 and 273 people, respectively, with estimated payrolls of \$9,883,000 and \$25,704,000, respectively (Montana Coal Council 2016).

Wyoming's economy was exposed to a substantial decline in 2015 in the prices of oil, an extended period of low natural gas prices, and the decline in the price of coal (Wyoming Department of Workforce Services 2016). As well as direct effects to oil and gas and mining employment, the effects of the reduced demand for these natural resources also effects the required support industries for the mining and quarrying of minerals and for the extraction of oil and gas.

4.0 Environmental Consequences/Cumulative Impacts

4.1 Introduction

This chapter discusses the potential direct, indirect, and cumulative effects of the Proposed Action and the No Action Alternative, as described in Chapter 2. The discussion is organized by the affected resource in the same order as they are described in chapter 3 and then by alternative. The environmental consequences have been assessed assuming an 18 Mtpy production rate, which was provided by SCC based on current contracts and anticipated demand (SCC 2016a). The estimated annual production is in line with recent annual production (see **table 3-9**). The potential environmental consequences of coal exports have not been specifically discussed in this EA. The impacts assessments for resources that might relate to exports were evaluated using total estimated annual production, which included coal that might be exported. A discussion of the destination of current coal shipments is included in **section 1.2**.

An impact, or effect, is defined as a modification to the environment brought about by an outside action. Impacts vary in significance from no change, or only slightly discernible change, to a full modification or elimination of the resource. Impacts can be beneficial (positive) or adverse (negative). Impacts are described by their level of significance (i.e., significant, moderate, minor, negligible, or no impact). For purposes of discussion and to enable use of a common scale for all resources, resource specialists considered the following impact levels in qualitative terms.

Significant Impact: Impacts that potentially could cause irretrievable loss of a resource; significant depletion, change, or stress to resources; or stress within the social, cultural, and economic realm.

Moderate Impact: Impacts that potentially could cause some change or stress to an environmental resource but the impact levels are not considered significant.

Minor Impact: Impacts that potentially could be detectable but slight.

Negligible Impact: Impacts in the lower limit of detection that potentially could cause an insignificant change or stress to an environmental resource or use.

No Impact: No discernible or measurable impacts.

Direct impacts are defined as those impacts which are caused by the action and occur at the same time and place (40 CFR 1508.8[a]). Indirect impacts are those that are caused by the action and occur later in time or are farther removed in distance, but are still reasonably foreseeable (40 CFR 1508.8[b]). Cumulative impacts are those impacts that result from incremental effects of an action when added to other past, present, and reasonably foreseeable future actions regardless of what agency or other entity undertakes such other actions. Cumulative impacts occur over a given time period. The time period for cumulative effects includes the time period when the impacts of past and present actions and reasonably foreseeable future actions overlap with the time period when project impacts would occur (including construction, operation, and reclamation phases).

Impacts can be short term meaning these impacts generally occur over a short period during a specific point in the mining process and these changes generally revert to pre-disturbance conditions at or within a few years after the ground disturbance has taken place. Long-term impacts are defined as those that substantially would remain beyond short-term ground-disturbing

activities. Long-term impacts would generally last the life of the federal mining plan modification approval and beyond.

The direct, indirect, and cumulative effects of the Proposed Action and No Action Alternative are comparable to those described in the 2006 LBA EA, except as noted herein. In addition to addressing the specific issues identified in **chapter 1**, this updated environmental consequences analyses reflect changes to the mining operations presented in **chapter 2** and any updated descriptions of the affected environment presented in **chapter 3** that have taken place since the 2006 LBA EA and the 2012 federal mining plan modification were approved.

Regarding other relevant regional activity, SCC resubmitted TRI Major Permit Revision application to MDEQ on September 30, 2013, to permit the mining of approximately 68 Mt of recoverable coal to SMP C1979012. If approved, this revision would not increase annual coal production but would extend the SCM LOM by approximately 3.8 years. The Decker Mine is a surface coal mine owned and operated by Lighthouse Resources Inc., located approximately 1.5 miles southeast of the EA project area. The permitted mine operations area is approximately 11,718 surface acres. The 2015 coal production was 3.0 million tons. The Absaloka Mine is a surface coal mine located on and adjacent to the Crow Reservation, owned and operated by Westmoreland Resources, Inc. The mine is located approximately 45 miles northwest of the SCM. The permitted mine operations area is approximately 10,427 surface acres. The average annual coal production is 5.5 million tons. Big Metal Coal Co. LLC (BMC), a subsidiary of CPE, has entered into an Option to Lease Agreement with the Apsáalooke Nation (Crow Tribe) for three Project Areas, located in the southeast corner of the Crow Indian Reservation. These reserves are located adjacent (west) of the SCM and cumulatively contains an estimated 1.4 billion tons of coal owned by the Crow Tribe, which is held in trust by the U.S. for the Crow Tribe (BMC 2016). As of June 1, 2016, BMC has not submitted a Notice of Exercise of Option for any of the three lease options, and, in accordance with the Option to Lease Agreement, BMC is required to exercise an option by the end of June 2018, which indicates that planning and evaluation is in the initial stages. The Youngs Creek Mine is owned by CPE and is located in Wyoming approximately 7 miles southwest of the SCM. It encompasses approximately 7,822 acres of predominately privately-held coal resources and surface rights. Estimated recoverable coal resources are 287 Mt (CPE 2015b, Annual Corporate Report). The mine is permitted, but not there are no current mining operations. The Brook Mine, a subsidiary of Ramaco LLC, has submitted a mining permit application to the Wyoming Department of Environmental Quality to mine a maximum of 8 Mtpy of coal using a highwall mining technique. The Brook Mine is located in Wyoming, approximately 15 miles southwest of the SCM and encompasses approximately 4,549 acres of privately-held coal resources. Recoverable coal resources held by Ramaco are approximately 100 Mt (Billings Gazette 2014). The mine is not yet operational. There are no convention oil and gas facilities associated with the tracts and CBNG recovery has essentially ceased in the area (MBOG 2013). The nearest coal-fired power plants are the Colstrip coal-fired power plant, located about 55 miles north-northeast of the tract and the Hardin plant, located about 56 miles northwest of the tract (map 3-2).

The environmental and cumulative effects discussions below assume that under the Proposed Action, the federal mining plan modification to mine coal in the remaining federal coal lease MTM 94378 would be approved. Coal recovery would continue within the SCM permit boundary at an estimated annual rate of 18 Mt, in accordance with the MDEQ-approved mine permit. The recovery of the remaining federal coal would continue for approximately 4.7 additional years over the No Action Alternative.

Under the No Action Alternative, the mining plan modification for the federal coal would not be approved. Currently approved mining operations associated with federal coal would continue for approximately 1.4 years within federal leases MTM 069782 and MTM 088405 (6.8 Mt) but at a lower recovery rate of approximately 5 Mt.

4.1.1 Summary Comparison of Direct and Indirect Environmental Impacts

A summary comparison of the direct and indirect environmental impacts is included in **table 4-1** and in Table 2-2 of the 2006 LBA EA.

4.2 **Topography and Physiography**

4.2.1 Direct and Indirect Effects

4.2.1.1 Proposed Action

The direct and indirect effects to topography and physiography would not be substantially different than those described in the 2006 LBA EA. The Proposed Action would impact the topography and physiography of the remaining portions of lands included in MTM 94378 but these impacts would be similar to those currently occurring on the existing SCM coal leases as coal is mined and the mined-out areas are reclaimed. The direct effects on topography and physiography resulting from the Proposed Action as described in Section 4.1.1 of the 2006 LBA EA are expected to be moderate and permanent on all tracts. Typically, a direct permanent impact of coal mining and reclamation is topographic moderation. After reclamation, the restored land surfaces are generally gentler, with more uniform slopes and restored basic drainage networks. Portions of the original topography of the tracts are somewhat rugged. As a result, the expected post-mining topography would be more subdued, but would blend with the undisturbed surroundings. Following reclamation, the average post-mining topography would be slightly lower in elevation than the premining topography due to removal of the coal. The removal of the coal would be partially offset by the swelling that occurs when the overburden and interburden are blasted, excavated, and backfilled. There would be no indirect effects under the Proposed Action. As discussed in section 1.2, the MDEQ, through the PAP process, considered and approved the impacts of mining coal related to MTM 94378, including effects to topography and physiography and reclaiming the area to approximate original contour as required by provisions included in SMP C1979012. Table 2-2 provides comparisons between the acres of disturbance versus the acres of reclamation, by bond release phase for the years 2012 through 2015. While the percentage of reclamation acres compared to the disturbance acres has remained relatively constant, the percentage of advanced stages of reclamation has increased notably (0 percent to 9 percent for Phase III). The SCM is bound by reclamation responsibilities included in the MDEQ-approved SMP C1979012 and the BLM-approved R2P2.

Resource Name	Proposed Action	No Action Alternative		
Added In-Place Coal (Mt)	84.8	0.0		
Added disturbance	503.7 New Acres (124.2 Acres Previously Disturbed)	0 Acres		
Topography and Physiography	Moderate, permanent on all tracts. Local impacts only.	Moderate, permanent on all tracts due to mine related activity authorized under a revised state mine permit and revised federal mining plan. Local impacts only.		
Geology, Minerals and Paleontology	Moderate, permanent on all tracts. Recovery of 84.8 mm tons of Anderson/Dietz coal and CBNG within Anderson/Dietz coal. Although there would be a loss of CBNG through venting and/or depletion of hydrostatic pressure in Anderson/Dietz coal resulting from mining adjacent areas, CBNG recovery has been greatly reduced in the area. Local impacts only.	Moderate, permanent on all tracts due to mine-related activity authorized under a revised state mine permit and revised federal mining plan. Approximately 84.8 mm tons of coal would not be removed on the tracts but loss of CBNG would occur though venting and/or depletion of hydrostatic pressure in Anderson/Dietz coal resulting from mining adjacent areas. Local impacts only.		
Air Quality	Moderate to minor, short term from full mining on all tracts. Primarily local impacts, with the potential for regional and global impacts from transportation and combustion of coal.	Moderate to minor, short term on all tracts due to mine related activity authorized under a revised state mine permit and revised federal mining plan. Primarily local impacts, with the potential for regional and global impacts from transportation and combustion of coal.		
Water Resources – Surface Water	Moderate, short term on all tracts from full mining. Primarily local impacts, with the potential for regional impacts.	Moderate, short term on all tracts due to mine related activity authorized under a revised state mine permit and revised federal mining plan. Primarily local impacts, with the potential for regional impacts.		
Water Resources-Groundwater	Moderate, short and long term on all tracts due to aquifer (alluvial, overburden, and coal) removal. Local impacts only.	Moderate, short and long term on all tracts due to mine related activity authorized under a revised state mine permit and revised federal mining plan. Local impacts only.		
Alluvial Valley Floors	No impact – Not present	Same as Proposed Action		
Wetlands	No impact -Not present	Same as Proposed Action		
Soils	Moderate, short term on all tracts from full mining. Local impacts only.	Moderate, short term on all tracts due to mine-related activity authorized under a revised state mine permit and revised federal mining plan. Local impacts only.		

Table 4-1. Summary Comparison of Direct and Indirect Environmental Impacts

Resource Name	Proposed Action	No Action Alternative
Vegetation	Moderate, short term on all tracts from full mining. Local impacts only.	Moderate, short term on all tracts due to mine related activity authorized under a revised state mine permit and revised federal mining plan. Local impacts only.
Wildlife	Moderate, short term on all tracts from full mining. Loss of critical grouse areas would occur. Mitigation would be required for the loss of these critical areas. Local impacts only.	Moderate, short term on all tracts due to mine related activity authorized under a revised state mine permit and revised federal mining plan. The critical grouse areas would not be removed. Local impacts only.
Ownership and Use of Land	Moderate, short term on all tracts from full mining. Local impacts only.	Moderate, short term on all tracts due to mine related activity authorized under a revised state mine permit and federal mining plan.
Cultural Resources	Negligible, long term on all tracts from full mining. Two NRHP eligible cultural resources sites would be disturbed and mitigation would be required for the loss of these two NRHP site. Local impacts only.	Negligible, long term on all tracts due to mine related activity authorized under a revised state mine permit and revised federal mining plan. NRHP sites would not be disturbed. Local impacts only.
Visual Resources	Moderate, short term on all tracts from full mining. Local impacts only.	Moderate, short term on all tracts due to mine related activity authorized under a revised state mine permit and revised federal mining plan. Local impacts only.
Noise	Significant to minor, short term on all tracts from full mining. The significant effects would moderate rapidly due to the reduction effect related to distance.	Significant to minor, short term on all tracts due to mine related activity authorized under a revised state mine permit and revised federal mining plan. Local impacts only.
Transportation facilities	No impact	Same as Proposed Action
Hazardous and Solid Waste	Negligible	Same as Proposed Action
Socioeconomics	Moderate, beneficial, short term on all tracts from full mining. LOM State and Federal revenues from tract coal would be \$182.5 million. Local and regional impacts.	Moderate, beneficial short term on all tracts due to mine related activity authorized under a revised state mine permit and revised federal mining plan. LOM State and Federal revenues reduced by \$182.5 million, compared to Proposed Action. Local impacts only.

4.2.1.2 No Action Alternative

Under the No Action Alternative, SCC would terminate federal coal recovery operations within the boundaries of the MTM 94378 tracts in October 2016. SCC would proceed with reclamation of lands within the boundaries of the MTM 94378 tracts, following an orderly shutdown process. The shutdown would require revisions to the MDEQ-approved SMP C1979012 and the BLM-approved R2P2 to modify the reclamation plan, maximum economic recovery conditions, and coal recovery plans for areas within the MTM 94378 tracts. The impacts to topography under the No Action Alternative would be similar to those under the Proposed Action, but reclamation may be postponed while SMP C1979012 and the BLM R2P2 are revised. After reclamation has been completed, the impacts to topography would be negligible.

4.2.2 Cumulative Effects

The cumulative impacts to topography and physiography would not be substantially different than those described in the 2006 LBA EA. The cumulative effects would primarily be related to the existing SCM and the adjacent Decker Mine. Following surface coal mining and reclamation, topography would be modified within the permit boundary of the SCM. The cumulative effects on topography and physiography resulting from the Proposed Action are expected to be moderate and permanent on all tracts.

4.2.3 Mitigation Measures

No mitigation measures would be necessary for topography.

4.3 Geology, Mineral Resources, and Paleontology

4.3.1 Direct and Indirect Effects

4.3.1.1 Proposed Action

The direct and indirect effects to geology, mineral resources, and paleontology would not be substantially different than those described in the 2006 LBA EA. The geology from the base of the Anderson/Dietz coal seam to the land surface would be subject to permanent change on the areas of coal removal and mining would substantially alter the resulting subsurface physical characteristics of these lands. These impacts are occurring on the existing SCM coal leases as coal is mined and the mined-out areas are reclaimed. The Proposed Action would result in the recovery of approximately 84.8 Mt of federal coal within the Anderson/Dietz coal seam. The Proposed Action would also result in the loss of CBNG though venting and/or depletion of hydrostatic pressure in Anderson/Dietz coal resulting from mining adjacent areas. The direct and indirect effects on, mineral resources, and paleontology are expected to be moderate and permanent on all tracts.

As of April 14, 2016, 911 CBNG wells had been completed within the CX Field, which includes the EA tracts (Montana Board of Oil and Gas Conservation [MBOGC 2016a]), but no CBNG wells have been completed within the tracts. The Final Montana Statewide Oil and Gas Environmental Impact Statement and Proposed Amendment of the Powder River and Billings Resource Management Plans (BLM 2003) assumed an average well life of 20 years for CBNG wells in the PRB of Montana, based on a review of average production well life for existing wells east and west of the Tongue River. It is unlikely that any CBNG would be recovered from the Anderson/Dietz coal seam within the EA tracts due to the absence of existing CBNG wells on the tract and the relatively fast onset of mining activity scheduled for the tracts, if the federal mining plan modification request is approved. CBNG reserves not recovered from the Anderson/Dietz coal seam prior to mining would be vented to the atmosphere. There are no existing facilities or equipment associated with CBNG production and development on the tracts.

No unique or significant paleontological resources have been identified or are suspected to exist on the tracts. The likelihood of encountering significant paleontological resources is very small. Lease and permit conditions require that should previously unknown, potentially significant paleontological sites be discovered, work in that area must stop and measures must be taken to assess and protect the site.

4.3.1.2 No Action Alternative

Under the No Action Alternative, SCC would terminate federal coal recovery operations within the boundaries of the MTM 94378 tracts in October 2016. Impacts to the geological resources have resulted from current mining activity and therefore under this alternative, geological resources in the area would remain as described in **section 4.3.1.1**.

4.3.2 Cumulative Effects

The cumulative impacts to geology, mineral resources, and paleontology would not be significantly different than those described in the 2006 LBA EA. The PRB coalfield encompasses an area of about 12,000 square miles. The U.S. Geological Survey (USGS) estimate that there are approximately 162 billion tons of recoverable coal in the PRB, of which, an estimated 25 billion tons are considered economically recoverable coal, with a maximum stripping ratio of 10:1 (USGS 2013). The cumulative effects would primarily be related to the existing SCM and the adjacent Decker Mine. If developed, the Upper Youngs Creek, Youngs Creek, and Brooks mines would add cumulative effects related to approximately 17,250 permitted coal acres and approximately 1,563 Mt of coal.

According to April 14, 2016 information from the Montana Board of Oil and Gas Conservation (MBOGC) website, 1,120 CBNG wells have been drilled in Big Horn County. The MBOGC records indicate that a majority of the wells are privately held or state minerals, with only approximately 16 percent of the wells (176 of 1,120) being federal minerals. Status of these wells includes shut-in, producing, plugged and abandoned, and injection. Currently, 44 of the CBNG wells in Big Horn County are considered to be in production. The pace of CBNG development in Montana has recently slowed considerably (MBOGC 2016b). No production has been reported from the CX Filed, which is adjacent to the LBA1 tracts, since 2013 (MBOGC 2016c).

Impacts to paleontological resources as a result of the currently authorized and reasonably foreseeable cumulative energy development occurring in the PRB consist of losses of plant, invertebrate, and vertebrate fossil material for scientific research, public education (interpretive programs), and other values. Losses have and would result from the destruction, disturbance, or removal of fossil materials as a result of surface-disturbing activities, as well as unauthorized collection and vandalism. A beneficial impact of surface mining can be the exposure of fossil materials for scientific examination and collection, which might never occur except as a result of overburden removal, exposure of rock strata, and mineral excavation.

4.3.3 Mitigation Measures

No mitigation measures would be necessary for geology or mineral resources. Should significant paleontological resources be encountered as a result of the Proposed Action, the appropriate agencies would be consulted.

4.4 Air Quality

4.4.1 Particulate Matter

4.4.1.1 Direct and Indirect Effects

4.4.1.1.1 Proposed Action

Based on values included in **tables 3-2** and **3-3**, between 2008 and 2015, PM_{10} concentrations measured at the four air quality monitoring sites at the SCM ranged between approximately 29 and 79 percent of the annual MAAQS of 50 µg/m³. During the same time period, the PM_{10} values ranged between approximately 22 to 80 percent of the 24-hour NAAQS/MAAQS of 150 µg/m³. PM_{2.5} monitoring at the SCM is not required by MDEQ. Actual PM_{2.5} values presented in **table 3-4** from two monitoring locations in Sheridan, Wyoming (approximately 20 miles southwest of SCM, **map 1-1**) reveal that between 2008 and 2015, $PM_{2.5}$ concentrations ranged between approximately 29 and 94 percent of the 24-hour NAAQS of 35 µg/m³. During the same time period, $PM_{2.5}$ concentrations ranged between approximately 36 and 49 percent of the annual NAAQS of 12 µg/m³. The estimated $PM_{2.5}$ values for the SCM presented in **tables 3-5** and **3-6** also show that estimated 2008 through 2015 $PM_{2.5}$ concentrations were below the prescribed NAAQS.

SCC projects that the annual coal production is expected to average 18 Mt with mining the remaining federal coal within the EA tracts (SCC 2016a). SCM's currently approved air quality permit (MAQP #1120-12) from the MDEQ limits annual coal production to 30 Mt of coal. According to SCC, production would continue at an average rate of 18 Mtpy for approximately 4.7 additional years under the Proposed Action. Public exposure to particulate emissions from surface mining operations is most likely to occur along publicly accessible roads and highways that pass through the area of the mining operations. Occupants of residences in the area could also be affected. As indicated on **map 3-1**, the closest residence is located approximately 3,000 feet from Tract 1 disturbance and the closest public transportation route is Federal-Aid Secondary Route [FAS] 314, approximately 3,271 feet from disturbance associated with Tract 1. The nearest recreational opportunities are at the Tongue River Reservoir, approximately 15,000 feet from the EA tracts.

MDEQ issued air quality permit MAQP #1120-12 for the SCM on October 16, 2014. This air quality permit was issued based on an analysis using emission factors, estimation methods, and model selection consistent with MDEQ policy. The emission inventory was prepared based on site-specific operations projections associated with the 30 Mtpy mine plan.

 PM_{10} and $PM_{2.5}$ inventories for the mining activities at SCM were prepared for all years in the currently anticipated LOM. Two years were then selected for worst-case dispersion modeling of PM_{10} and $PM_{2.5}$ based on mine plan parameters and emission inventories. Fugitive emission sources and point sources were modeled using the AERMOD. The modeling follows the methods presented in a dispersion modeling protocol for the project submitted to MDEQ in April 2013 (CPE/Redhorse 2014) and on MDEQ comments on the original modeling analysis submitted September 2013. Per MDEQ guidance, modeling for NO_2 was not required because increased NO_x PTE would be well below 40 tpy (CPE/Redhorse 2014).

Modeling indicates the currently projected mine activities would be in compliance with the 24hour and annual PM_{10} ambient air standard for the life of the SCM. Based on mine plan parameters and highest emissions inventories, the years 2016 and 2018 were selected as the worst-case years for evaluation, because those years had the highest modeled PM_{10} concentrations. Coal production in both years was modeled at the maximum permitted production level of 30 Mt (CPE/Redhorse 2014). The results of 24-hour and annual dispersion modeling are included in **table 4-2**. The locations of the maximum-modeled PM_{10} and $PM_{2.5}$ concentrations for 2018 are shown on **map 4-1**. Under the modified mining plan proposed, the SCM would not cause or contribute to a violation of the federal 24-hour PM_{10} NAAQS of 150 µg/m³ (CPE/Redhorse 2014).

An inventory of all point sources, controls, and emissions for the MAQP #1120-12 air quality permit showed a maximum potential to emit of 21.0 tpy; therefore, a PSD increment consumption analysis was not necessary (a value below the 100 tpy major source threshold limit specified in ARM 17.8, Subchapter 8 – PSD and Subchapter 12 – Operating Permit Program means that SCM would not be subject to the Title V operating permit program (CPE/Redhorse 2014)).

Pollutant Averaging Period		(µg/m³) (µg/m³)		Total Concentration (µg/m ³)	NAAQS/MAAQS (µg/m³)	
		2016	Mine	Year		
PM10	24-hour	76.55 ^a	33.0	109.55	150 ª	
	Annual	20.22 ^b	17.5	37.72	50 °	
PM _{2.5} ^g	24-hour	II.I5 [♭]	15.0	26.15	35 ^d	
	Annual	4.13 ^b	5.5	9.63	12 °	
	•	2018	Mine	Year		
PM ₁₀ ^b	24-hour	90.82 ^a	33.0	123.82	150 ª	
	Annual	23.98 ^b	17.5	41.48	50 °	
PM _{2.5} ^g	24-hour	I4.53 [♭]	15.0	29.53	35 d	
	Annual	4.14 ^b	5.5	9.64	12 ^e	

 Table 4-2.
 SCM Particulate Matter Dispersion Modeling Results

a Violation occurs with more than one expected exceedance per calendar year, averaged over 3-years

b Highest modeled value

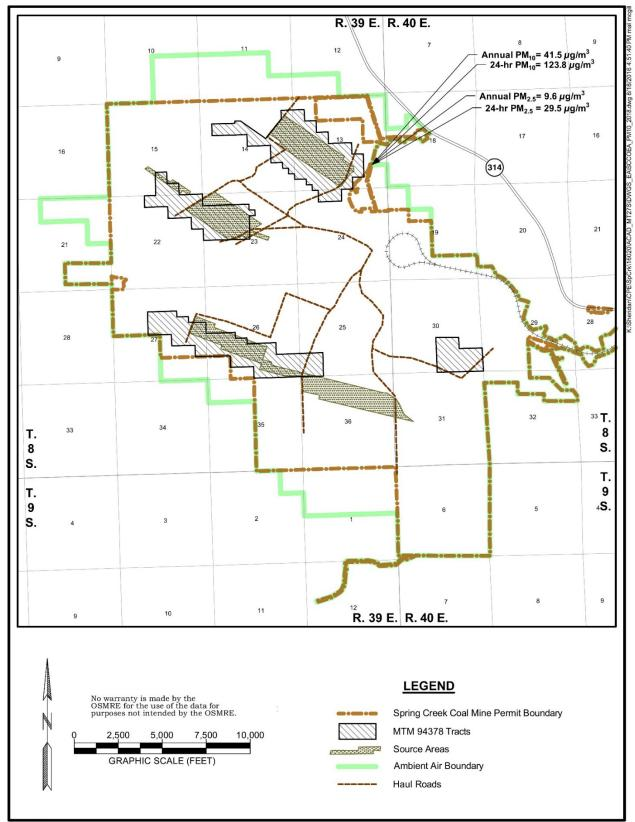
c Violation occurs when the 3-year average of the arithmetic means over a calendar year exceeds the value. EPA revoked the annual PM10 standard effective December 17, 2006.

d Violation occurs when the 3-year average of the 98th percentile values exceed the standard. Per EPA policy, use the maximum modeled concentration for comparison to the standard.

e Violation occurs when the 3-year average of the spatially averaged calendar year means exceed

There have been no recorded exceedances of the 24-hour or annual PM_{10} NAAQS or MAAQS at the SCM, and, based on estimated $PM_{2.5}$ values, there were no exceedances of the 24-hour or annual $PM_{2.5}$ NAAQS at the mine. The 2014 AERMOD modeling conducted for the current SCM permit predicted no future exceedances of the 24-hour and annual PM_{10} NAAQS/MAAQS at a 30-Mtpy production rate. The 2014 AERMOD modeling also predicted no future exceedances of the 24-hour or annual $PM_{2.5}$ NAAQS at a 30-Mtpy production rate (CPE/Redhorse 2014).





Map 4-1. Maximum Modeled PM₁₀ and PM_{2.5} Concentrations at the Spring Creek Mine Ambient Air Boundary for the Year 2018.

At the estimated average annual production rate of 18 Mt there would be an extension of approximately 4.7 years in the time the mine would produce and there would be an increase in overburden thickness but fugitive dust emissions are projected to remain within daily and annual NAAQS and MAAQS limits. The direct and indirect effects from particulate matter emissions resulting from the Proposed Action are expected to be moderate and short term on all tracts. As discussed in section 4.4.3, the effects of particulate matter emissions from coal combustion would be minor, when compared to total U.S. particulate emissions.

4.4.1.1.2 No Action Alternative

Under the No Action Alternative, SCC would terminate federal coal recovery operations within the boundaries of the MTM 94378 tracts in October 2016. SCC would proceed with reclamation of lands within the boundaries of the MTM 94378 tracts, following an orderly shutdown process. The shutdown would require revisions to the MDEQ-approved SMP C1979012 and the BLM-approved R2P2 to modify the reclamation plan, maximum economic recovery conditions, and coal recovery plans for areas within the MTM 94378 tracts. The impacts related to particulate matter emissions under the No Action Alternative would be similar to those under the Proposed Action but would not be extended for 4.7 additional years.

4.4.1.2 Cumulative Effects

The cumulative effects from particulate matter emissions are expected to be moderate and short term. Cumulative impacts from particulate matter emissions could be higher in the short term in this area due to coal mining activities if surface inversion occurs in the northern portion of the PRB. This would be temporary, lasting only during the inversion. Air quality impacts would cease to occur after mining and reclamation are complete. The effects of particulate matter emissions from coal combustion are included in **section 4.4.3**. The Decker Mine, located adjacent to the SCM, would contribute additional particulate matter emissions to the surrounding area. Modeling conducted for MAQP #1120-12 air quality permit included effects from the Decker Mine. As the model indicated, under the modified mining plan proposed, the SCM would not cause or contribute to a violation of the federal 24-hour PM₁₀ NAAQS of 150 μ g/m³ (CPE/Redhorse 2014).

4.4.1.3 Mitigation Measures

No mitigation measures beyond those required by the SCM air quality permit would be required for emissions of particulate matter (CPE/Redhorse 2014).

4.4.2 Emissions of Nitrogen Oxides (NO_x) and Ozone (O₃)

4.4.2.1 Direct and Indirect Effects

4.4.2.1.1 Proposed Action

SCC projects that the annual coal production is expected to average 18 Mt with mining of the remaining federal coal associated with the EA tracts (SCC 2016a). SCM's currently approved air quality permit from the MDEQ limits annual coal production to 30 Mt of coal. According to SCC, the recovery of federal coal would continue at an average rate of 18 Mtpy for approximately 4.7 additional years under the Proposed Action. The mine is not required to monitor NO_X or O_3 so a direct comparison with the Montana standards is not possible.

As presented in **table 3-7**, NO_2 data collected at the currently active AQS monitoring sites in Rosebud County nearest to the SCM were well below the NAAQS 98th percentile concentration

of 188 μ g/m³ (0.100 ppm), as indicated in **table 3-1**) and below the MAAQS 98th percentile concentration of 608 μ g/m³ (0.30 ppm, as indicated in **table 3-1**). Therefore, ambient air quality within the vicinity of the proposed action is in compliance with the NO₂ NAAQS and MAAQS.

While, per MDEQ guidance, modeling for NO_2 is not required because estimated NO_x PTE would be well below 40 tpy, the SCM did include modeled results for total annual NO_x emissions for 2013 through 2025. As with particulate matter modeling, the years 2016 and 2018 were selected as the worst-case years, because those years had the highest modeled NO_{χ} concentrations. NO_{χ} modeling closely followed many of the same procedures used in the PM₁₀ analysis. Emissions were apportioned in a similar manner and the same meteorological data set was used. Area source, haul road, and point source information for the SCM and Decker Mine and information for railroads, roads, power plants, and regional sources provided by MDEQ ARMB were included in the model (CPE/Redhorse 2014). The amount of NO_x emissions from blasting is related to the amount of ammonium nitrate fuel oil (ANFO) blasting agent used. Total annual NO_x emission rates for 2016 and 2018 are expected to be 558.9 ton and 555.8 ton, respectively. These NO_x values were included in SCC's 2014 air quality permit application that was submitted to MDEQ/ARMB, for a revision to MAQP #1120-12 (CPE/Redhorse 2014). MDEQ/ARMB determined that, based on the modeling analysis and past monitoring, the permit modification request would not likely substantially degrade air quality (MDEQ/ARMB 2014). Public exposure to NO_x emissions caused by surface mining operations is most likely to occur along publicly accessible roads and highways that pass through the area of the mining operations. Occupants of residences in the area could also be affected. The closest public transportation route is Route FAS 314, which is within 3,870 feet of Tract I and there are occupied dwellings located approximately 3,280 feet north of the EA tracts. The closest residence is located approximately 3,250 feet from Tract 1. The nearest recreational opportunities are at the Tongue River Reservoir, approximately 15,000 feet from the proposed tracts. The direct and indirect effects from NO_x emissions resulting from the Proposed Action are expected to be moderate and short term on all tracts.

As indicated in **section 3.1.4.2**, O_3 monitoring is not required at the SCM but O_3 levels have been monitored at AQS Site 300870001, which is located approximately 28 miles northeast of the tract, since 2010. No exceedances of the 8-hour or O_3 standard have occurred at monitoring site 300870001 since monitoring began in 2010. Based on information provided by SCC that mining methods would not be significantly different that those currently employed at the mine (SCC 2016a), the direct and indirect effects from O_3 emissions resulting from the Proposed Action are expected to be minor and short term.

4.4.2.1.2 No Action Alternative

Under the No Action Alternative, SCC would terminate federal coal recovery operations within the boundaries of the MTM 94378 tracts in October 2016. SCC would proceed with reclamation of lands within the boundaries of the MTM 94378 tracts, following an orderly shutdown process. The shutdown would require revisions to the MDEQ-approved SMP C1979012 and the BLM-approved R2P2 to modify the reclamation plan, maximum economic recovery conditions, and coal recovery plans for areas within the MTM 94378 tracts. The impacts related to NO_X and O_3 emissions under the No Action Alternative would be similar to those under the Proposed Action but would not be extended for 4.7 additional years.

4.4.2.2 Cumulative Effects

The cumulative effects from NO_X and O_3 emissions are expected to be moderate and short term. Cumulative impacts from NO_X and O_3 could be higher in the short term in this area due to coal mining activities if surface inversion occurs in the northern portion of the PRB. This would be temporary, lasting only during the inversion. Air quality impacts would cease to occur after mining and reclamation are complete.

4.4.2.3 Mitigation Measures

No mitigation measures beyond those required by the SCM air quality permit would be required for emissions of NO_X or O_3 .

4.4.3 Air Quality Related Values (AQRVs)

4.4.3.1 Direct and Indirect Effects

4.4.3.1.1 Proposed Action

<u>Visibility</u>

MDEQ has determined that the SCM is not a major stationary source, in accordance with ARM 17.8.818. Therefore, the state of Montana does not require mines to evaluate impacts on Class I areas; however, OSMRE considers such issues during the federal mining plan modification review process.

Because MDEQ does not require the SCM to evaluate visibility impacts on Class I areas, the mine does not monitor visibility so a direct comparison with the Montana standards is not possible. The impacts to visibility from mining the EA tracts have been inferred from the currently permitted impacts of mining the existing coal leases at the SCM. The nearest Class I area is located approximately 19 miles north of the proposed tracts at the Northern Cheyenne Indian Reservation. As indicated on **figure 3-I**, the long-term trend in visibility at the Northern Cheyenne Indian Reservation appears to be relatively stable, if not improving slightly. If the coal within the tracts is mined, the tract would be mined as an integral part of the SCM. The average annual coal production for the mine is anticipated to be approximately 18 Mt if the federal mining plan modification is approved to include the remaining federal coal in the EA tracts. Impacts to visibility under the Proposed Action would be minor but they would be extended by approximately 4.7 years.

Overburden is generally thicker in the tracts than the current lease areas; therefore, state-of-theart methods to minimize any increases in blast sizes and/or blasting agents would be employed. Thus, emissions from blasting are not expected to increase substantially, notwithstanding the increased thicknesses of overburden that would be excavated in the tract. The expected levels of pollutants and particulates that effect visibility would be within the approved MAQP #1120-12. The proposed project area is not directly influenced by other air quality regulations (i.e. Class I air shed). The direct and indirect effects to visibility resulting from the Proposed Action are expected to be moderate and short term.

Air Quality Related Values Related to Coal Combustion

Emissions that affect air quality also result from combustion of fossil fuels. **Table 4-3** presents the estimated PM_{10} , $PM_{2.5}$, SO_2 , NO_x , and Hg emissions estimates from coal mined at the SCM used

for power generation in comparison with 2012 through 2015 values. Emission estimates for 2016 through 2021 are also provided based on the projected average coal recovery for the time period.

Table 4-3. Estimated Annual PM₁₀, PM_{2.5}, SO₂, NO_x, and Hg Contributions from Coal Combustion for 2012-2015 and 2016-2021, Compared to U.S. Total Emissions

Source	2012	2013	2014	2015	2016- 2021 Average	Total U.S. Emissions	2016-2021 Average % of U.S.
Mt Tons of Coal	17.2	17.7	17.3	17.0	18.0		
PM ₁₀ (Tons)	3,845.0	3,956.8	3,867.4	3,800.3	4,023.9	20,616,000	0.02%
PM _{2.5} (Tons)	1,172.7	1,026.8	1,179.6	1,159.1	1,227.3	6,033,000	0.02%
SO ₂ Emissions (Tons)	70,906.4	70,081.9	71,318.6	70,081.9	74,204.3	4,991,000	0.60%
NO _x Emissions (Tons)	27,398.3	27,079.7	27,557.6	27,079.7	28,672.7	12,412,000	0.23%
Hg Emissions (Tons)	0.28	0.27	0.28	0.27	0.29	52.0	0.56%

Source: WWC completed calculations, which are provided in appendix G. PM10, PM2.5, SO₂, and NO_X 2014 emissions (EPA 2016c), Hg 2011 emissions (EPA 2016e)

Impacts to air quality related to coal combustion under the Proposed Action would be similar to the conditions currently experienced. When compared to total U.S. emissions, direct and indirect effects would be minor (less than one percent of the U.S. average emissions) but they would be extended by approximately 4.7 years.

Acidification of Lakes

Because the SCM is not required by MDEQ to monitor H_2S , a direct comparison to MAAQS standards is not possible. Because factors affecting H_2S emissions would not change as a result of the Proposed Action, the direct and indirect effects have been inferred from the currently permitted impacts of mining the existing coal leases at the SCM. As indicated on in **table 3-10**, the 2008-2014 trend in H+ at monitoring site MT00 appears to be relatively stable. Based on this comparison of the current information available, the Proposed Action is not expected to contribute to increased direct or indirect effects from acidification of lakes

4.4.3.1.2 No Action Alternative

Under the No Action Alternative, SCC would terminate federal coal recovery operations within the boundaries of the MTM 94378 tracts in October 2016. SCC would proceed with reclamation of lands within the boundaries of the MTM 94378 tracts, following an orderly shutdown process. The shutdown would require revisions to the MDEQ-approved SMP C1979012 and the BLM-approved R2P2 to modify the reclamation plan, maximum economic recovery conditions, and coal recovery plans for areas within the MTM 94378 tracts. The impacts related to visibility and acidification of lakes under the No Action Alternative would be similar to those under the Proposed Action but would not be extended by approximately 4.7 years.

4.4.3.2 Cumulative Effects

CBNG recovery has been greatly reduced in the area and is not included in cumulative impacts assessments. As discussed in **section 3.1.4.3**, the nearest Class I area is located approximately 19 miles north of the proposed tracts at the Northern Cheyenne Indian Reservation. Because this Class I area is not in line with the prevailing wind (**see section 3.1.2**), it would not be impacted by the Proposed Action and is not included in the cumulative effects analysis.

Blasting, coal crushing, loading and hauling of coal, moving equipment, and other activities associated with surface coal mining and the combustion of coal at power plants produce particulates that can be released into the air, which could impact AQRVs. The cumulative effects on AQRVs are expected to be moderate and short term. Cumulative impacts to AQRVs could be high in the short term in this area due to coal mining activities if surface inversion occurs in the northern portion of the PRB. This would be temporary, lasting only during the inversion. Inversion modeling was not conducted for the SCM area but all air quality standards are currently being met at the mine. Air quality impacts would cease to occur after mining and reclamation are complete. The cumulative effects that would increase the potential for acidification of lakes resulting from the Proposed Action are expected to be minor and short term. Air quality impacts from the SCM would cease to occur after mining and reclamation are completed.

4.4.3.3 Mitigation Measures

No mitigation measures beyond those required by the SCM air quality permit would be required for visibility.

4.4.4 Greenhouse Gas Emissions

On August I, 2016, the Council on Environmental Quality (CEQ) issued final guidance for federal departments and agencies on consideration of GHG emissions and the effects of climate change in NEPA reviews (CEQ 2016). As stated in the document, "CEQ is issuing the guidance to provide for greater clarity and more consistency in how agencies address climate change in the environmental impact assessment process." The guidance document also states the agencies "have discretion in how they tailor their individual NEPA reviews to accommodate the approach outlined in this guidance, consistent with the CEQ Regulations and their respective implementing procedures and policies." CEQ recommends that agencies consider:

- I. the potential effects of a proposed action on climate change as indicated by assessing GHG emissions, and
- 2. the effects of climate change on a proposed action and its environmental impacts.

By the time the CEQ guidance was released, the preparation of this EA was well underway—a draft had been issued to the public and the public comment period had ended. Thus, in accordance with that guidance, this EA applies that guidance only to the extent practicable.

4.4.4.1 Direct and Indirect Effects of the Proposed Action

4.4.4.1.1 Proposed Action

Each GHG has a different lifetime in the atmosphere and a different ability to trap heat in the atmosphere. To allow different gases to be compared and added together, emissions can be converted into CO_2e emissions. SCM estimated emissions from combined sources based on annual coal recovered from 2012 through 2015 and known production and variables used to calculate CO_2e emissions, and for the 2016-2021-time period using estimated production and estimated variables (**table 4-4**). CO_2e emissions are projected to remain constant at the SCM for the LOM. The Proposed Action would not increase annual production but would extend the life of the mine by approximately 4.7 years. The direct and indirect effects from GHG emissions at the mine resulting from the Proposed Action are expected to be minor and short term. Because emissions would remain constant and because 2016-2021 emissions are estimated to represent

only 0.54 percent of the projected 2020 U.S. CO_2 emission, impacts would be potentially detectable but slight, meeting the definition of "minor" as described in the EA.

As presented in **table 4-4**, the transportation and combustion of the coal are the primary contributing factors related to CO_2e emissions from the Proposed Action, accounting for approximately 99 percent of the emissions. Based on estimated average annual CO_2e emissions of 31,065,872 metric tons (31.1 million metric tons) from coal mined from 2016 through 2021, the total estimated CO_2e emissions from coal mined at the SCM (including rail transport and coal combustion) resulting from the Proposed Action would be 146,009,598 metric tons (146.01 million metric tons). The direct and indirect effects from GHG emissions when rail transport to final destinations at power plants and loading terminals and coal combustion are included are expected to be moderate and short term.

Average)					
Source	2012	2013	2014	2015	2016-2021 Average
Total Tons Recovered	17.2	17.7	17.3	17.0	18.0
Fuel	43,799	44,651	45,080	47,241	50,020
Electricity	19,077	19,702	19,077	19,606	20,199
Mining Process	145,535	150,110	146,614	144,678	153,188
Total of Three Mine Sources	208,411	214,463	210,771	211,525	223,407
Rail Transport	646,692	676,667	652,632	634,896	694,985
From Coal Combustion	28,807,592	29,645,022	28,975,078	28,472,620	30,147,480
Total Estimated CO ₂ e Production	29,662,695	30,536,153	29,838,480	29,319,040	31,065,872

Table 4-4. Estimated Annual Equivalent CO_2 (CO_2e) Emissions¹ for the Proposed Action from Coal Mined at the SCM (2012 through 2015, and 2016-2021 Average)

¹ CO₂e in metric tons. Source: WWC (2016), calculations are provided in **appendix F**

4.4.4.1.2 No Action Alternative

SCM estimated GHG emissions for combined operations based on annual coal recovered from 2012 through 2015 and known production and variables used to calculate CO₂e emissions, and for the 2016-2021-time period using estimated production and variables (**table 4-5**). CO₂e emissions would decrease by approximately 71 percent at the SCM as a result of the No Action Alternative. The decrease is expected to result from the 72 percent decreased in coal recovery. SCC is estimating that coal recovery would be approximately 0 Mtpy for approximately 2 years while it reconfigured its mining operations and applied for, and obtained, MDEQ approval for a revised SMP. Annual production would resume at a rate of approximately 5 Mt starting in 2018. The impacts directly resulting from GHG emissions under the No Action Alternative would be similar to those under the Proposed Action but would not be extended by approximately 4.7 years.

Table 4-5.	Estimated Annual Equivalent CO_2 (CO_2e) Emissions ¹ for the No Action
	Alternative from Coal Mined at the SCM (2012 through 2015, and 2016-
	2021 Average)

Source	2012	2013	2014	2015	2016- 2021 Average ²
Total Tons Recovered	17.2	17.7	17.3	17.0	5.0
Fuel	43,799	44,65 I	45,080	47,241	I 3,894
Electricity	19,077	19,702	19,077	19,606	5,611
Mining Process	145,535	150,110	146,614	144,678	42,495
Total of Three Mine Sources	208,411	214,464	210,770	211,524	62,000
Rail Transport	646,692	676,667	652,632	634,896	130,122
From Coal Combustion	28,807,592	29,645,022	28,975,078	28,472,620	8,374,300
Total Estimated CO₂e Production	29,662,695	30,536,153	29,838,480	29,319,040	8,566422

¹ CO₂e in metric tons. Source: WWC (2016), calculations are included in **appendix F**

2 Approximately 2 years at 0 Mtpy to revise the state and federal permits. Annual production to resume at a rate of approximately 5 Mt starting in 2018

4.4.4.2 Cumulative Effects

As discussed in **chapter 2**, under the currently approved mining plan, SCC anticipates that the SCM would mine its remaining estimated 84.8 Mt of recoverable federal coal reserves associated MTM 94378 in approximately 4.7 years, at an average annual production rate of approximately 18 Mt. Under the Proposed Action, SCC estimates that the life of the mine would be extended by about 4.7 additional years at an average annual coal production rate of approximately 18 Mt for a total of 84.8 Mt of recoverable coal.

In 2014, energy-related activities in the U.S. accounted for approximately 5,556 million metric tons of CO₂e emissions and year 2020 energy-related activities would produce 5,774 million metric tons CO₂ (EPA 2016d and USEIA 2011, respectively). Using those estimates, the total 2015 CO₂e emissions from coal mined the SCM (29.3 million metric tons – from **table 4-4**) represented 0.53 percent of the 2014 U.S. energy-related emissions. The estimated average 2016-2021 CO₂e emissions from coal mined at the SCM (31.1 million metric tons – from **table 4-4**) would represent 0.54 percent of the projected 2020 U.S. CO₂ emissions. The cumulative effects resulting from the Proposed Action would maintain GHG emissions at current levels and are expected to be minor and short term.

4.4.4.3 Mitigation Measures

A majority (approximately 99 percent) of the GHG emitted identified in the EA are from nonmining activities, not controlled by SCC (e.g., rail transportation to and combustion at power plants). The DOI generally has no regulatory authority over GHG emissions from rail transportation and coal combustion. Air emissions, both direct and indirect, are regulated by other regulatory entities, including MDEQ (for emissions at the SCM) and other states' regulatory agencies (for emissions from out-of-state power plants), through permit limits. Given these facts, OSMRE has determined that no additional mitigation is required.

4.4.5 Climate Change Cause and Effect

4.4.5.1 Proposed Action/No Action Alternative

Although the effects of GHG emissions and other contributions to climate change in the global aggregate are estimable, it is currently not feasible to determine what effect GHG emissions in a specific area resulting from a specific activity might have on climate change and resulting environmental impacts.

Historically, the coal mined in the PRB has been used as one of the sources of fuel to generate electricity in power plants located throughout the U.S. Coal-fired power plant emissions include CO_2 , which has been identified as a principal anthropogenic greenhouse gas. According to the EPA (2016) in 2014 (the most recent year of available CO_2 data at this time):

- 1. CO_2 emissions represent approximately 81 percent of the total 2014 U.S. greenhouse gas emissions.
- 2. Estimated CO_2 emissions in the U.S. totaled 6,870.5 million metric tons in 2014, which was a 3.1 percent decrease from 2012.
- 3. Estimated CO_2e emissions from energy-related consumption in the U.S. totaled 5,556 million metric tons in 2014.
- 4. Estimated CO_2 emissions from the electric power sector totaled 2,080.7 million metric tons, or approximately 37 percent of total U.S. energy-related CO_2 emissions in 2014.
- 5. Estimated CO_2 emissions from fossil fuel electric power generation totaled 2,039.3 million metric tons, or about 36.7 percent of total U.S. energy-related CO_2 emissions in 2014.

Approximately 95 percent of the coal mined in 2014 in the Montana PRB was used to generate electricity by coal-fired power plants in the U.S. (USEIA 2016). Coal production from the Montana PRB represented approximately 3.7 percent of the coal used for power generation in 2014, which means that Montana PRB surface coal mines were responsible for approximately 75.0 million metric tons of the estimated U.S. CO₂ emissions from coal power generation in 2014. The SCM produced 17.3 Mt of coal in 2014, which represents approximately 38.9 percent of the coal produced in the Montana PRB in 2014, or about 28.5 million metric tons (1.4 percent) of the estimated 2014 U.S. CO₂ emissions from coal power generation. In 2014, approximately 86,000 tons (0.53 percent) of coal mined at the SCM was burned in Montana power plants (SCC 2016a). Information included in Montana's CCAC estimated that approximately 15.2 Mt of GHG were emitted in 2010 (the most current Montana GHG emission estimates available) to generate electricity or from the fossil fuel industry (CCAC 2007). Using these numbers, it is estimated that the coal from the SCM that was burned in Montana power plants accounted for approximately 80,560 tons of GHG in 2010.

As stated above, estimated CO_2 emissions in the U.S. decreased 3.1 percent from 2012 through 2014 (EPA 2016c). Under the Proposed Action, SCC anticipates producing the coal included in the EA tracts at 18 Mtpy levels, using existing production and transportation facilities. This would extend the mine's current GHG emissions by approximately 4.7 years and combustion of LBA1 tracts federal coal in coal-fired power plants would also continue for approximately 4.7 additional years. Because CO_2 emissions have been declining in recent years and because CO_2 from coal mined at the SCM would remain at or only slightly above current levels, climate impacts associated

with direct/indirect emissions from LBA1 from mining, transportation, and combustion would be moderate but short term. The impacts would diminish after the life of the mine.

4.4.5.2 Cumulative Effects

Cumulative effects from future coal mining and coal production are difficult to quantify due to market and regulatory forces. Due to increasing supplies of natural gas, the cost of natural gas has declined relative to coal, making coal less competitive based on price. U.S. electricity generation from coal-fired power plants is declining and is expected to continue to decline. From 2005 to 2011, GHG emissions from U.S. power plants decreased approximately 15 percent (EPA 2016d). The decrease is likely due to greater use of natural gas and increased use of renewable energy sources (U.S. Department of State 2014).

Electricity generation has accounted for approximately one-third of U.S. GHG emissions (EPA 2014). However, state and federal regulations will decrease GHG emissions from power plants. And as of January 2013, 29 states had a renewable portfolio standard, which requires utilities to supply a certain amount of electricity to customers from renewable energy sources or install a certain amount of electricity-generating capacity from renewable energy sources in a set time frame (U.S. Department of State 2014). In addition, the EPA recently proposed three new regulations to reduce CO₂ emissions from new, existing, and modified or reconstructed power plants (U.S. Senate 2015). Montana has formulated a climate action plan that evaluated GHG reduction opportunities in various sectors of Montana's economy (CCAC 2007). Montana's climate action plan provided recommendations, including the fossil fuel production sector, to reduce GHG emissions in the state over the period from 2007 through 2020 and their respective net costs or benefits on a cost-effectiveness (i.e., cost-per-ton-reduced) basis (CCAC 2007).

Another approach to analyze possible climate change impacts is to calculate the so-called "social cost of carbon". The social cost of carbon protocol was developed for use in cost-benefit analyses for proposed regulations that could impact cumulative global GHG emissions (EPA 2015e). The social cost of carbon estimates economic damages associated with increases in carbon emissions and includes, but is not limited to changes in net agricultural productivity, human health, and property damages associated with increased flood risks.

The social cost of carbon is typically expressed as the cost in dollars per Mt of emissions and there is a wide range of costs, with the greatest influence on costs caused by the discount rate. The discount rate is a measure to estimate the present value for costs/damages that may occur far out into the future. For 2020 emissions, the range in social cost of carbon presented by the EPA is \$12/Mt to \$123/Mt, represented as 2007 dollars (EPA 2015e).

OSMRE has elected not to specifically quantify the social cost of carbon First, the GHG emissions associated with the project are mostly from the indirect effects of coal combustion, and there is no consensus on the appropriate fraction of social cost of carbon tied to electricity generation that should be assigned to the coal producer. In addition, there is no certainty that GHG emissions at power plants would actually be reduced if the federal coal associated with the Proposed Action was not mined, given that the power plants supplied by SCC have alternative sources for coal, and the SCM also has non-federal coal reserves that could be mined (see section 2.0). Also, in order to provide any meaningful insight, the projected social cost of carbon would need to be viewed in context with other costs and benefits associated with the Proposed Action. Given the uncertainties associated with assigning a specific and accurate social cost of carbon to the Proposed

Action and the uncertainties that indirect GHG emissions would actually be reduced under any reasonable Project alternatives, OSMRE has elected to quantify direct and indirect GHG emissions and evaluated these emissions in the context of Montana and national GHG emission inventories (table 4-4).

4.4.5.2.1 Direct and Indirect Effects on the Proposed Action/No Action Alternative

CEQ's guidance for GHG emissions in NEPA reviews included assessing the effects of climate change on a proposed action (CEQ 2016).

USGS predicted potential impacts between 2025 – 2049 using the conservative climate change scenario (RCP8.5), which assumes no new climate change regulations or reductions would be implemented (USGS, 2016). According to the USGS National Climate Change Viewer (USGS 2016), potential climate change impacts in Big Horn County, Montana could include:

- 1. annual mean temperature increases of up to 4.0 degrees Fahrenheit,
- 2. annual mean precipitation increases of up to 0.4 inch per day,
- 3. annual mean snowfall decrease of up to 0.1 inch per year,
- 4. annual mean soil water storage decrease of up to 0.2 inch per year,
- 5. annual mean evaporation deficit increase of up to 0.2 inch per month, and
- 6. no annual mean changes to runoff.

The Proposed Action would be expected to be completed by 2021 and, therefore, would not be subject to the full extent of these potential climate change impacts. While it is unlikely that the full extent of the climate changes listed above would occur within the life of the Proposed Action, for analysis purposes, the EA assumes that the maximum annual mean values would be realized during the life of the mine.

<u>Hydrology</u>

The potential changes to the annual snowfall, precipitation levels, and streamflow could impact area surface water body levels, groundwater recharge, and soil erosion. During the anticipated 4.7-year life of the project, natural variations results in dryer or wetter years. Considering the overall climate change timeframe of centuries, it is possible that decreased snowpack may be observable locally, or may not during the project timeframe. Likewise, decreases in streamflow may be observed, but during the mining dewatering timeframe of 4.7 years, mine dewatering may compensate for climate change related stream flow reduction, or may have no additional influence on streamflow. Therefore, there will be no climate change impacts on streamflows where project impacts occur or they may be negligible during the project timeframe. The Proposed Action would have moderate, short-term impacts to surface water bodies and groundwater, however, the impact from changes to these resources based on climate change would be negligible and longterm.

<u>Soils</u>

The Proposed Action would involve new surface disturbance of approximately 503.7 acres. As described in section 4.8.1.1, the direct and indirect effects related to the Proposed Action to soils would be moderate and short term on all tracts. However, the USGS climate viewer does not predict any annual mean changes to runoff so there would be negligible impacts from climate change on soils.

Sage Grouse

The Proposed Action is consistent with MFWP's MGRSG Advisory Council guidance (MGRSG Advisory Council 2014) and BLM's Approved Resource Management Plan (BLM 2015b), which take into account potential climate change. Impacts from climate change on the greater sage-grouse during the life of the project are anticipated to be negligible.

Reclamation

The post-reclamation land use would be wildlife habitat and grazing, consisting of vegetation cover of grasses and shrubs. Potential changes to the natural environment, as listed above, could result in the need to consider different plant species during reclamation to account for the higher temperatures and increased precipitation levels. MDEQ regulates surface coal mining operations and the surface effects of underground coal mining on federal lands within the state of Montana. Federal coal leaseholders in Montana must submit a permit application package to OSMRE and MDEQ for any proposed revisions to reclamation operations on federal lands in the state. Therefore, any change to reclamation practices (i.e., seed mix) at the SCM would require the approval of MDEQ. Climate change impacts on reclamation during the life of the project would be negligible. Reestablishment of wildlife and vegetation in areas that have been disturbed is reliant on the reclamation process which would be negligibly impacted by climate change; therefore, climate change impacts to wildlife and vegetation in reclaimed areas would be negligible and longterm.

4.5 Water Resources

4.5.1 Groundwater

4.5.1.1 Direct and Indirect Effects

4.5.1.1.1 Proposed Action

Additional discussions regarding surface water can be found in sections 3.5.1 and 4.1.4 of the 2006 LBA EA. Additional discussions can also be found in the groundwater portion of the Cumulative Hydrologic Impacts Assessment (CHIA) for the SCM, Application 00183 (MDEQ 2014b). The existing federal leases at the SCM include approximately 7,795.0 acres, including the MTM 94378 federal lease tracts. Additional surface disturbance from lease MTM 94378 is 627.9 acres, of which 124.2 acres have already been disturbed. Under the proposed action, continued mining of the EA tracts would extend the area of overburden and coal removal onto 503.7 acres. Additionally, approximately 554.2 acres within the four lease tracts have been previously disturbed as approved by SCC's SMP C1979012.

The general impacts to groundwater as a result of surface coal mining include the following:

- 1. The removal of the coal aquifer and any overburden and alluvial aquifers within the areas that are mined would continue, as would the replacement of these aquifers with backfilled overburden material. Should any overburden or alluvial aquifer be critical to the area's hydrologic balance, and restoration of the essential hydrologic functions can only be achieved by reestablishment of the aquifer, these materials may be selectively salvaged and replaced.
- 2. A lowering of static water levels in the coal and overburden aquifers around the mine would continue due to dewatering associated with removal of these aquifers within the mine boundaries. This reduction in static water levels would not be

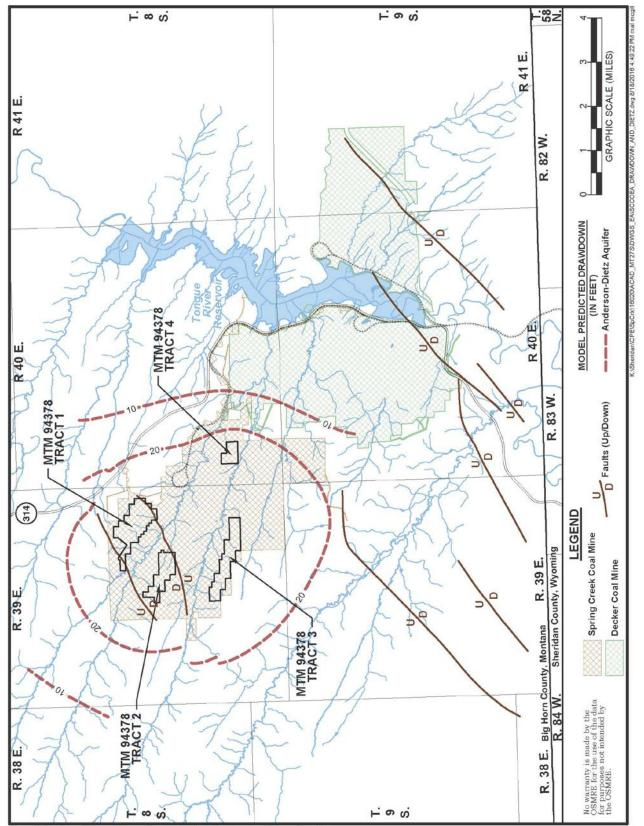
permanent, and recharge to the backfill and adjacent undisturbed aquifers would occur as mined areas are reclaimed.

Other groundwater impacts may or may not occur, or may occur only at specific locations, include changes in water quality (usually deterioration) outside the area that is mined and reclaimed. This would result from communication between the reclaimed aquifer and the unmined aquifer, and changes in recharge-discharge conditions and/or groundwater flow patterns.

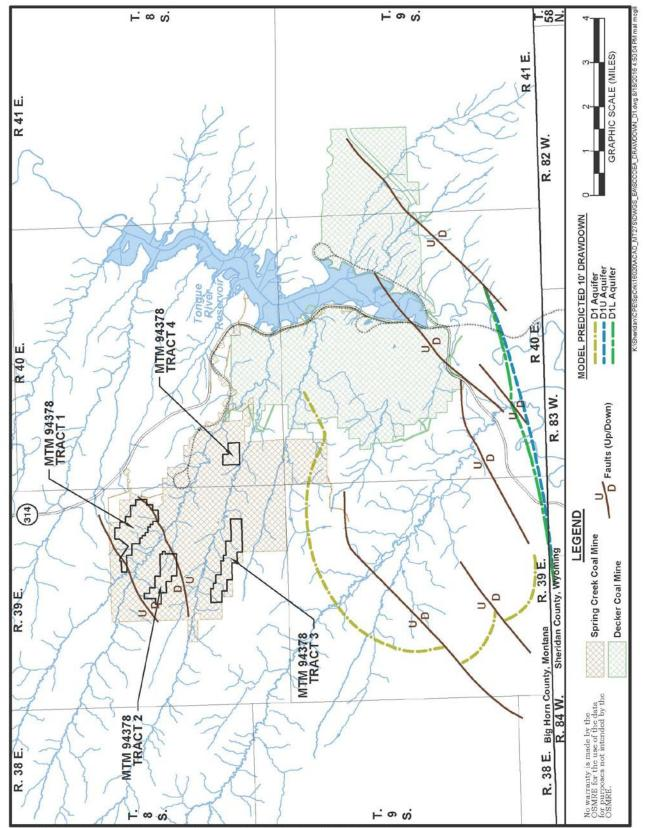
Additional alluvial, overburden, and Anderson/Dietz coal aquifers would be removed in the EA tracts during the mining process. These aquifers would be replaced with backfilled overburden and interburden materials. The physical characteristics of the reclaimed backfill material are dependent upon mining methods and premining overburden lithology. Overall, the permeability and porosity of the spoils within the tracts are expected to be greater than the original material. The reclaimed spoil aquifer could provide adequate water quantity for stock wells. Predicted drawdowns for the Anderson-Dietz; the D1, D1L, and D1U; and D2 and D3 aquifers are presented on **maps 4-2**, **4-3**, and **4-4**, respectively. The direct and indirect effects to groundwater resources resulting from the Proposed Action are expected to be moderate and short term on all tracts due to aquifer removal.

4.5.1.1.2 No Action Alternative

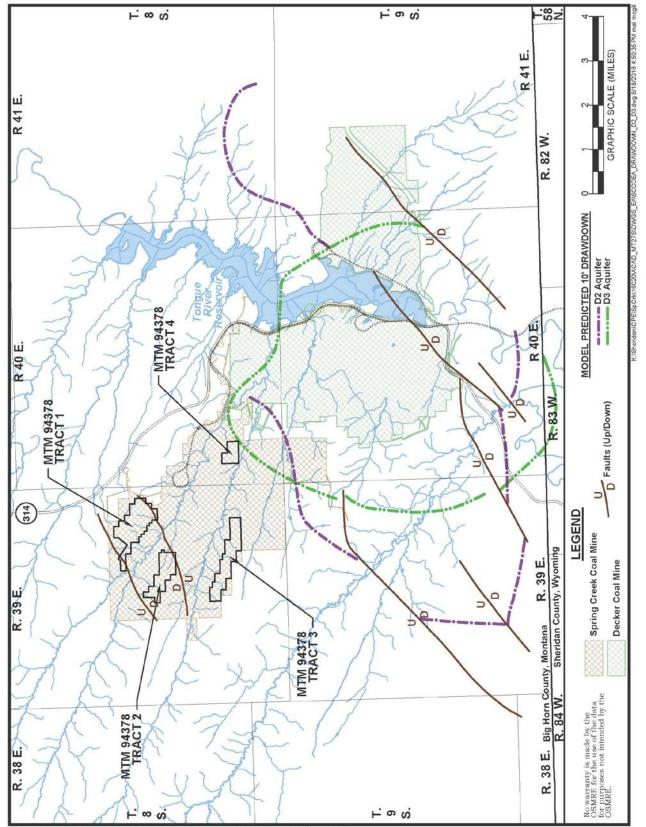
Under the No Action Alternative, SCC would terminate federal coal recovery operations within the boundaries of the MTM 94378 tracts in October 2016. SCC would proceed with reclamation of lands within the boundaries of the MTM 94378 tracts following an orderly shutdown process. The shutdown would require revisions to the MDEQ-approved SMP C1979012 and the BLM-approved R2P2 to modify the reclamation plan, maximum economic recovery conditions, and coal recovery plans for areas within the MTM 94378 tracts. The impacts to groundwater under the No Action Alternative would be similar to those under the Proposed Action but the extent of the groundwater aquifer removal would be reduced. Water-quality and quantity impacts to coal and shallower aquifers have already occurred in areas surrounding the mine as approved by SCC's Pearson Creek Amendment for SMP C1979012 and OSMRE's 2012 federal MPDD and implementation of the No Action Alternative would have negligible effect on reducing the extent of these impacts.



Map 4-2. Predicted Drawdown in the Anderson-Dietz Aquifer.



Map 4-3. Predicted 10-Foot Drawdown in the DI, DIL, and DIU Aquifers.



Map 4-4. Predicted 10-Foot Drawdown in the D2 and D3 Aquifers.

4.5.1.2 Cumulative Effects

The effects of removal of the coal and overburden aquifers and replacing them with backfilled overburden are the foremost groundwater concern regarding cumulative effects. Continued mining of the EA tracts would increase the cumulative size of the backfill area in the Tongue River drainage basin. The extent of water level drawdown in the coal and shallower aquifers in the area surrounding the mines also would be expected to increase slightly as a result of continued mining in the tracts and from dewatering the active mine pits. Where the effects of pumping from mines (e.g., Spring Creek, North, West and East Decker mines) overlap, additional water level declines result from concurrent operations.

4.5.1.3 Mitigation Measures

Montana State regulations require surface coal mine permittees to replace any domestic, agricultural, industrial, or any other legitimate use groundwater supplies if, as a result of mining, a supply is diminished, interrupted, or contaminated, to the extent of precluding use of the water. The Montana State regulations also require surface coal mine permittees to restore the essential hydrologic function of disturbed land surfaces. According to Montana Code Annotated (MCA) 82-4-203(30), proposed mining operations must be designed and conducted in a way to prevent material damage to the hydrologic balance outside the permit area (MCA 2015).

4.5.2 Surface Water

4.5.2.1 Direct and Indirect Effects

4.5.2.1.1 Proposed Action

Additional discussions regarding surface water can be found in sections 3.5.2 and 4.1.4 of the 2006 LBA EA. Additional discussions can be found in the Surface Water portion of the CHIA for the SCM, Application 00183 (MDEQ 2014b). Changes in surface runoff characteristics and sediment discharges would occur during mining on EA tracts because of the mining and reconstruction of drainage channels as mining progresses and because of the use of sediment control structures to manage discharges of surface water from the mine permit areas. According to Montana Code Annotated (MCA) 82-4-203(30), proposed mining operations must be designed and conducted in a way to prevent material damage to the hydrologic balance outside the permit area (MCA 2015). Because the EA tracts would be mined as extension of the existing SCM and because approximately 554.2 acres of the tracts have already been disturbed as approved by SCC's Pearson Creek Amendment for SMP C1979012 and OSMRE's 2012 federal MPDD, there would not be a significant increase in the size of the area that is disturbed at any given time. Reclamation would be ongoing and concurrent with mining. The direct and indirect effects to surface water would not be significantly different than those described in the 2006 LBA EA and are expected to be moderate and short term.

4.5.2.1.2 No Action Alternative

Under the No Action Alternative, SCC would terminate federal coal recovery operations within the boundaries of the MTM 94378 tracts in October 2016. SCC would proceed with reclamation of lands within the boundaries of the MTM 94378 tracts following an orderly shutdown process. The shutdown would require revisions to the MDEQ-approved SMP C1979012 and the BLM-approved R2P2 to modify the reclamation plan, maximum economic recovery conditions, and coal recovery plans for areas within the MTM 94378 tracts. The impacts to surface water under the

No Action Alternative would be similar to those under the Proposed Action but the extent of surface water feature removal would be reduced. Impacts to surface water features have already occurred within the tracts, as approved by SCC's Pearson Creek Amendment for SMP C1979012 and OSMRE's 2012 federal MPDD. Therefore, implementation of the No Action Alternative would have negligible effect on reducing the extent of these impacts.

4.5.2.2 Cumulative Effects

The cumulative impact area for potential surface water impacts includes proposed LOM disturbance areas for the SCM and Decker Mine within local drainage basins, and the adjacent Tongue River Reservoir area. Mining related impacts to surface water are expected to be measureable in the short term within and below mined area drainages, and would diminish with reclamation and distance downstream. Cumulative mining related impacts to surface water resources within and adjacent to the Spring Creek/Decker mine area are not expected to change significantly or to be measureable within the main reservoir body or the Tongue River below, largely due to the much larger drainage area and streamflows of the Tongue River (MDEQ 2014b).

4.5.2.3 Mitigation Measures

Montana State regulations require surface coal mine permittees to restore the essential hydrologic function of disturbed land surfaces. And, as stated above, proposed mining operations must be designed and conducted in a way to prevent material damage to the hydrologic balance outside the permit area (MCA 2015).

4.5.3 Water Rights

4.5.3.1 Direct and Indirect Effects

4.5.3.1.1 Proposed Action

Prior to energy development in the area, water appropriations (both groundwater and surface water) were typically for livestock use. Currently, mining companies hold the majority of the water rights in the vicinity of the EA project area. According to Montana Code Annotated (MCA) 82-4-203(30), proposed mining operations must be designed and conducted in a way to prevent material damage to the hydrologic balance outside the permit area (MCA 2015).

Monitoring wells are placed between mine operations and nearby private wells to monitor for water level and water quality changes to anticipate any downgradient impacts. Currently, CBNG production has exceeded the amount of drawdown predicted to result from mining. Therefore, potential impacts from mining to stock and domestic wells in the area have become largely irrelevant (MDEQ 2014b).

Numerous livestock water wells have been removed over the years to facilitate mining operations but no effects to domestic supplies have been reported. No material damage has been identified outside the permit boundaries of the SCM or Decker Mine and, based on hydrologic analysis, no material damage to water rights is anticipated (MDEQ 2014b).

In general, the proposed federal mining plan amendment would contribute to additional, more extensive mining disturbance that may impact groundwater and surface-water rights in the SCM area. As stated in section 3.2.1, current groundwater conditions have already changed in the SCM area as a result of CBNG development and ongoing mining operations at the Spring Creek and Decker mines. Therefore, the Proposed Action would not result in substantial declines in the groundwater availability, due to reduced groundwater quantity and quality, over what is currently

being experienced. In addition, only a slight reduction in streamflow downstream of the SCM during mining is expected because runoff is currently being controlled within the SCM as a result of mining unrelated to the Proposed Action and the Decker Coal Mine currently intercepts all remaining flows from Spring Creek and Pearson Creek. Therefore, impacts to groundwater or surface-water rights have already occurred from mining within the SCM and implementation of the Proposed Action would have negligible effect on increasing the extent of impacts.

4.5.3.1.2 No Action Alternative

Under the No Action Alternative, SCC would terminate federal coal recovery operations within the boundaries of the MTM 94378 tracts in October 2016. SCC would proceed with reclamation of lands within the boundaries of the MTM 94378 tracts, following an orderly shutdown process. The shutdown would require revisions to the MDEQ-approved SMP C1979012 and the BLM-approved R2P2 to modify the reclamation plan, maximum economic recovery conditions, and coal recovery plans for areas within the MTM 94378 tracts. The impacts to water rights under the No Action Alternative would be similar to those under the Proposed Action but the removal of groundwater and surface water supplies would be reduced. Impacts to water rights have already occurred in the tracts as approved by SCC's Pearson Creek Amendment for SMP C1979012 and OSMRE's 2012 federal MPDD and implementation of the No Action Alternative would have negligible effect on reducing the extent of these impacts.

4.5.3.2 Cumulative Effects

While the approval of the federal mining plan modification request would contribute to additional, more extensive mining disturbance in the SCM and Decker Mine areas, there would be minor additional cumulative water rights impacts because groundwater systems have already been affected by CBNG removal and ongoing mining and because runoff is currently being controlled in within the SCM and the Decker Coal Mine currently intercepts all remaining flows from Spring Creek and Pearson Creek.

4.5.3.3 Mitigation Measures

Montana State regulations require surface coal mine permittees to replace any domestic, agricultural, industrial, or any other legitimate use groundwater supplies if such supplies are diminished, interrupted, or contaminated, to the extent of precluding use of the water as a result of mining. The regulations also require restoration of the essential hydrologic function of disturbed land surfaces.

4.6 Alluvial Valley Floors

4.6.1 Direct and Indirect Effects

4.6.1.1 Proposed Action

The direct and indirect effects to alluvial valley floors (AVF) would not be significantly different than those described in the 2006 LBA EA. No AVFs have been delineated within the tracts so there would be no direct or indirect effects to AVFs from the Proposed Action.

4.6.1.2 No Action Alternative

Because no AVFs have been delineated within the tracts, impacts to alluvial valley floors in the area under the No Action Alternative would remain as described in **section 4.6.1.1**.

4.6.2 Cumulative Effects

The cumulative effects to AVFs would not be significantly different than those described in the 2006 LBA EA. One AVF has been delineated within the SCM permit boundary but it has been designated as insignificant to agriculture and is therefore not prohibited from mining. Much of this AVF has already been disturbed, as approved by SCC's Pearson Creek Amendment for SMP C1979012 and OSMRE's 2012 federal MPDD. No other AVFs have been delineated along the Spring Creek drainage system, above or below the SCM. A Hydrologic Restoration Plan has been developed that provides erosionally stable channels and floodplains following reclamation and plan calls for the restoration of the essential hydrologic functions, prevention of material damage, and re-establishment of the premining land usage of the hydrologic system of the South Fork Spring Creek.

4.6.3 Mitigation Measures

No mitigation measures would be necessary for AVFs.

4.7 Wetlands (Aquatic Resources)

4.7.1 Direct and Indirect Effects

4.7.1.1 Proposed Action

No wetlands (aquatic resources, including jurisdictional wetlands) are present within the tracts so there would be no direct or indirect effects to wetlands from the Proposed Action.

4.7.1.2 No Action Alternative

No wetlands (including jurisdictional wetlands) have been delineated within the tracts so there would be no direct or indirect effects to wetlands from the No Action Alternative.

4.7.2 Cumulative Effects:

Wetlands should not be significantly affected as a result of mining the proposed tracts. Two delineated jurisdictional wetlands occur within the SCM permit boundary. No jurisdictional wetlands would be disturbed if the federal mining plan modification is approved. Wetlands disturbance within the SCM permit boundary are under the jurisdiction of the U.S. Army Corps of Engineers.

4.7.3 Mitigation Measures

No mitigation measures would be necessary for wetlands (aquatic resources).

4.8 Soil

4.8.1 Direct and Indirect Effects

4.8.1.1 Proposed Action

The direct and indirect effects to soils would not be significantly different than those described in the 2006 LBA EA. Soils of the tracts would be altered under the Proposed Action. Approximately 554.2 acres within the four tracts have been disturbed as approved by SCC's Pearson Creek Amendment for SMP C1979012 and OSMRE's 2012 federal MPDD.

4.8.1.2 No Action Alternative

Under the No Action Alternative, SCC would terminate federal coal recovery operations within the boundaries of the MTM 94378 tracts in October 2016. However, approximately 554.2 acres within the four tracts have been disturbed, as approved by SCC's Pearson Creek Amendment for SMP C1979012 and OSMRE's 2012 federal MPDD. Impacts to the soils have resulted from current mining activity. Therefore, under this alternative, impacts to soils in the area would remain as described in **section 4.8.1.1**, but to a lesser extent.

4.8.2 Cumulative Effects

Following reclamation, the replaced topsoil should support a stable and productive native vegetation community adequate in quantity and quality to support planned post-mining land uses (i.e., rangeland and wildlife habitat). Areas within active mines are progressively disturbed. Likewise, these areas would be progressively reclaimed by planting appropriate vegetation species to restore soil productivity and prevent soil erosion. The cumulative effects related to soils would be moderate and short term.

4.8.3 Mitigation Measures

No mitigation measures would be necessary for soils resources.

4.9 Vegetation

4.9.1 Direct and Indirect Effects

4.9.1.1 Proposed Action

The direct and indirect effects to vegetation would not be significantly different than those described in the 2006 LBA EA. Short-term impacts associated with the removal of vegetation from the EA tracts would include increased soil erosion and habitat loss for wildlife and livestock. Potential long-term impacts on reclaimed lands include loss of habitat or loss of habitat carrying capacity for some wildlife species as a result of reduced plant species diversity or plant density, particularly big sagebrush. However, livestock and grassland-dependent wildlife species would benefit from the increased grass cover and production.

Reclamation of disturbed lands with the SCM permit boundary is performed according to MDEQ regulatory standards (ARM 17.24.3). Reclamation would occur contemporaneously with mining on adjacent lands, i.e., reclamation would begin once an area is mined. In an effort to approximate premining conditions, SCC would plan to reestablish vegetation types during the reclamation operation that are similar to the premine types. Reestablished vegetation would be dominated by species mandated in the reclamation seed mixtures (to be approved by MDEQ). The reclamation plan for the SCM includes steps to control invasion by weedy (invasive nonnative) plant species. Approximately 554.2 acres within the four tracts have been disturbed as approved by SCC's Pearson Creek Amendment for SMP C1979012 and OSMRE's 2012 federal MPDD. The direct and indirect effects related to the Proposed Action on vegetation would be moderate and short term.

4.9.1.2 No Action Alternative

Under the No Action Alternative, SCC would terminate federal coal recovery operations within the boundaries of the MTM 94378 tracts in October 2016. However, approximately 554.2 acres within the four tracts have been disturbed, as approved by SCC's Pearson Creek Amendment for

SMP C1979012 and OSMRE's 2012 federal MPDD. Therefore, under this alternative, impacts to vegetation in the area would remain as described in **section 4.9.1.1**, but to a lesser extent.

4.9.2 Cumulative Effects

The overall contribution to cumulative impacts to vegetation under Proposed Action would be minor due to the localized effects and the improved productivity on mined lands that have been reclaimed.

4.9.3 Mitigation Measures

No mitigation measures would be necessary for vegetation resources.

4.10 Wildlife

If the MLA mining plan modification for the SCM is approved to include recovering coal within the EA tracts, disturbance would continue on the EA tracts. Mining would be extended by approximately 4.7 years at the SCM. Impacts to wildlife that would be caused by mining the tract have been addressed by the MFWP and the MDEQ when the mining and reclamation permits were amended to include the tracts.

Mining directly and indirectly impacts local wildlife populations. These impacts are both short term (until successful reclamation is achieved) and long term (persisting beyond successful completion of reclamation). The direct impacts of surface coal mining on wildlife occur during mining and are therefore short-term. They include road kills by mine-related traffic, restrictions on wildlife movement created by fences, spoil piles, and pits, and displacement of wildlife from active mining areas. Displaced animals may find equally suitable habitat that is not occupied by other animals, occupy suitable habitat that is already being used by other individuals, or occupy poorer quality habitat than that from which they were displaced. In the second and third situations, the animals may suffer from increased competition with other animals and are less likely to survive and reproduce. If the 2012 federal mining plan modification is approved, the moderate impacts to wildlife related to mine operations would be extended by approximately 4.7 years.

The indirect impacts are longer term. After the tracts are mined and reclaimed, alterations in the topography and vegetative cover and diversity, particularly the reduction in sagebrush density, would cause a decrease in carrying capacity for some species. Sagebrush would gradually become reestablished on the reclaimed land, but the topographic changes would be permanent. Microhabitats may be reduced on reclaimed land due to flatter topography, less diverse vegetative cover, and reduction in sagebrush density.

The environmental consequences related to mining the EA tracts for other mammals; upland game birds (excluding the GRSG); other birds; and amphibians, reptiles, and aquatic species are not significantly different than those presented in 2006 LBA EA and are not presented herein. Updated discussions for big game, raptors, GRSG, T&E species, and other species of special interest are included below.

4.10.1 Big Game

4.10.1.1 Direct and Indirect Effects

4.10.1.1.1 Proposed Action

Under the Proposed Action, big game would be displaced from portions of the tracts to adjacent ranges during mining. Mule deer would be most affected as the tracts contains good quality habitat. Pronghorn would not be substantially impacted, because they are scattered throughout the site, and there is suitable habitat available in adjacent areas. White-tailed deer would not be affected, as they have not been observed on the tracts. Big game displacement would be incremental, occurring over several years and allowing for gradual changes in distribution patterns. Big game residing in the adjacent areas could be impacted by increased competition with displaced animals. Noise, dust, and associated human presence would cause some localized avoidance of foraging areas adjacent to mining activities. However, big game species have continued to occupy areas adjacent to and within active mine operations at the SCM, suggesting that some animals may become habituated to such disturbances.

Approximately 767 acres within the EA tracts have been designated as high value winter range for big game and the remaining portions have been designated as moderate winter range (MFWP 2016). Approximately 378 acres of the high value winter range and 176 acres of the moderate value winter range have already been disturbed as approved by SCC's approved mining and reclamation activities. SCM would be required to reclaim disturbed habitats within the area back to wildlife habitat, as outlined in the reclamation requirements of revised state and federal mine permits. After mining and reclamation, alterations in the topography and vegetative cover, particularly the reduction in sagebrush density and loss of trees, would cause a decrease in carrying capacity and diversity on the tracts. Sagebrush and trees would gradually become re-established on the reclaimed land, but the topographic changes would be permanent.

General reclamation practices for establishing or enhancing post-mine wildlife habitat at the SCM are described in the Reclamation Plan (Section 17.24.313) of SMP C1979012. SCC also has developed a separate Habitat Recovery and Replacement Plan (HRRP) for the GRSG, which is a species of particular interest in the region. Because there is overlap between the big game winter range and the GRSG habitat areas, the reclamation of any GRSG habitat outlined the specific HRRP would fulfill the reclamation requirements for mule deer and pronghorn and would provide quality habitat for both big game and grouse that might be impacted by the Proposed Action. The direct and indirect effects related to the Proposed Action on big game would be moderate and short term.

4.10.1.1.2 No Action Alternative

Under the No Action Alternative, SCC would terminate federal coal recovery operations within the boundaries of the MTM 94378 tracts in October 2016. However, approximately 554.2 acres within the four tracts have been disturbed, as approved by SCC's Pearson Creek Amendment for SMP C1979012 and OSMRE's 2012 federal MPDD. Impacts to the big game species have resulted from current mining activity. Therefore, under this alternative, impacts to big game in the area would remain as described in **section 4.10.1.1.1**, but to a lesser extent.

4.10.1.2 Cumulative Impacts

The regional Environmental Impact Statement (EIS) that covered the northern PRB (BLM 1984) predicted that large-scale surface coal mining could potentially result in significant cumulative impacts to big game due to habitat loss; restrictions in seasonal and daily movement caused by railroads, access roads, and mining operations; poaching; urban development; range overuse; possible lack of water sources; increased road kills; and crop depredation. No severe mine-caused mortalities have occurred and no long-lasting impacts on big game species have been noted on the SCM. MFVVP-designated high and moderate value winter range occurs in the area. The cumulative effects on regional big game population would be moderate and short term.

4.10.1.3 Mitigation Measures

No mitigation measures specific to big game are necessary. General reclamation practices for establishing or enhancing post-mine wildlife habitat at the SCM described in the Reclamation Plan (Section 17.24.313) of SMP C1979012 are in place. SCC also has developed a separate HRRP for the GRSG, which would provide quality habitat for big game.

4.10.2 Raptors

4.10.2.1 Direct and Indirect Effects

4.10.2.1.1 Proposed Action

Three intact raptor nests are located within the EA tract boundaries. One of the nests (RTH2c) is located in an active highwall within Tract 3 in 2015, producing three young.

SCC has approved plans and procedures in place to minimize impacts to nesting raptors and ensure proper reclamation techniques are implemented to enhance habitat in the post-mine landscape for both raptors and their primary prey species. Inactive, non-eagle raptor nests may be removed from areas likely to be impacted in potential disturbance areas to discourage nesting of raptors and other migratory birds, in accordance with USFWS guidance provided in the *Migratory Bird Permit Memorandum* (USFWS 2003). Decisions as to whether nest removal or relocation is the most appropriate approach would be based on the long-term history of the nest site including historic and recent raptor use; presence/absence, location, and potential vulnerability of alternate nests within the territory; number, proximity, and/or orientation of conspecific territories; historical use of artificial nest structures, if any; timing, duration (e.g., continuous and ongoing or short-term); proximity, and visibility of potentially disturbing mine activities; and other pertinent factors. In addition, SCC conducts annual surveys at multiple prairie falcon nest sites throughout the monitoring area and on neighboring lands as part of required and/or voluntary monitoring for this species.

Based on the limited number of nesting raptors within the tracts (only one known active red-tailed hawk pair) and the SCC's approved plans and procedures in place to reduce impacts to raptors, the direct and indirect effects related to the Proposed Action on site-specific raptors would be moderate and short term.

4.10.2.1.2 No Action Alternative

Under the No Action Alternative, SCC would terminate federal coal recovery operations within the boundaries of the MTM 94378 tracts in October 2016. However, approximately 554.2 acres within the four tracts have been disturbed, as approved by SCC's Pearson Creek Amendment for

SMP C1979012 and OSMRE's 2012 federal MPDD. Impacts to the raptors have resulted from current mining activity. Therefore, under this alternative, impacts to raptors in the area would remain as described in **section 4.10.2.1.1**, but to a lesser extent.

4.10.2.2 Cumulative Impacts

Cumulative impacts to most wildlife would increase as additional habitat is disturbed by mining and other activities. These impacts would be moderate but would improve as land is reclaimed. Approved mine permits include regulations specifying mitigation measures for wildlife, including minimization of disturbance, reclamation of habitats and raptor-safe power line construction. The measures specified in mining permits and enforced by MDEQ ensure compliance with the Migratory Bird Treaty Act, the Bald and Golden Eagle Protection Act, and the ESA, thereby ensuring regional impacts to those protected wildlife species would be minor.

4.10.2.3 Mitigation Measures

No mitigation measures specific to raptors are necessary. General reclamation practices for establishing or enhancing post-mine wildlife habitat at the SCM described in the Reclamation Plan (Section 17.24.313) of SMP C1979012 are in place. SCC also has developed plans and procedures to minimize impacts to nesting raptors and ensure proper reclamation techniques are implemented to enhance habitat in the post-mine landscape for raptors and their primary prey species.

4.10.3 Greater Sage-Grouse (GRSG)

4.10.3.1 Direct and Indirect Effects

4.10.3.1.1 Proposed Action

The SCM annual monitoring area includes five confirmed active lek sites, two confirmed inactive leks, one unconfirmed site, and one confirmed extirpated (mined through) lek. Long-term results from annual lek monitoring suggest that GRSG populations in the SCM annual monitoring area are cyclic, with periodic peaks and declines (SCC 2016b). These data suggest that the SCM area may only support larger groups of GRSG when regional populations are especially high (SCC 2016b).

To date, only the Upper Divide lek has been identified within the SCM permit area. It was eclipsed by mining operations in the early to mid-1980s. No other known GRSG leks would be physically disturbed by mine operations under the current SMP C1979012 LOM plan. The nearest active GRSG lek (Pasture Lek) is approximately 0.67 miles from Tract 3 (map 3-7). Approximately 3,013 non-contiguous acres in GRSG core area PRB-2 are within the current permit area (SCC 2016b). Approved LOM disturbance would affect up to 1,395 of those acres.

SMP C1979012 currently contains multiple monitoring and protection plans that include numerous specific measures for GRSG and their habitats, including those mentioned above. The MDEQ has strict bonding, reclamation, and bond-release requirements for all surface coal mines in Montana, including detailed reclamation plans and post-reclamation monitoring requirements that extend 10 years or more to ensure that all reclamation standards have successfully been met prior to full bond release. SCC's development and implementation of a detailed HRRP for GRSG at the mine and its voluntary participation (through CPE) in the Thunder Basin Grasslands Prairie Ecosystem Association (TBGPEA) is intended to offset potential impacts to GRSG due to mine-related activities. TBGPEA works in collaboration and cooperation with a variety of government and non-government entities, as well as with experts in academia and members of the private sector

to protect and enhance existing habitat for species of concern within the sagebrush steppe and the short-grass prairie ecotypes (TBGPEA 2016).

Potential impacts to GRSG would likely be limited primarily to indirect influences resulting from habitat disturbance, though loss of individual birds may occur at times. Ongoing SCM operations may adversely impact individual GRSG but are not likely to result in a loss of population viability in the wildlife monitoring area or cause a trend toward federal listing. The use of appropriate timing and spatial buffers, timely implementation of reclamation, and application of targeted conservation measures in suitable habitats both on- and off-property throughout the region are expected to sufficiently reduce overall impacts to maintain a viable population within the area. The direct and indirect effects related to the Proposed Action on GRSG would be moderate and short term.

According to Executive Order No. 12-2015, existing land uses and activities (including those authorized by existing permit but not yet conducted) would be recognized and respected by state agencies, and those uses and activities that exist at the time the Program becomes effective would not be managed under the stipulations of the Montana Sage Grouse Conservation Strategy. Because the tracts evaluated under the Proposed Action are entirely within the SCM's currently approved SMP C1979012 permit boundary, these activities would not be managed according to the executive order. However, as stated above, SCC has developed and implemented a detailed HRRP for GRSG at the mine and its voluntary participation in the TBGPEA to offset potential impacts to GRSG due to mine-related activities.

4.10.3.1.2 No Action Alternative

Under the No Action Alternative, SCC would terminate federal coal recovery operations within the boundaries of the MTM 94378 tracts in October 2016. However, approximately 554.2 acres within the four tracts have been disturbed, as approved by SCC's Pearson Creek Amendment for SMP C1979012 and OSMRE's 2012 federal MPDD. Impacts to the GRSG have resulted from current mining activity. Therefore, under this alternative, impacts to GRSG in the area would remain as described in **section 4.10.3.1**, but to a lesser extent.

4.10.3.2 Cumulative Impacts

A conservation strategy was developed in collaboration with the USFWS, other state and federal agencies, and many other stakeholders in the region that would benefit numerous special interest species, including GRSG. SCC would implement a variety of conservation measures both on and off-property, with special emphases in habitats identified as Conservation Priority Areas (e.g., GRSG core areas, occupied short-grass prairie habitats, etc.) throughout the coverage area. These voluntary measures include a wide variety of land management actions that are designed to avoid or minimize impacts, and to restore, enhance, and/or maintain habitat benefiting one or more of the targeted species, including GRSG. Given these factors, ongoing cumulative energy development may adversely impact individual GRSG but are not likely to result in a loss of population viability in the wildlife monitoring area or cause a trend toward federal listing. The cumulative effects related to the Proposed Action on GRSG regional GRSG populations would be moderate and short term.

4.10.3.3 Mitigation Measures

SCC has developed and implemented a detailed HRRP for sage-grouse at the mine and its voluntary participation in a large-scale conservation strategy highlighting sagebrush-steppe species across the

region further offset potential impacts to sage-grouse due to mine-related activities. The plan is included in Section 17.24.312 of SMP C1979012 (SCC 2014). The HRRP consist of the following five parts:

- I. A habitat analysis of the permit areas.
- 2. A detailed description of the methods selected by the lessee to recover, replace or mitigate habitat loss, together with a comparative analysis of alternate methods which were considered and rejected by the lessee and the rationale for the decision to select the proposed methods.
- 3. A timetable specifying that which will be required to accomplish the habitat recovery or replacement plan and showing how this timetable relates to the overall mining plan.
- 4. An evaluation of the final plan by the BLM, in consultation with the State of Montana.
- 5. In the development of this plan, direct liaison with the State of Montana is essential.

Through CPE's membership, SCC also is a voluntary participant in the TBGPEA. The focus if the association is to

- work in collaboration and cooperation with a variety of government and nongovernment entities, as well as with experts in academia and members of the private sector,
- 2. develop and implement a strategy of adaptive management that is informed by and responsive to current conditions and the results of previously implemented conservation efforts,
- 3. conduct extensive vegetation monitoring and targeted wildlife monitoring to support and enable adaptive management, and
- 4. work with the U.S. Fish and Wildlife Service to implement an incentives based conservation strategy to protect eight species of concern that inhabit the sagebrush steppe and short-grass prairie of northeastern Wyoming.

4.10.4 Threatened, Endangered, and Candidate Species and Other Species of Special Interest

4.10.4.1 Direct and Indirect Effects

4.10.4.1.1 Proposed Action

The current USFWS list of T&E species that may occur in Big Horn County, Montana includes the black-footed ferret (USFWS 2016). The black-footed ferret is listed as endangered for the SCM area. Based on information in the USFWS's (2013) recent update to the *Black-footed Ferret Recovery Plan*, the SCM is not located near an active or potential reintroduction area for this species. Because black-footed ferrets have not been documented in the area, there would be no effect to black-footed ferrets as a result of the Proposed Action.

For the purposes of this discussion, other species of special interest include federal Birds of Conservation Concern and Montana Species of Greatest Conservation Need. Appendix C lists the vertebrate species of special interest, summarizes their habitat requirements, and indicates if they have been observed on or within 1.0 mile of the SCM permit area during long-term annual monitoring conducted for the SCM. The 2008 (most current available) list of Birds of Conservation Concern for BCR 17 contains 28 species. Several of the species in BCR17 have been documented at least once within the SCM wildlife monitoring area over time, though nearly half of those

observations occurred with varying degrees of infrequency. The most abundant species recorded over time consisted of common raptors and passerine species known to nest in the survey area. Twenty-three Montana Species of Greatest Conservation Need have been documented in or within 1.0 mile of the SCM permit area, from 1994 through 2015. Most of these species would be temporarily displaced but current reclamation practices in-place at the SCM would promote the return of these species once reclamation has been completed. The direct and indirect effects related to the Proposed Action on species of special interest would be moderate and short term.

4.10.4.1.2 No Action Alternative

Under the No Action Alternative, SCC would terminate federal coal recovery operations within the boundaries of the MTM 94378 tracts in October 2016. However, approximately 554.2 acres within the four tracts have been disturbed, as approved by SCC's Pearson Creek Amendment for SMP C1979012 and OSMRE's 2012 federal MPDD. Indirect impacts to T&E species or other species of special interest have resulted from current mining activity. Therefore, under this alternative, impacts to T&E species and other species of special interest in the area would remain as described in **section 4.10.4.1**, but to a lesser extent.

4.10.4.2 Cumulative Impacts

The cumulative impacts to T&E species and other species of special interest would be similar to the direct and indirect impacts, discussed above.

4.10.4.3 Mitigation Measures

No mitigation measures specific to T&E species and other species of special interest are necessary. General reclamation practices for establishing or enhancing post-mine wildlife habitat at the SCM described in the Reclamation Plan (Section 17.24.313) of SMP C1979012 are in place. SCC has also implemented of a mitigation plan specific to the potential disturbance of an existing prairie falcon eyrie.

4.11 Ownership and Use of Land

4.11.1 Direct and Indirect Effects

4.11.1.1 Proposed Action

Additional discussions regarding ownership and use of the land can be found in sections 3.11 and 4.1.10 of the 2006 LBA EA. Surface ownership in the area includes BLM and private lands and the proposed coal removal area is managed by the BLM and SCC. The major adverse environmental consequences of mining the proposed tracts on land use would be reduction of livestock grazing, loss of wildlife habitat, and curtailment of other mineral development on about 1,224 additional acres during active mining. Disturbance has already taken place on approximately 554 acres. Wildlife (particularly big game) use would be displaced while the tracts are being mined and reclaimed. Livestock grazing has already been prohibited due to the tracts being inside the permit boundary and adjacent to active mine areas. Hunting on the tracts is currently not allowed because they are within the mine permit boundary and would continue to be disallowed during mining and reclamation. Following reclamation, the land would be suitable for grazing and wildlife uses, which are the historic land uses. The direct and indirect effects related to the ownership and use of the land would be moderate and short term.

4.11.1.2 No Action Alternative

Under the No Action Alternative, SCC would terminate federal coal recovery operations within the boundaries of the MTM 94378 tracts in October 2016. However, approximately 554.2 acres within the four tracts have been disturbed, as approved by SCC's Pearson Creek Amendment for SMP C1979012 and OSMRE's 2012 federal MPDD. Indirect impacts to ownership and use of the land have resulted from current mining activity. Therefore, under this alternative, ownership and use of the land in the area would remain as described in **section 4.11.1.1**, but to a lesser extent.

4.11.2 Cumulative Impacts

The cumulative impacts on ownership and use of the land would be similar to the direct and indirect impacts, discussed above and to the cumulative impacts discussed in section 4.1.10 of the 2006 LBA EA.

4.11.3 Mitigation Measures

No mitigation measures specific to ownership and use of the land are necessary.

4.12 Cultural Resources

4.12.1 Direct and Indirect Effects

4.12.1.1 Proposed Action

Additional discussions regarding cultural resources can be found in sections 3.12 and 4.1.11 of the 2006 LBA EA. All four tracts have been subjected to Class III cultural resource inventories. Two sites within the Proposed Action tracts (24BH1737 and 24BH1748) are classified as NRHP eligible sites that would require mitigation prior to disturbance. Data recovery plans are in place that are designed to mitigate the loss of archaeological resources in the mine operations area by expanding archaeological knowledge about this region. The data recovery plans are in compliance with SCC's Memorandum of Agreement for cultural resources, which contains provisions for incidental cultural discoveries (MDEQ 2001). Mitigation has been completed for site 24BH1737, as approved by MDEQ and the Montana State Historic Preservation Office (SHPO) (MDEQ 2012) and the site has been disturbed. Site 24BH1748 was tested in 2015. A mitigation plan for site 24BH1748 will be developed with consultation from MDEQ and SHPO. Site 24BH1748 will be mitigated prior to surface disturbance. The direct and indirect effects on cultural resource from the Proposed Action would be negligible but long term.

4.12.1.2 No Action Alternative

Under the No Action Alternative, SCC would terminate federal coal recovery operations within the boundaries of the MTM 94378 tracts in October 2016. While sites 24BH1737 and 24BH1748 would not be disturbed, disturbance to minor cultural resources sites would continue due mine related activity authorized under a revised state mine permit and federal mining plan. The direct and indirect effects on cultural resource from the No Action Alternative would be negligible but long term.

4.12.2 Cumulative Impacts

The individual evaluation of cultural resource sites in the SCC study area suggests that through avoidance of sensitive site types and mitigation through data recovery for all unavoidable disturbance to NRHP eligible sites, the cumulative effects to cultural resources have been minor. The cumulative impacts on cultural resource would be negligible but long term.

4.12.3 Mitigation Measures

Mitigation would be required for the loss of the two NRHP eligible sites. SCC's cultural resources Memorandum of Agreement is in place to guide mitigation of incidental cultural discoveries that might be encountered during mining.

4.12.4 Unanticipated Discoveries

If a previously unidentified cultural resource is discovered in the Project Area, SCC would take measures to protect the find locality and provide written notice to the MDEQ and the OSMRE within 48 hours of the discovery. A Montana-permitted archaeologist meeting the Secretary of the Interior's Professional Qualification Standards would, as soon as possible, evaluate the discovery, make a recommendation as to the NRHP eligibility of the resource, and provide written notice to the MDEQ and the OSMRE within 48 hours. The MDEQ and OSMRE would then consult with the Tribal Historic Preservation Office (THPO), SHPO, and the BLM (for federally managed sites) on the NRHP eligibility determination(s) and develop appropriate measures necessary to mitigate any adverse effects through the development of a treatment plan.

Should the discovery involve a burial or a resource thought to have potential religious and cultural significance, the tribe(s) with an interest would be notified and consulted as appropriate. When agreement is reached among all of the involved parties, the appropriate mitigation, if necessary, would be implemented. The tribes, OSMRE, MDEQ, SHPO, and the surface landowner must agree to any proposed treatment measures.

4.13 Visual Resources

4.13.1 Direct and Indirect Effects

4.13.1.1 Proposed Action

Additional discussions regarding visual resources can be found in sections 3.13 and 4.1.12 of the 2006 LBA EA. No visual resources have been identified on or near the tracts that are unique to these tract, as compared to the surrounding area. The mining operations would affect landscapes classified as Visual Resource Management (VRM) Class III by BLM. The objective of this class is to partially retain the existing character of the landscape. Reclaimed terrain would be almost indistinguishable from the surrounding undisturbed terrain. Slopes might appear smoother (less intricately dissected) than the surrounding undisturbed terrain, and sagebrush and trees would not be as abundant for several years; however, within a few years after reclamation, the mined land would not be distinguishable from the surrounding undisturbed terrain except by someone very familiar with landforms and vegetation. The direct and indirect effects related to the visual resources would be moderate and short term.

4.13.1.2 No Action Alternative

Under the No Action Alternative, SCC would terminate federal coal recovery operations within the boundaries of the MTM 94378 tracts in October 2016. However, approximately 554.2 acres within the four tracts have been disturbed, as approved by SCC's Pearson Creek Amendment for SMP C1979012 and OSMRE's 2012 federal MPDD. Indirect impacts to visual resources have resulted from current mining activity. Therefore, under this alternative, visual resources in the area would remain as described in **section 4.13.1.1**, but to a lesser extent.

4.13.2 Cumulative Impacts

A principal visual impact in this area is the visibility of mine pits and facility areas. People most likely to see these facilities would either be local residents, those passing through the area, those visiting it on mine related business, and recreationists on the Tongue River Reservoir. Pits and mine support facilities are generally not visible from more than a few miles away, but coal loading facilities and draglines can be seen from farther away. Due to the distance between mining operations, cumulative overlap of mining-related visual impacts is not likely. One public road (FAS 314), a railroad, and a power line also affect visual classification of the proposed tracts. After mining, the reclaimed slopes might appear somewhat smoother than pre-mining slopes and there would be fewer gullies, bluffs, and rock outcrops than at present. Even so, the landscape of the reclaimed mine areas would be separated by areas where the topography is not disturbed. The cumulative effects related to the visual resources would be moderate and short term.

4.13.3 Mitigation Measures

No mitigation measures specific to visual resources are necessary.

4.14 Noise

4.14.1 Direct and Indirect Effects

4.14.1.1 Proposed Action

Additional discussions regarding noise can be found in sections 3.14 and 4.1.13 of the 2006 LBA EA. Surface activities associated with the Proposed Action would continue to generate noise for approximately 4.7 years in a manner comparable to the existing condition.

CPE has developed internal criteria on off-site noise acceptable for the protection of the local community and has established a 65 Adjusted decibels (dBa) threshold for noise. Modeling conducted for SCC indicates that this threshold would be exceeded at points less than 4,800 feet from the pit boundary.

The nearest residence is approximately 3,250 feet from Tract I and FAS 314 is within 3,870 feet of Tract I. The nearest recreational opportunity is at the Tongue River Reservoir, approximately 15,000 feet from the proposed tracts. SCC would establish a 4,800-foot monitoring buffer around nearby residences. SCC would internally re-model the noise acceptability when mining activity encroaches on this 4,800-foot buffer. Recreationists on the Tongue River Reservoir should not experience higher ambient noise levels than the occupants of the nearest residence. Motorists traveling on FAS 314 should not experience excessive noise. Direct and indirect effects related to noise would be significant in the immediate vicinity of the tracts from equipment and mining activity but would moderate rapidly due to the reduction effect related to distance. Direct and Indirect effects to people using FAS 314 and recreationalists using the Tongue River Reservoir from mining in the tracts would be minor.

4.14.1.2 No Action Alternative

Under the No Action Alternative, SCC would terminate federal coal recovery operations within the boundaries of the MTM 94378 tracts in October 2016. However, approximately 554.2 acres within the four tracts have been disturbed, as approved by SCC's Pearson Creek Amendment for SMP C1979012 and OSMRE's 2012 federal MPDD. Indirect noise impacts have resulted from

current mining activity. Therefore, under this alternative, noise impacts in the area would remain as described in **section 4.14.1.1**, but for a shorter duration.

4.14.2 Cumulative Impacts

Existing land uses within the Spring Creek area (e.g., mining, livestock grazing, transportation, and recreation) contribute to noise levels, but wind is generally the primary noise source. Mining in the area increases the number of noise-producing facilities within the area and may augment the level of impacts to other resources (e.g., increased exposure of wildlife to noise impact, increased noise impacts to local residents and recreational users). Mining-related noise is generally masked by the wind at short distances, so cumulative overlap of noise impacts between the SCM and the Decker Mine is not likely.

Recreational users, local residents and grazing lessees using lands surrounding active mining areas do hear mining-related noise, but this has not been reported to cause a substantial impact. Wildlife in the immediate vicinity of mining may be adversely affected by noise; however, observations at the SCM indicate that wildlife generally adapt to noise conditions associated with active coal mining. The cumulative impacts related to noise as discerned by the public would be moderate but short term.

4.14.3 Mitigation Measures

No mitigation measures specific to noise impacts are necessary.

4.15 Transportation Facilities

4.15.1 Direct and Indirect Effects

4.15.1.1 Proposed Action

Additional discussions regarding transportation facilities can be found in sections 3.15 and 4.1.14 of the 2006 LBA EA. Major roads and railroads are presented on **map 1-1**. Existing transportation facilities, including roads, railroads and overhead electrical transmission lines, would continue to be used under the Proposed Action. Most of the coal mined at the SCM is transported by rail with a relatively small amount transported by truck as result of retail coal sales. Based on an estimated annual production rate of 18 Mt of coal and an estimated 15,470 tons of coal per train, the Proposed Action would result in 1,164 train trips per year (one way). Employees and vendors travel Wyoming 338/Montana FAS 314 to access the mine. According to information obtained from the Wyoming Department of Transportation (WYDOT), the 2014 average 24-hour traffic count on Wyoming 338 at a location approximately 4 miles south of the Montana/Wyoming border, was 825 vehicles (WYDOT 2016). No new facilities would be required to support the Proposed Action. Mining the proposed tracts would not increase the current level of impact on FAS 314.

The continuation of mining on tracts analyzed in this EA would extend the time period over which SCC would produce coal, which would extend the period of time coal would be transported from the mine. The Proposed Action would have no direct and indirect effects on transportation.

4.15.1.2 No Action Alternative

Under the No Action Alternative, SCC would terminate federal coal recovery operations within the boundaries of the MTM 94378 tracts in October 2016. However, approximately 554.2 acres within the four tracts have been disturbed, as approved by SCC's Pearson Creek Amendment for

SMP C1979012 and OSMRE's 2012 federal MPDD. Indirect impacts on transportation have resulted from current mining activity. Therefore, under this alternative, transportation impacts in the area would remain as described in **section 4.15.1.1**, but to a lesser extent.

4.15.2 Cumulative Impacts

Cumulative impacts to transportation are related to coal production levels. If coal production levels increase, cumulative impacts to transportation would increase. Highway traffic accidents and delays at grade crossings could result from train traffic. The transportation facilities at the SCM and Decker Mine are already in place, and coal production and employment levels would not change with the Proposed Action. The Proposed Action would extend the duration of mining by approximately 4.7 years at the SCM, and thus the length of employment and associated transportation utilization would be extended. The cumulative impacts related to transportation would be minor and short term.

4.15.3 Mitigation Measures

No mitigation measures specific to transportation are necessary.

4.16 Hazardous and Solid Waste

4.16.1 Direct and Indirect Effects

4.16.1.1 Proposed Action

Additional discussions regarding hazardous and solid wastes can be found in sections 3.16 and 4.1.15 of the 2006 LBA EA. Wastes classified as non-hazardous, hazardous, and universal are generated during mining operations at the SCM. The SCM closed the onsite solid waste landfill in 2015. As a result, non-hazardous solid waste is shipped to the municipal landfill in Hardin, Montana. The only wastes disposed of onsite are wastes such as abandoned mining machinery, non-greasy wood, used tires, concrete, and other items permitted under the mine's existing MDEQ permit to mine. The SCM generates some non-hazardous liquids including used oil, used grease, used antifreeze, and spent non-hazardous solvents. The used oil, paper, cardboard, plastic bottles, aluminum cans, and scrap steel are shipped off-site for recycling. The SCM also generates some hazardous wastes including flammable liquids and other combustible materials determined to be hazardous by the EPA under the Resource Conservation and Recovery Act. Hazardous waste and non-hazardous used grease and used antifreeze are incinerated for energy recovery at an off-site EPA-permitted facility. The SCM also generates universal wastes including used batteries, electronic waste, and used light bulbs that are shipped off-site for recycling. No solid waste is deposited within 8 feet of any coal outcrop or coal storage area, or at refuse embankments or impoundment sites (SCC 2014). No direct or indirect effects from hazardous and solid waste are anticipated as a result of the Proposed Action.

4.16.1.2 No Action Alternative

Under the No Action Alternative, SCC would terminate federal coal recovery operations within the boundaries of the MTM 94378 tracts in October 2016. However, approximately 554.2 acres within the four tracts have been disturbed, as approved by SCC's Pearson Creek Amendment for SMP C1979012 and OSMRE's 2012 federal MPDD. Hazardous and solid wastes are currently being generated at the SCM. Therefore, under this alternative, impacts from hazardous and solid wastes in the area would remain as described in **section 4.16.1.1**, but to a lesser extent.

4.16.2 Cumulative Impacts

As indicated in section 4.1.15 of the 2006 LBA EA, no additional cumulative hazardous or solid waste impacts are expected.

4.16.3 Mitigation Measures

No mitigation measures specific to hazardous and solid wastes are necessary.

4.17 Socioeconomics

4.17.1 Direct and Indirect Effects

4.17.1.1 Proposed Action

Additional discussions regarding socioeconomic impacts can be found in sections 3.17 and 4.1.16 of the 2006 LBA EA. Statewide, severance taxes imposed on 2014-2015 coal production amounted to \$60,891,000 (Montana Coal Council 2016). This does not include coal severance taxes paid by Westmoreland Resources Inc. on coal owned by the Crow Tribe, which is paid directly to the Tribe and not to the state of Montana or Big Horn County. In July of 1991, the severance taxes are paid directly to the state of Montana. The permanent coal trust fund (50.0 percent) and Montana's general fund (23.4 percent) receive the largest shares of the severance taxes, followed by long-range building program (12.0 percent), Coal and Natural Resource Account (5.8 percent), State special revenue fund (5.5 percent), and miscellaneous (3.3 percent) (Montana Coal Council 2016).

Net and gross proceed taxes paid on 2015 coal production in Montana amounted to \$19,746,300. Net and gross proceed taxes are paid on the value of the coal to support county governments in counties where mines are located (Montana Coal Council 2016).

Resource indemnity trust taxes paid totaled \$2,224,325 for the fiscal year 2014-2015. Resource indemnity trust taxes of 0.4 percent of the contract sales price are paid to the indemnity trust to indemnify the citizens of Montana for the loss of long-term value resulting from the depletion of natural resource bases and for environmental damage caused by mineral development. Federal abandoned mine reclamation and black lung taxes are based on production levels (Montana Coal Council 2016). Abandoned mine lands taxes are used to address high priority coal-related reclamation problems. Black lung taxes finance the Black Lung Disability Trust Fund.

Under the Proposed Action, Montana revenues (royalties, severance tax, gross proceeds tax, and resource indemnity trust tax) could total approximately \$236.0 million and federal revenues (royalties, black lung tax, and federal recreation tax) could total \$143.3 million over the life of the mine. The primary difference between state and federal revenues is related to the fact that severance taxes are only paid to the state of Montana. The Proposed Action would extend the duration of the substantial economic benefits related to mining the federal coal.

Continued mining in the EA tracts would not directly create new jobs and therefore, the availability of housing units would not be impacted. No additional employees are anticipated as a result of the tracts being mined, although the Proposed Action would extend the duration of employment for current employees and extend the substantial economic benefits related to mining the federal coal. No additional changes in the current socioeconomic situation, as described in **section 3.5**, are anticipated.

4.17.1.2 No Action Alternative

Under the No Action Alternative, SCC would terminate federal coal recovery operations within the boundaries of the MTM 94378 tracts in October 2016. However, approximately 554.2 acres within the four tracts have been disturbed, as approved by SCC's Pearson Creek Amendment for SMP C1979012 and OSMRE's 2012 federal MPDD. It terms of coal conservation; the No Action Alternative would mean that mineable federal coal within MTM 94378 would not be recovered. Approximately 84.8 million tons of federal coal would not be recovered along margins of existing leases. Montana revenues of approximately \$236.0 million and federal revenues of approximately \$143.3 million related to this coal would not be realized over the LOM under No Action Alternative. As indicated in Table 2-1, the selection of the No Action Alternative would result in direct job losses for an estimate 200 employees at the mine. Additional jobs would likely be lost in industries that support the mine. It is also likely that state funded programs and services would be negatively affected by the loss of the revenue and fewer abandoned mine lands and black lung fees would be collected. The No Action Alternative would result in significant direct and indirect negative socioeconomic effects.

4.17.2 Cumulative Impacts

Cumulative impacts related to the Proposed Action are not significantly different than those described in **section 4.17.1.1**, above. Because mining has been occurring within the tracts since 2012, revenues have been collected during that time and Montana and Big Horn County have been using the revenues for a variety of programs (Montana Department of Revenue 2015). Montana would collect revenues of approximately \$236.0 million related to this coal over the LOM, with a portion of these revenues distributed to Big Horn County. Cumulative impacts would extend the duration of employment for current employees and extend the substantial economic benefits related to mining the federal coal.

4.17.3 Mitigation Measures

No mitigation measures specific to socioeconomic impacts are needed.

4.18 Short Term Uses and Long Term Productivity

The discussions contained within this environmental consequences chapter and in the 2006 LBA EA provide the analysis and relationships of shorter uses (such as mining coal) and long-term productivity (such as generating electricity for homes, schools, and industry).

4.19 Unavoidable Adverse Effects

Unavoidable adverse impacts are the effects on natural and human resources that would remain after mitigation measures have been applied. For the Proposed Action, details regarding these impacts are presented in the preceding resource sections and the 2006 LBA EA. Unavoidable adverse effects are summarized in **table 4-6**.

Resource	Unavoidable Adverse Effect
Topography and Physiography	Topographic effects of mining are unavoidable because mining activities such as blasting, excavating, loading and hauling of overburden and coal are required to recover coal in an economical manner.
Geology, Mineral Resources and Paleontology	Buried paleontological resources may be permanently impacted by mining activities. Such impacts are unavoidable as the resources are not locatable and, therefore, cannot be avoided by construction.
Air Quality	Emissions and associated impacts are unavoidable, but are not expected to degrade ambient air quality in the area. Mined coal is primarily used for combustion; therefore, any associated GHG emissions are unavoidable if the Proposed Action is implemented.
Water Resources	Impacts to water resources resulting from coal extraction are unavoidable. However, these impacts would be mitigated through replacement of groundwater or surface water supplies for domestic, agricultural, industrial, or any other legitimate use if such a supply is diminished, interrupted, or contaminated, to the extent of precluding use of the water, as a result of mining.
Soil	Soil in disturbance areas would exhibit more homogenous textures and may have coarser fragments near the surface following mining. Some soil loss may occur As a result of erosion, prior to stabilization.
Vegetation	Vegetation would be eliminated beginning with the initial disturbance and continuing until reclamation is complete, which would extend to the end of the mining term for many facilities. Noxious weeds may be introduced as a result of mining activity, potentially affecting vegetation communities and requiring implementation of control measures in the long term.
Wildlife	Wildlife would be temporarily affected by mine activities, which would alter habitat conditions, particularly in the vicinity of surface disturbance. These impacts would be short-term and habitats would be reclaimed following mining.
Cultural Resources	Although searches would be conducted, undiscovered cultural resources could be impacted by subsidence and surface disturbing activities. All discovered sites would be mitigated as required by Section 106 of the NHPA. Two sites within the Proposed Action tracts (24BH1737 and 24BH1748) are classified as NRHP eligible sites, which require mitigation prior to disturbance. Data recovery plans are in place that are designed to mitigate the loss of archaeological resources in the mine operations area by expanding archaeological knowledge about this region. The data recovery plans are in compliance with SCC's Memorandum of Agreement for cultural resources, which contains provisions for incidental cultural discoveries (MDEQ 2001). Mitigation has been completed for site 24BH1737 and the site has been disturbed. A mitigation plan for site 24BH1748 will be developed with consultation from MDEQ and SHPO. Site 24BH1748 will be mitigated prior to surface disturbance.
Visual Resources	Mining activity and associated disturbances and facilities would unavoidably alter the landscape during the mining term, affecting the aesthetic qualities. Some features would be visible from public access points, including Montana FAS 314. The effects would be negligible following reclamation.
Noise	Noise would result from mining activities similar to the existing condition.
Transportation Facilities	Route FAS 314 would continue to experience mine related traffic. The effects would occur during the mining term.
Hazardous and Solid Waste	Economical coal mining and associated coal processing would yield coal waste.

 Table 4-6.
 Unavoidable Adverse Effects of the Proposed Action

5.0 Consultation and Coordination

5.1 Public Comment Process

OSMRE developed a project specific website that provided legal notices, outreach notice letters, mailing address, and an email address for comments to be sent. The website was activated on February 11, 2016 and was available at

http://www.wrcc.osmre.gov/initiatives/SpringcreekMineLBA1.shtm.

Public outreach letters describing the EA and soliciting scoping comments were mailed on February 11, 2016 to a total of 92 recipients, including city governments, adjacent landowners, and other interested parties. The legal notices and letters invited the public to comment on issues of concern related to the EA. OSMRE also sent letters of notification to 26 tribes/tribal representatives. These tribal notification letters were mailed on February 11, 2016,

A total of 1,889 comment letters were received during the public scoping period. Comment letters received during the public review period for this EA will be considered during the ASLM approval process. **Appendix E** presents a summary of the substantive EA scoping comments.

OSMRE released a public notice of the availability of the EA in the *Hardin Times* and the *Sheridan Press* on June 2, 2016 and again on June 16, 2016. Written comments were initially solicited until July 5, 2016. At the request of one commenter, OSMRE extended the public comment period on the EA and unsigned FONSI by 14 days, to July 19, 2016.

A total of 6,347 comments were received during the public review of the EA. Of the total comments, 4,245 were a variation of a form letter provided on the *WildEarth Guardians* website. The total number of comments also included 2,079 comments that were a variation of a form letter provided on the *I Support Spring Creek Coal* website. A total of 25 distinct comment letters were received, accounting for 98 substantive comments. Substantive comments were identified within a letter and the resource area or concern was noted and summarized in the response to comments and changes were made to the EA, if appropriate. **Appendix E** presents a summary of the substantive EA review public comments are highlighted in gray.

5.2 Preparers and Contributors

OSMRE personnel that contributed to the development of this EA are listed in table 5-1.

Name	Organization	Project Responsibility	
Bob Postle	OSMRE	Project Lead	
Marcelo Calle	OSMRE	Project Coordination	
Lauren Mitchell	OSMRE	Project Assistance	
Logan Sholar	OSMRE	Project Assistance	
Roberta Martinez Hernandez	OSMRE	Air Quality	
Alex Birchfield	OSMRE	Fish and Wildlife	

 Table 5-1.
 OSMRE Personnel

Third party contractors who contributed to the development of this EA are identified in **table 5-2**.

 Table 5-2.
 Third Party Contractor Personnel

Name	Organization	Project Responsibility	Education/Experience
John Berry	WWC Engineering	Project Manager, Primary Author	B.S. Wildlife Management 41 years of experience
Chris McDowell	WWC Engineering	Quality Assurance/Quality Control	B.S. Geology

5.3 Distribution of the EA

This EA will be distributed to individuals who specifically request a copy of the document. It will also be made available electronically on the OSMRE website at http://www.wrcc.osmre.gov/initiatives/SpringcreekMineLBA1.shtm.

6.0 References and Abbreviations/Acronyms

6.1 References

- Ayers, R.S. and D.W. Westcot, 1976, Water Quality for Agriculture. Available from website as of May 2016: <u>http://www.waterboards.ca.gov/water_issues/programs/tmdl/records/state_board/1985/</u> <u>ref2648.pdf</u>.
- Big Metal Coal (BMC), 2016, Project-Cloud Peak Energy's Spring Creek Complex. Available on the Internet as of May 2016: <u>http://bigmetalcoal.com/project/</u>.
- Billings Gazette, 2014, Kentucky-based Ramaco plans new coal mine near Sheridan. Article available from website as of May 2016: <u>http://billingsgazette.com/news/state-andregional/wyoming/kentucky-based-ramaco-plans-new-coal-mine-nearsheridan/article_f11cc28e-8653-52f9-ad14-bf58bfb0866a.html#ixzz337oFmjoF.</u>
- Bureau of Land Management (BLM), 1984, Draft Environmental Impact Statement for Round II Coal Lease Sale in the Powder River Region. USDI, BLM. Available on the Internet as of May 2016: <u>https://archive.org/details/draftenvironment3623unit</u>.
- Bureau of Land Management (BLM), 2003, Final Statewide Oil and Gas Environmental Impact Statement and Proposed Amendment of the Powder River and Billings Resource Management Plan. Montana State Office, Billings, Montana. Available on the Internet as of August 2016: <u>http://www.blm.gov/mt/st/en/fo/miles_city_field_office/og_eis.html</u>.
- Bureau of Land Management (BLM), 2006, Environmental Assessment for Spring Creek Coal Lease by Application MTM 94378 EA# MT-020-2007-34. Available on the Internet as of May 2016: <u>http://www.blm.gov/pgdata/etc/medialib/blm/mt/field_offices/miles_city/coal.Par.88925.Fil</u> <u>e.tmp/springcreekEA.pdf.</u>
- Bureau of Land Management (BLM), 2007, Decision Record and Finding of No Significant Impact for Spring Creek Coal Company Lease Application MTM 94378 EA# MT-020-2007-34BLM 2007. Available on the Internet as of May 2016: <u>http://www.blm.gov/style/medialib/blm/mt/field_offices/miles_city/coal.Par.72956.File.tmp</u> /springcreekFONSI.pdf.
- Bureau of Land Management (BLM), 2011, BLM approved R2P2. Available on the Internet as of May 2016: Electronic copy only. Available on request from OSMRE.

- Bureau of Land Management (BLM), 2015a, Record of Decision and Approved Resource Management Plan Amendments for the Rocky Mountain Region, Including the Greater Sage-Grouse Sub-Regions. Available on the Internet as of May 2016: <u>http://www.blm.gov/style/medialib/blm/mt/blm_programs/planning/2015rmp.Par.99198.Fil</u> <u>e.dat/Miles_City_ARMP_508.pdf</u>.
- Bureau of Land Management (BLM), 2015b, Miles City Proposed Resource Management Plan and Final Environmental Impact Statement. Available on the Internet as of May 2016: <u>http://www.blm.gov/mt/st/en/fo/miles_city_field_office/rmp/proposed_rmp.html</u>.
- Climate Change Advisory Committee (CCAC), 2007, Montana Climate Change Action Plan Final Report of the Governor's Climate Change Advisory Committee, November 2017. Available on the Internet as of August 2016: <u>https://deq.mt.gov/Portals/112/Energy/ClimateChange/Documents/FinalReportChapters.</u> <u>pdf</u>.
- Council on Environmental Quality (CEQ), 2005, Regulations for Implementing the Procedural Provisions of the National Environmental Policy Act. Available on the Internet as of May 2016: <u>https://ceq.doe.gov/ceq_regulations/regulations.html</u>.
- Council on Environmental Quality (CEQ), 2016, Final Guidance for Federal Departments and Agencies on Consideration of Greenhouse Gas Emissions and the Effects of Climate Change in National Environmental Policy Act Reviews. Memorandum for Heads of Federal Departments and Agencies. Available on the Internet as of August 2016: https://www.whitehouse.gov/administration/eop/ceq/initiatives/nepa/ghg-guidance.
- Cloud Peak Energy (CPE), 2015a, Spring Creek Mine Cloud Peak Energy. Available on the Internet as of August 2016: <u>http://cloudpeakenergy.com/operations/spring-creek-mine/</u>.
- Cloud Peak Energy (CPE), 2015b, Cloud Peak Energy 2015 Annual Corporate Report. Available on the Internet as of August 2016: <u>http://investor.cloudpeakenergy.com/annual-reports</u>.
- Cloud Peak Energy (CPE)/Redhorse Corporation (Redhorse), 2014, Dispersion Modeling Protocol for Expansion of the Spring Creek Mine. Submitted to Montana Department of Environmental Quality, Air Resources Management Bureau. April.
- Crawford, John A., Rich A. Olson, Neil E. West, Jeffrey C. Mosley, Michael A. Schroeder, Tom D. Whitson, Richard F. Miller, Michael A. Gregg, And Chad S. Boyd, 2004, Synthesis Paper Ecology and management of sage-grouse and sage-grouse habitat. Available on the Internet as of May 2016: <u>http://wdfw.wa.gov/publications/01301/wdfw01301.pdf</u>.
- Department of Interior (DOI), 2004, Department of the Interior Departmental Manual Part 516. Available on the Internet as of May 2016: <u>http://www.blm.gov/wo/st/en/prog/planning/nepa/webguide/departmental_manual.html</u>.

- Government Publishing Office (GPO), 1982, 43 Code of Federal Regulations (CFR) §3425.1. Available on the Internet as of May 2016: <u>https://www.gpo.gov/fdsys/pkg/CFR-2004-title43-vol2/pdf/CFR-2004-title43-vol2-sec3425-1-5.pdf</u>.
- Government Publishing Office (GPO), 2011,43 CFR Part 46 Implementation of the National Environmental Policy Act of 1969. Available on the Internet as of May 2016: <u>http://www.ecfr.gov/cgi-bin/text-idx?tpl=/ecfrbrowse/Title43/43cfr46_main_02.tpl.</u>
- Government Publishing Office (GPO), 2012, Part 746—Review and Approval of Mining Lands. Available on the Internet as of May 2016: <u>https://www.gpo.gov/fdsys/pkg/CFR-2012-title30-vol3/pdf/CFR-2012-title30-vol3-part746.pdf</u>.
- Interagency Monitoring of Protected Environments (IMPROVE), 2016, Data Acquired from Interagency Monitoring of Protected Visual Environments. Available on the Internet as of May 2016: http://vista.cira.colostate.edu/improve/.
- Inter-Mountain Lab (IML), 2016, SCM 2015 Annual Air Monitoring Report. Electronic copy only. Available on request from OSMRE.
- Kentucky Geological Survey, 2012, Methods of Mining. Available on the Internet as of August 2016: <u>https://www.uky.edu/KGS/coal/coal_mining.htm</u>.
- Montana Board of Oil and Gas Conservation (MBOGC), 2016a, CX Field Drilling Well Information. MBOGC's Online Oil and Gas Information System – Big Horn County. Available from website as of August 2016: http://www.bogc.dnrc.mt.gov/WebApps/DataMiner/CBM/CBMWells.aspx.
- Montana Board of Oil and Gas Conservation (MBOGC), 2016b, CX Field CBNG Production. MBOGC's Online Oil and Gas Information System – Big Horn County. Available from website as of Sugust2016: <u>http://www.bogc.dnrc.mt.gov/WebApps/DataMiner/Production/ProdAnnualField.aspx</u>.
- Montana Board of Oil and Gas Conservation (MBOGC), 2016c, CX Field CBNG Well Permits. MBOGC's Online Oil and Gas Information System – Big Horn County. Available from website as of August 2016: http://www.bogc.dnrc.mt.gov/WebApps/DataMiner/CBM/CBMWells.aspx.
- Montana Coal Council, 2012, Montana Coal 2012 Brochure. Available on requests at: <u>mtcoal@aol.com</u>.
- Montana Coal Council, 2013, Montana Coal 2013 Brochure. Available on requests at: <u>mtcoal@aol.com</u>.
- Montana Coal Council, 2014, Montana Coal 2014 Brochure. Available on requests at: <u>mtcoal@aol.com</u>.

- Montana Coal Council, 2015, Montana Coal 2015 Brochure. Available on requests at: <u>mtcoal@aol.com</u>.
- Montana Coal Council, 2016, Montana Coal 2016 Brochure. Available on requests at: <u>mtcoal@aol.com</u>.
- Montana Code Annotated (MCA), 2015, Montana Annotated Code 2015 82-4-203. Available from website as of May 2016: <u>http://leg.mt.gov/bills/mca/82/4/82-4-203.htm</u>.
- Montana Department of Environmental Quality (MDEQ), 2001, Spring Creek Coal; Proposed Carbone Amendment. August 10, 2001 letter from MDEQ to agencies regrading a Memorandum of Agreement to the Advisory Council On Historic Preservation for Cultural Resource Protection and Archeological Data Recovery at the Spring Creek Mine. Electronic copy only. Available on request from OSMRE.
- Montana Department of Environmental Quality (MDEQ), 2011a, Spring Creek Coal Company, Checklist Environmental Assessment, Amendment Application #00183. Electronic copy only. Available on request from OSMRE.
- Montana Department of Environmental Quality (MDEQ), 2011b, Approval; Application 00183, Pearson Creek Amendment Dated June 23, 2011. Electronic copy only. Available on request from OSMRE.
- Montana Department of Environmental Quality (MDEQ), 2011c, Written Findings Prepared by: Montana Department of Environmental Quality Industrial and Energy Minerals Bureau Coal and Uranium Program for Pearson Creek Amendment, Application 00183 Spring Creek Coal Mine. Electronic copy only. Available on request from OSMRE.
- Montana Department of Environmental Quality (MDEQ), 2014a, MDEQ approved SMP C1979012. Electronic copy only. Available on request from OSMRE.
- Montana Department of Environmental Quality (MDEQ), 2014b, Decker Area Cumulative Hydrologic Impact Assessment (CHIA) Spring Creek Mine, East and West Decker Mines Bighorn County, Montana (includes groundwater and surface-water discussions). Electronic copy only. Available on request from OSMRE.
- Montana Department of Environmental Quality (MDEQ), 2016, Excavation of Sharptail Ridge Site 24BH1737 – June 23, 2016 letter to Stan Wilmot, Montana SHPO. Electronic copy only. Available on request from OSMRE.
- Montana Department of Environmental Quality (MDEQ)/Permitting and Compliance Division (PCD), 2014, Spring Creek Coal, LLC-Montana air quality permit #1120-12. Available from website as of May 2016: https://deg.mt.gov/Portals/112/Air/AirQuality/Documents/ARMpermits/1120-12.pdf.

- Montana Department of Fish, Wildlife & Parks (MFWP), 2016 Montana Fish, Wildlife & Parks Crucial Areas Assessment. Available from website as of May 2016: <u>http://fwp.mt.gov/gis/maps/caps/</u>.
- Montana Department of Revenue, 2015, Montana Department of Revenue Biennial Report July 1, 2012-June 30, 2014. Available from website as of May 2016: <u>https://revenue.mt.gov/Portals/9/publications/biennial_reports/2012-</u> 2014/BiennialReport-2012-2014.pdf.
- Montana's Greater Sage-grouse Habitat Conservation (MGRSG) Advisory Council, 2014, Greater Sage-Grouse Habitat Conservation Strategy. Available from website as of August 2016: http://governor.mt.gov/Portals/16/docs/GRSG%20strategy%2029Jan_final.pdf.
- Montana Secretary of State, 2015, Montana Secretary of State 2015 Rule: 17.24.1116 Bonding: Criteria and Schedule for Release of Bond. Available from website as of May 2016: <u>http://www.mtrules.org/gateway/ruleno.asp?RN=17.24.1116</u>.
- Office of the Governor, 2014, Office of the Governor Montana Sage Grouse Habitat Conservation Program. Available from website as of May 2016: <u>http://governor.mt.gov/Portals/16/docs/2014PressReleases/090914SageGrouseEOReleas</u> <u>e.pdf</u>.
- Office of Surface Mining Reclamation and Enforcement (OSMRE), 1989, REG-1 490-Handbook on Procedures for Implementing the NEPA; National Environmental Policy Act (NEPA) Handbook. Available from website as of May 2016: http://www.osmre.gov/lrg/directives.shtm.
- Office of Surface Mining Reclamation and Enforcement (OSMRE), 1999, REG-31 881-Preparation of Mining Plan Decision Documents. Available from website as of May 2016: <u>http://www.osmre.gov/lrg/directives.shtm</u>.
- Office of Surface Mining Reclamation and Enforcement (OSMRE), 2012, Mining Plan Decision Document Cloud Peak Energy Spring Creek Mine Federal Leases MTM94378 Big Horn County, MT. Electronic copy only. Available on request from OSMRE.
- Office of Surface Mining Reclamation and Enforcement (OSMRE), 2015, Reclamation Performance Bonds Bonding Review. Available from website as of May 2016: <u>http://www.osmre.gov/resources/bonds/bondsoverview.shtm</u>

Office of Surface Mining Reclamation and Enforcement (OSMRE), 2016, Spring Creek Mine, LBA1 Mining Plan Modification Environmental Assessment website. Available from website as of May 2016:

http://www.wrcc.osmre.gov/initiatives/SpringcreekMineLBA1.shtm.

- Pace, Thomas G., 2005, Examination of the Multiplier Used to Estimate PM_{2.5} Fugitive Dust Emissions from PM₁₀. Available from website as of May 2016: <u>http://www3.epa.gov/ttnchie1/conference/ei14/session5/pace_pres.pdf</u>.
- Pitchford, M.L., and W.C. Malm, 1994, Development and Applications of a Standard Visual Index. Atmospheric Environment 28(5): 1,049-1,054.
- Spring Creek Coal Company (SCC), 2015a, Spring Creek Mine SMP C1979012 2015 Annual Hydrology Report October 1, 2014 – September 30, 2015. Electronic Copy Only. Available on request from OSMRE.
- Spring Creek Coal Company (SCC), 2015b, Species of Special Interest Monitoring and Management Plan. Electronic copy only. Available on request from OSMRE.
- Spring Creek Coal Company (SCC), 2016a, Information provided by Spring Creek Coal Company
- Spring Creek Coal Company (SCC), 2016b, SCC 2016 Annual Wildlife Report. Electronic copy only. Available on request from OSMRE.
- U.S. Census Bureau, 2016a, Community Facts-Find popular facts and frequently requested data about your community – Wyoming. Available from website as of May 2016: <u>http://factfinder.census.gov/faces/tableservices/jsf/pages/productview.xhtml?src=CF.</u>
- U.S. Census Bureau, 2016b, Community Facts-Find popular facts and frequently requested data about your community Big Horn County, Montana. Available from website as of May 2016: <u>http://factfinder.census.gov/faces/tableservices/jsf/pages/productview.xhtml?src=CF</u>.
- U.S. Census Bureau, 2016c, Community Facts-Find popular facts and frequently requested data about your community Sheridan County, Wyoming. Available from website as of May 2016: <u>http://factfinder.census.gov/faces/tableservices/jsf/pages/productview.xhtml?src=CF</u>.
- U.S. Congress (Public Law No: 109-58 [08/08/2005]), 2005, H.R.6-Energy Policy Act of 2005. Available from website as of May 2016: <u>https://www.congress.gov/bill/109th-</u> <u>congress/house-bill/6</u>.
- U.S. Department of State, 2014, 2014 Climate Action Report, First Biennial Report of the United States. Available from website as of August 2016: <u>http://www.state.gov/e/oes/rls/rpts/car6/index.htm?utm_content=bufferab672</u>.

- U.S. District Court of Montana, 2016, WildEarth Guardians, et al. v. U.S. Office of Surface Mining Reclamation and Enforcement, et al, Civil No. 14-13-SPW. Electronic copy only. See appendix A.
- U.S. Energy Information Administration (USEIA), 2011, Emissions of Greenhouse Gases in the United States, 2009. Available from website as of August 2016: <u>http://www.eia.gov/environment/emissions/ghg_report/pdf/0573(2009).pdf</u>.
- U.S. Energy Information Administration (USEIA), 2016, Annual Coal Distribution Report 2014. Available from website as of May 2016: <u>http://www.eia.gov/coal/distribution/annual/pdf/acdr_fullreport2014.pdf</u>.
- U.S. Environmental Protection Agency (EPA), 2002, Latest Findings on National Air Quality, 2002 Status and Trends. Available from website as of August 2016: <u>https://nepis.epa.gov/Exe/tiff2png.cgi/P1003URM.PNG?-r+75+-</u> <u>g+7+D%3A%5CZYFILES%5CINDEX%20DATA%5C00THRU05%5CTIFF%5C00001326%</u> 5CP1003URM.TIF.
- U.S. Environmental Protection Agency (EPA), 2008, Direct Emissions from Stationary Combustion Sources. Available on the Internet as of May 2016: https://www.epa.gov/climateleadership.
- U.S. Environmental Protection Agency (EPA), 2014, Climate Change. Overview of Greenhouse Gases. Available from website as of August 2016: <u>https://www.epa.gov/ghgemissions/overview-greenhouse-gases</u>.
- U.S. Environmental Protection Agency (EPA), 2015a, Clean Power Plan. Available from website as of August 2016: <u>https://www.epa.gov/cleanpowerplan</u>.
- U.S. Environmental Protection Agency (EPA), 2015b, Summary of the Clean Air Act. Available on the Internet as of May 2016: <u>http://www2.epa.gov/laws-regulations/summary-clean-air-act</u>.
- U.S. Environmental Protection Agency (EPA), 2015c, National Ambient Air Quality Standards (NAAQS) National Ambient Air Quality Standards. Available on the Internet as of May 2016: <u>http://www3.epa.gov/ttn/naaqs/criteria.html</u>.
- U.S. Environmental Protection Agency (EPA), 2015d, AirData Reports. Download Data. Available from website as of August 2016: <u>https://www3.epa.gov/airdata/ad_data.html</u>.
- U.S. Environmental Protection Agency (EPA), 2015e, Fact Sheet: Social Cost of Carbon. Available on the Internet as of August 2016: <u>https://www3.epa.gov/climatechange/Downloads/EPAactivities/social-cost-carbon.pdf</u>.
- U.S. Environmental Protection Agency (EPA), 2016a, Report on the Environment, Acid Rain. Available from website as of August 2016: https://cfpub.epa.gov/roe/indicator.cfm?i=1

- U.S. Environmental Protection Agency (EPA), 2016b, Overview of Greenhouse Gases. Available on the Internet as of May 2016: <u>https://www3.epa.gov/climatechange/ghgemissions/gases.html</u>.
- U.S. Environmental Protection Agency (EPA), 2016c, Inventory of U.S. Greenhouse Gas Emissions and Sinks: 1990 – 2014. Available on the Internet as of May 2016: <u>https://www3.epa.gov/climatechange/Downloads/ghgemissions/US-GHG-Inventory-2016-Main-Text.pdf</u>.
- U.S. Environmental Protection Agency (EPA), 2016d, Climate Change. Future Climate Change. Available from website as of August 2016: <u>https://www3.epa.gov/climatechange/science/future.html#increasinggreenhouse%20gas</u>.
- U.S. Environmental Protection Agency (EPA), 2016e, Control of Mercury Emissions from Coal-Fired Electric Utility Boilers. Available from website as of August 2016: <u>https://www.epa.gov/sites/production/files/2015-</u> <u>10/documents/nei2011v2_tsd_appendix_a_24aug2015.pdf</u>.
- U.S. Fish and Wildlife Service (USFWS), 2003, Migratory Bird Permit Memorandum, Subject: Nest Destruction. Available from website as of May 2016: <u>https://www.fws.gov/policy/m0208.pdf</u>.
- U.S. Fish and Wildlife Service (USFWS), 2008, Birds of Conservation Concern 2008. Available from website as of May 2016: http://www.fws.gov/migratorybirds/pdf/grants/BirdsofConservationConcern2008.pdf.
- U.S. Fish and Wildlife Service (USFWS), 2011, Bald Eagle Delisting. Bald Eagle Removed from Endangered Species List. Available from website as of August 2016: <u>http://www.fws.gov/pacific/ecoservices/BaldEagleDelisting.htm</u>.
- U.S. Fish and Wildlife Service (USFWS), 2013, Black-Footed Ferret Recovery Plan. Available from website as of May 2016: <u>http://ecos.fws.gov/docs/recovery_plan/20131108%20BFF%202nd%20Rev.%20Final%20Rev</u>
- U.S. Fish and Wildlife Service (USFWS), 2016, List of threatened and endangered species that may occur in your proposed project location, and/or may be affected by your proposed project. Available from website as of May 2016: <u>http://ecos.fws.gov/tails/extMod/ipacGetActivity!retrieveDocument.action?pdfFileName=</u> /mnt/secure/webdocs/tails/61130/v4159947.pdf.
- U.S. Geological Survey (USGS), 2013, Assessment of Coal Geology, Resources, and Reserve Base in the Powder River Basin, Wyoming and Montana, Fact Sheet 2012–3143. Available from website as of May 2016: <u>http://pubs.usgs.gov/fs/2012/3143/fs-2012-3143.pdf</u>.

- U.S. Geological Survey (USGS), 2016, National Climate Change Viewer (NCCV) Home. Available from website as of August 2016: https://www2.usgs.gov/climate_landuse/clu_rd/nccv.asp.
- U.S. Senate, 2015, Clean Air Act. Available from website as of May 2016: http://www.epw.senate.gov/envlaws/cleanair.pdf.
- Van Voast, W.A., and Hedges, R.B., 1975, Hydrologic Aspects of Existing and Proposed Strip Mines Near Decker, Southeastern Montana: Montana Bureau of Mines and Geology Bulletin 97, 31 p.
- Wyoming Department of Employment, 2016, Wyoming Nonagricultural Wage and Salary Employment by NAICS Sector. Available from website as of May 2016: <u>http://doe.state.wy.us/lmi/CES/naanav9002.htm</u>.
- Wyoming Department of Transportation (WYDOT), 2016, Vehicle Miles Book for 2015-Excel format. Available from website as of May 2016: <u>http://www.dot.state.wy.us/home/planning_projects/Traffic_Data.html</u>.
- Wyoming Department of Workforce Services, 2016, TRENDS. Available from website as of May 2016: <u>http://doe.state.wy.us/LMI/trends/0116/0116.pdf</u>.

6.2 Abbreviations/Acronyms

AERMOD	American Meteorological Society/EPA Regulatory Model Improvement
	Committee Dispersion Model
	American Indian Religious Freedom Act of 1978 Ammonium Nitrate and Fuel Oil
AQD	Air Quality Division
AQRVs	Air Quality Related Values
AQS	Air Quality System
ARM	Administrative Rules of Montana
ARMB	Air Resources Management Bureau
ASLM	Assistant Secretary, Land and Mineral Management (DOI)
AVF	alluvial valley floor
В	unknown Buteo species
BGEPA	Bald and Golden Eagle Protection Act
BCR	Bird Conservation Region
BLM	U.S. Bureau of Land Management
BMC	Big Metal Coal Co. LLC
BO	burrowing owl
Btu	British thermal unit
CAA	Clean Air Act, as amended
CAPS	Crucial Areas Planning System
CBNG	coalbed natural gas
CCAC	Climate Change Action Committee
CEQ	Council on Environmental Quality
CFR	Code of Federal Regulations
CH₄	Methane
CHIA	Cumulative Hydrologic Impacts
СО	Carbon monoxide
CO ₂	Carbon dioxide
CO ₂ e	Equivalent CO ₂
CPE	Cloud Peak Energy
CPP	Clean Power Plan
dBA	Adjusted decibels, a logarithmic unit of sound levels
DM	Departmental Manual
DNRC	Department of Natural Resources and Conservation
DOI	U.S. Department of the Interior
DR	Decision Record
EA	Environmental Assessment
EGU	Electric Generating Unit
EIS	Environmental Impact Statement
EPA	U.S. Environmental Protection Agency
EPCA	Energy Policy and Conservation Act (2005)
ESA	Endangered Species Act of 1973

FAS FCLAA FEIS FLPMA FONSI GE GHG GHO GPO GRSG H+ H ₂ S	Federal-Aid Secondary Route Federal Coal Leasing Act Amendment (1976) Final Environmental Impact Statement Federal Land Policy Management Act of 1976 Finding of No Significant Impact golden eagle Greenhouse gas great horned owl U.S. Government Publishing Office Greater Sage-Grouse Hydrogen ion Hydrogen Sulfide
Hg	Mercury
HAP	Hazardous air pollutants
	Habitat Recovery and Replacement Plan
IMPROVE IPaC	Interagency Monitoring of Protected Environments
LAC	Information for Planning and Conservation Level of Acceptable Change
LAC	Lease by Application
LOM	Life of mine
µg/m ³	micrograms per cubic meter
MAAQS	Montana Ambient Air Quality Standards
MAQP	Montana Air Quality Permit
MATS	Mercury and Air Toxic Standards
MBOGC	, Montana Board of Oil and Gas Conservation
MBTA	Migratory Bird Treaty Act of 1918, as amended
MDEQ	Montana Department of Environmental Quality
MEPA	Montana Environmental Policy Act
MFWP	Montana Fish, Wildlife & Parks
mg/L	milligrams per liter
MGRSG	Montana's Greater Sage-grouse Advisory Council
MNHP	Montana Natural Heritage Program
MLA	Mineral Leasing Act (1920)
MPDD	Mining Plan Decision Document
Mt	million tons
MTM	federal coal lease designation for Montana
Mtpy	million tons per year
N ₂ O	Nitrous oxide
NAAQS	National Ambient Air Quality Standards
NEPA	National Environmental Policy Act (1969)
NH₃	Ammonia
NHPA	National Historic Preservation Act
NRHP	National Register of Historic Places

NO _X	Oxides of Nitrogen
NOA	Notice of Availability
NOI	Notice of Intent
NSPS	New Source Performance Standards
O ₃	Ozone
OSMRE	Office of Surface Mining Reclamation and Enforcement
OS	osprey
PAP	Permit Application Package
Pb	Lead
PCD	Permitting and Compliance Division
PF	prairie falcon
PM _{2.5}	Fine particulates less than 2.5 microns
PM ₁₀	Fine particulates less than 10 microns
ppm	parts per million
PRB	Powder River Basin
PSD	Significant Deterioration Program
PTE	Potential to Emit
R2P2	Resource Recovery and Protection Plan
RMP	Resource Management Plan
RTH	red-tailed hawk
SAR	Sodium Adsorption Rate
SCC	Spring Creek Coal Company
SCM	Spring Creek Mine
SDWA	Safe Drinking Water Act
SIP	State Implementation Plan
SMP	State Mining Permit
SMCRA	Surface Mining Control and Reclamation Act (1977)
SO ₂	Sulfur dioxide
SOSI	Species of Special Interest
SHPO	State Historic Preservation Office
STP	Standard Temperature and Pressure
TDS	Total dissolved solids
T&E	threatened, endangered, and candidate
tpy	tons per year
TV	turkey vulture
USEIA	U.S. Energy Information Administration
USFWS	U.S. Fish and Wildlife Service
USGS	U.S. Geological Survey
VOC	Volatile organic compound
VRM	Visual Resource Management
WET	whole effluent toxicity
WWC	WWC Engineering
WYDOT	Wyoming Department of Transportation

APPENDIX A

COURT-RELATED DOCUMENTS FOR FEDERAL LEASE MODIFICATION APPROVAL - MTM 94378

Case 1:14-cv-00013-SPW Document 129 Filed 10/23/15 Page 1 of 26

IN THE UNITED STATES DISTRICT COURT FOR THE DISTRICT OF MONTANA BILLINGS DIVISION

WILDEARTH GUARDIANS,	CV 14-13-BLG-SPW-CSO
Plaintiff,	07 11-15-010-01 0-000
vs.	FINDINGS AND RECOMENDATIONS
U.S. OFFICE OF SURFACE MINING, RECLAMATION AND ENFORCEMENT, AL KLEIN, in his official capacity as Western Regional Director of the Office of Surface Mining Reclamation and Enforcement, Denver, Colorado, and SALLY JEWELL, in her capacity as U.S. Secretary of the Interior,	
Defendants,	
and	
STATE OF MONTANA, SPRING CREEK COAL LLC, NATIONAL MINING ASSOCIATION,	
Defendant-Intervenors.	
NORTHERN PLAINS RESOURCE COUNCIL INC., WESTERN ORGANIZATION OF RESOURCE COUNCILS INC,	CV 14-103-BLG-SPW-CSO
Plaintiffs,	
vs.	

-1-

Case 1:14-cv-00013-SPW Document 129 Filed 10/23/15 Page 2 of 26

SALLY JEWELL, in her official capacity as U.S. Secretary of the Interior, U.S. OFFICE OF SURFACE MINING RECLAMATION AND ENFORCEMENT,

Defendants,

and

STATE OF MONTANA, SPRING CREEK COAL LLC, NATIONAL MINING ASSOCIATION,

Defendant-Intervenors.

This action arises from the Office of Surface Mining Reclamation

and Enforcement's ("OSM") approval of a mining plan modification for

the Spring Creek Mine in Montana. This agency decision gave rise to

two actions in this court: (1) Northern Plains Resource Council et al. v.

Jewell et al. ("NPRC"), No. CV-14-103-BLG-SPW-CSO (D. Mont. Aug.

14, 2014), and (2) WildEarth Guardians v. U.S. Office of Surface Mining,

Reclamation and Enforcement, et al., No. CV 14-13-BLG-SPW-CSO (D.

Mont. Feb. 27, 2013). These actions have been consolidated with the

consent of the parties. ECF 70.

The following motions are pending:

(1) Motion for Summary Judgment filed by Plaintiffs Northern Plains Resource Council, Inc. and Western Organization of Resource Councils, Inc. (collectively "NPRC") (*ECF 76*),

Case 1:14-cv-00013-SPW Document 129 Filed 10/23/15 Page 3 of 26

- (2) Motion for Summary Judgment filed by Plaintiff WildEarth Guardians ("WildEarth") (ECF 78),
- (3) Motion for Summary Judgment filed by Defendant-Intervenor State of Montana ("State") (*ECF 89*),
- (4) Cross Motion for Summary Judgment filed by Defendant-Intervenors Spring Creek Coal LLC ("SCC") and the National Mining Association (*ECF 93*), and
- (5) Federal Defendant's¹ Cross-Motion for Summary Judgment (*ECF 97*).

I. BACKGROUND

A. **PROCEDURAL**

WildEarth's claims against Federal Defendants were first asserted

in the District of Colorado, along with challenges to other mine plan

decisions regarding other mines in various states. The United States

District Court for the District of Colorado severed the claims related to

the Spring Creek Mine and transferred them to this Court on February

10, 2014. ECF 32. Spring Creek Coal LLC, the National Mining

¹ The Federal Defendants named in these two actions include: U.S. Office of Surface Mining, Reclamation and Enforcement; Al Klein, in his official capacity as Western Regional Director of the Office of Surface Mining Reclamation and Enforcement; and Sally Jewell, in her capacity as U.S. Secretary of the Interior.

Case 1:14-cv-00013-SPW Document 129 Filed 10/23/15 Page 4 of 26

Association, and the State of Montana moved to intervene. Their motions were granted by this Court. *ECF 49, 58, 60*.

Following briefing of the pending summary judgment motions, the Court conducted a hearing on the motions. *ECF 120*. At the conclusion of the hearing, the court agreed to allow the parties 60 days to attempt settlement. This period was later extended at the request of the parties. *ECF 126*. Having been advised that settlement attempts were unsuccessful (*ECF 127*), the Court enters these Findings and Recommendations to the presiding judge, rather than endorsing additional delay through further briefing or hearing.

B. FACTS

The Spring Creek Mine is a surface coal mine located in Big Horn County, Montana. It is situated in the northwest portion of Montana's Powder River Basin, which contains large reserves of fossil fuels including coal. *ECF 97-2* at 2. Mining operations began at the Spring Creek Mine in 1980. *ECF 97-3* at 4. Approximately two hundred and eighty (280) people are now employed at the mine. *Tr. of Hearing (ECF 123)* ("Tr.") at 106. Case 1:14-cv-00013-SPW Document 129 Filed 10/23/15 Page 5 of 26

In 2005, SCC² filed an application to lease an additional 1207.5

acres of federal coal in order to extend the life of the Spring Creek Mine.

SPRING CREEK_000027, ("AR") et seq.³ After determining that the

lease application met the regulatory requirements, the Bureau of Land

Management ("BLM") prepared an Environmental Assessment ("EA"),

designating the additional tracts as case file number MTM 94378. OSM

was a cooperating agency in completing this EA. AR 16. After

completing the EA, the BLM issued the lease to SCC, effective December

1, 2007. AR 5360-5362. With respect to additional mining operations,

BLM's EA explained:

The BLM does not authorize mining operations by issuing a lease. After a lease has been issued but prior to mine development, the lessee must file a permit application package with the MDEQ [Montana Department of Environmental Quality] and Office of Surface Mining Reclamation and Enforcement (OSM) for a surface mining permit and approval of the Mineral Leasing Act of

² The Spring Creek Mine is owned and operated by Spring Creek Coal LLC, which is a wholly owned subsidiary of NERCO Coal LLC. The stock of NERCO Coal LLC is ultimately held by Cloud Peak Energy, Inc. ("Cloud Peak"). Spring Creek Coal LLC was formally known as Spring Creek Coal Company. *ECF 97-3* at 4–5.

³ Federal Defendants have produced the Administrative Record ("AR"), which has been Bates stamped SPRING CREEK_000001 through SPRING CREEK_005625, with copies provided to the Court and all counsel of record. When referring to the AR, the Court will cite to the Bates stamped pages.

Case 1:14-cv-00013-SPW Document 129 Filed 10/23/15 Page 6 of 26

1920 (MLA) mining plan. An analysis of a detailed site-specific mining and reclamation plan occurs at that time.

AR 27.

Accordingly, in 2008, SCC submitted a permit application to

extend coal mining onto this lease. ECF 95 at 4. Spring Creek revised

the permit application several times in response to comments from

MDEQ. Id. MDEQ approved the permit to expand the Spring Creek

Mine on June 23, 2011. Id. at 5.

On June 5, 2012, OSM issued a one-page Finding of No Significant

Impact for the mining plan modification allowing recovery of coal from

Federal Lease MTM94378. The reasons for this finding were stated in

one sentence, without further explanation or elaboration:

The finding of no significant impact is based on the attached Environmental Assessment: *Environmental Assessment for Spring Creek Coal Lease by Application, MTM,94378 (November 2006)* prepared by the Bureau of Land Management with the MDEQ and OSM as cooperating agencies which has been independently evaluated by OSM and determined to assess the environmental impacts of the proposed action adequately and accurately and to provide sufficient evidence and analysis for this finding of no significant impact.

AR 16. On June 12, 2012, the OSM Regional Director recommendedthat the OSM Director approve the mining plan modification. AR 4-11.With respect to the environmental analysis, this document stated:

Case 1:14-cv-00013-SPW Document 129 Filed 10/23/15 Page 7 of 26

I have determined that approval of this mining plan modification will not have a significant impact on the quality of the human environment. The environmental analysis entitled ENVIRONMENTAL ASSESSMENT FOR SPRING CREEK COAL LEASE MODIFICATION MTM94378 (November 2006) prepared by BLM with OSM as a cooperating agency and other environmental documents noted in the Finding of No Significant Impact (FONSI), describe the impacts that may result from approval of this mining plan modification and its alternatives.

AR 10. Despite the representation above, no "environmental documents" other than the 2006 EA were noted in the 2012 FONSI.

On June 26, 2012, the Director of OSM recommended to the Acting

Assistant Secretary for Land and Minerals Management that the

proposed mining plan modification be approved. AR 3. On June 27,

2012, the Assistant Secretary of the Interior approved the mining plan

modification. AR 191-198.

The mining plan amendment extended surface coal mining operations onto federal lease MTM 94378 for the first time. The expansion: (1) increases the permit area by 2,042 acres, to a total of 9,103 acres; (2) increases surface disturbance at the mine by 1,224 acres; (3) increases the number of acres of federal coal mined to 1,118; (4) adds an additional 117 million tons of federal coal; and (5) extends the mine's life by an additional 10.9 years, through 2022. *See AR 8; ECF 91 at 6, 97* at 14–15. Case 1:14-cv-00013-SPW Document 129 Filed 10/23/15 Page 8 of 26

II. PARTIES' ARGUMENTS

Collectively, the Plaintiffs argue that the approval of the Mining Plan Amendment violated the Administrative Procedure Act ("APA"), 5 U.S.C. §§ 701 *et seq.*, and the National Environmental Policy Act ("NEPA"), 42 U.S.C. §§ 4321 *et seq.*, because OSM failed to provide notice of its FONSI to the public and it failed to take the requisite hard look as required by NEPA. *ECF 76-1* at 8; *ECF 78-1* at 9.

More specifically, NPRC argues that: (1) the U.S. Secretary of the Interior ("Secretary") failed to provide public notice of the decision to approve the mining plan amendment and failed to provide an opportunity for public participation in the NEPA process; and (2) the Secretary failed to take the required "hard look" at the impacts of the mining plan expansion to land and water resources by authorizing the mine expansion in light of the mine's failure to achieve successful, contemporaneous reclamation in the past, and by relying on an outdated EA in approving the expansion. *ECF 22–34*.

WildEarth argues that OSM failed to provide notice of its decision or an opportunity for public involvement in the NEPA process, *ECF* 78-1 at 17–21, and failed to take a hard look at the direct impacts to air quality from mine expansion by: (1) not assessing whether any changes

Case 1:14-cv-00013-SPW Document 129 Filed 10/23/15 Page 9 of 26

affecting air quality had occurred in the intervening years, *id.* at 22–25; (2) not analyzing air quality impacts under NEPA distinct from the State, *id.* at 25–27; and (3) failing to supplement the EA's air quality analysis to consider new standards from $PM_{2.5}$ emissions,⁴ ozone emissions, and nitrogen dioxide ("NO₂") emissions, *id.* at 27–32. Finally, WildEarth argues that OSM failed to take a hard look at indirect impacts to air quality from coal combustion. *Id.* at 32–35.

In support of their motion for summary judgment, the Federal Defendants argue that Plaintiffs' air quality and reclamation claims are waived because WildEarth did not alert the agency to its air quality concerns and NPRC did not alert the agency to its concerns until filing this action. *ECF* 97 at 20–24. They argue that Plaintiffs could have taken steps to participate in the proceedings but, by failing to do so, they waived their air quality and reclamation claims. *Id.* at 24.

Next, Federal Defendants argue that Plaintiffs' claims lack merit because: (1) Federal Defendants complied with NEPA's public participation requirements because there was no obligation to circulate its FONSI for comments and circumstances here do not trigger any requirement to formally notify the public, *id.* at 24–28, 44–46; (2) NEPA

⁴ Particulate matter less than 10 microns in diameter ("PM_{2.5}").

Case 1:14-cv-00013-SPW Document 129 Filed 10/23/15 Page 10 of 26

does not require analysis of combustion impacts because it is too speculative and beyond the scope of the agency's responsibilities, *id.* at 28–33; (3) OSM's analysis of air quality impacts is adequate, *id.* at 33– 39; and (4) the EA's consideration of reclamation issues was adequate and Plaintiffs misstate actual progress of reclamation and failed to identify any reclamation violations. *Id.* at 39–42.

Defendant-Intervenors add that: (1) WildEarth fails to recognize that OSM's obligations are circumscribed by other legal requirements governing the development of federally leased coal, *id.* at 26–27; and (2) a change in environmental laws, such as National Ambient Air Quality Standards ("NAAQS"), does not require a new NEPA review because the standards do not constitute new information, nor do they provide a seriously different picture of the environmental landscape, as would require supplementation. *Id.* at 33.

Regarding Plaintiffs' contemporaneous reclamation argument, the State argues that bond release status is not an accurate indicator for evaluating the success of contemporaneous reclamation, nor do Plaintiffs correctly state how such reclamation is measured, and that the EA thoroughly considered the impacts of reclamation. *ECF 89*, 14–17.

-10-

Case 1:14-cv-00013-SPW Document 129 Filed 10/23/15 Page 11 of 26

In response, WildEarth argues that it did not waive its claims because there are no statutory exhaustion requirements in NEPA and because OSM provided no opportunity for participation in its NEPA process. *ECF 100* at 22–24.

NPRC argues that the Secretary's decision to shut out impacted local communities and then suggest that the same communities have "waived" their ability to raise and protest legitimate concerns is capricious and arbitrary. *ECF 101* at 9.

III. STANDARD OF REVIEW

The Administrative Procedure Act ("APA") provides the authority for a court's review of agency decisions under NEPA. 5 U.S.C. §§ 701 *et seq.*; *Barnes v. U.S. Dept. of Transp.*, 655 F.3d 1124, 1132 (9th Cir. 2011). Under the APA, a court may set aside an agency action only if it is "arbitrary, capricious, an abuse of discretion, or otherwise not in accordance with law." *Barnes*, 655 F.3d at 1132 (quoting 5 U.S.C. § 706(2)(A)). In APA actions, the court's review is based on the agency's administrative record. *See Lujan v. Nat'l Wildlife Fed'n*, 497 U.S. 871, 883-84 (1990).

Under this standard, the court's role is to determine whether the agency's record supports the agency's decision as a matter of law. An

-11-

Case 1:14-cv-00013-SPW Document 129 Filed 10/23/15 Page 12 of 26

agency decision is arbitrary and capricious where it "relied on factors Congress did not intend it to consider, entirely failed to consider an important aspect of the problem, or offered an explanation that runs counter to the evidence before the agency [at the time of its decision] or is so implausible that it could not be ascribed to a difference in view of the product of agency expertise." *Lands Council v. McNair*, 537 F.3d 981, 987 (9th Cir. 2008).

A review of an agency's decision not to prepare an EIS requires a court to "determine whether the agency has taken a 'hard look' at the consequences of its actions, 'based [its decision] on consideration of the relevant factors,' and provided a 'convincing statement of reasons to explain why a project's impacts are insignificant." *Id.* (quoting *Envtl. Prot. Info. Ctr. v. U.S. Forest Serv.*, 451 F.3d 1005, 1009 (9th Cir.2006)).

IV. DISCUSSION

NEPA is "our basic national charter for protection of the environment." 40 C.F.R. § 1500.1(a). It establishes "a 'national policy [to] encourage productive and enjoyable harmony between man and his environment,' and was intended to reduce or eliminate environmental damage and promote 'the understanding of the ecological systems and

-12-

Case 1:14-cv-00013-SPW Document 129 Filed 10/23/15 Page 13 of 26

natural resources important to' the United States." Dept. of Transp. v. Public Citizen, 541 U.S. 752, 756–757 (2004) (quoting 42 U.S.C. § 4321).

NEPA is a procedural statute that does not "mandate particular results but simply provides the necessary process to insure that federal agencies take a hard look at the environmental consequences of their actions." *High Sierra Hikers Ass'n v. Blackwell*, 390 F.3d 630, 639–40 (9th Cir. 2004) (internal citations omitted); *Robertson v. Methow Valley Citizens Council*, 490 U.S. 332, 351 (1989) (NEPA "prohibits uninformed—rather than unwise—agency action"). NEPA requires government agencies to "consider every significant aspect of the environmental impact of a proposed action." *Baltimore Gas & Elec. Co. v. NRDC*, 462 U.S. 87, 97 (1983). NEPA also requires that relevant information be made available to the public so that they "may also play a role in both the decision making process and the implementation of that decision." *Robertson*, 490 U.S. at 349.

While courts must "strictly interpret the procedural requirements in NEPA and the CEQ [Counsel of Environmental Quality] regulations," *Churchill County v. Norton*, 276 F.3d 1060, 1071 (9th Cir.2001), courts must "be mindful to defer to agency expertise, particularly with respect to scientific matters within the purview of the agency." *Klamath*–

-13-

Case 1:14-cv-00013-SPW Document 129 Filed 10/23/15 Page 14 of 26

Siskiyou Wildlands Center v. Bureau of Land Mgt., 387 F.3d 989, 993 (9th Cir. 2004) (internal citations omitted.) The standard of review is "highly deferential" and the courts must defer to an agency's decision that is "fully informed and well-considered", being careful not to substitute the court's judgment for that of the agency experts. *Blue Mountains Biodiversity Project v. Blackwood*, 161 F.3d 1208, 1211 (9th Cir. 1998). See also Greenpeace Action v. Franklin, 14 F.3d 1324, 1332 (9th Cir. 1993).

A. APPLICABLE DOI STATUTES AND REGULATIONS

The Mineral Leasing Act authorizes the Secretary to manage the leasing of public lands for developing deposits of coal and other minerals. *See generally* 30 U.S.C. §§ 181-287; 42 U.S.C. §§ 1701-1787. Prior to taking any action on a leasehold which might cause a significant disturbance of the environment, a coal lessee must submit for the Secretary's approval an operation and reclamation plan. 30 U.S.C § 207(c).

The Surface Mining Control and Reclamation Act, 30 U.S.C. §§ 1201 *et seq.*, requires that environmental impacts from surface mining be minimized and that mined lands be fully reclaimed. The Department

-14-

Case 1:14-cv-00013-SPW Document 129 Filed 10/23/15 Page 15 of 26

of Interior has adopted comprehensive regulations to accomplish these goals. See 30 C.F.R. §§ 700 et seq. Although the regulations contemplate a system of cooperative federalism, the Secretary may not delegate to any State authority to approve mining plans or modifications thereto, nor may the Secretary delegate to any State the authority to comply with NEPA. 30 C.F.R. § 745.13(b), (i). Even if a state has a cooperative agreement with the Secretary regarding surface coal mining, approval of a mining plan or a mining plan modification remains with the Secretary and is not delegable. 30 U.S.C. § 1273(c) ("Nothing in this subsection shall be construed as authorizing the Secretary to delegate to the States his duty to approve mining plans on Federal Lands...."). Prior to the Secretary's decision on mining plan applications, OSM prepares and submits a decision document recommending approval, disapproval, or conditional approval of the mining plan. 30 C.F.R. § 746.13.

The Council of Environmental Quality ("CEQ") regulations allow the preparation of an EA, a more limited document than an EIS, if the agency makes a finding of no significant impact. 40 C.F.R. § 1501.4(e). The EA is to be a concise public document that briefly provides

-15-

Case 1:14-cv-00013-SPW Document 129 Filed 10/23/15 Page 16 of 26

"sufficient evidence and analysis for determining whether to prepare an [EIS] or a [FONSI]." 40 C.F.R. § 1508.9(a). A FONSI should briefly describe why the action will not have a significant effect on the human environment. It must include the environmental assessment or a summary of it and must note any other documents related to it. 40 C.F.R. § 1508.13. *See Public Citizen*, 541 U.S. at 757–58. An EA and associated FONSI must be made available to the affected public. 40 C.F.R. §§ 1501.4(e)(1), 1506.6(b); 43 C.F.R. § 46.305(c).

An agency may prepare an EA "to decide whether the environmental impact of a proposed action is significant enough to warrant preparation of an EIS." *Blue Mountains Biodiversity Project*, 161 F.3d at 1212 (*quoting* 40 C.F.R. § 1508.9). EAs may "tier" to earlier NEPA documents, but tiering does not eliminate the need to "summarize the issues discussed in the broader statement and incorporate discussions from the broader statement by reference," concentrating "on the issues specific to the subsequent action." 40 C.F.R. §§ 1502.20, 1508.28. When existing environmental analyses prepared pursuant to NEPA and CEQ regulations are used in their entirety, the "supporting record must include an evaluation of whether new circumstances, new

-16-

Case 1:14-cv-00013-SPW Document 129 Filed 10/23/15 Page 17 of 26

information or changes in the action or its impacts not previously analyzed may result in significantly different environmental effects." 43 C.F.R. § 46.120(c). See also Western Watersheds Project v. Lueders, 2015 WL 4773871 (D. Nev. Aug. 13, 2015) (holding EA sufficient where BLM did not simply tier to previous plans, but also discussed "past, present, and reasonably foreseeable future actions" in its EA and "implemented specific mitigation methods to be utilized"). When using tiered documents, the agency must "include a finding that the conditions and environmental effects described in the broader NEPA document are still valid or address any exceptions." 43 C.F.R. § 46.140.

B. <u>FEDERAL DEFENDANTS FAILED TO GIVE</u> <u>REQUIRED PUBLIC NOTICE</u>

NEPA procedures ensure that the agency will "inform the public that it has indeed considered environmental concerns in its decision making process." *Baltimore Gas and Elec. Co.*, 462 U.S. at 97. CEQ regulations require public involvement to the extent practicable in preparing an EA. 40 C.F.R. § 1501.4(b). The Department of Interior's regulations require that a bureau or office within the Department "notify the public of the availability of an environmental assessment and any associated [FONSI] once they have been completed." 43 C.F.R. §§

Case 1:14-cv-00013-SPW Document 129 Filed 10/23/15 Page 18 of 26

46.30, 46.305(c). Although the Ninth Circuit has "not established a minimum level of public comment and participation required by the regulations governing the EA and FONSI process," it has found that "a complete failure to involve or even inform the public about an agency's preparation of an EA and a FONSI" violates these regulations. *Citizens for Better Forestry v. U.S. Dept. of Agric.*, 341 F.3d 961, 970 (9th Cir. 2003). "An agency, when preparing an EA, must provide the public with sufficient environmental information, considered in the totality of circumstances, to permit members of the public to weigh in with their views and thus inform the agency decision-making process." *Bering Strait Citizens for Responsible Resource Dev. v. U.S. Army Corps of Engineers*, 524 F.3d 938, 953 (9th Cir. 2008).

The administrative record here includes no suggestion of public notice by the Federal Defendants of the FONSI. Although the Federal Defendants argue that they placed the documents in a reading room in a Denver high-rise office building (*ECF 97* at 18), they acknowledge that they gave the public no notice that the document had been placed there. And, as counsel for the Federal Defendants acknowledged at the hearing, there is no indication in the Administrative Record that the FONSI actually was placed in a reading room in Denver. *Tr. at 130*.

-18-

Case 1:14-cv-00013-SPW Document 129 Filed 10/23/15 Page 19 of 26

This contention is merely asserted, without citation, in the Defendants' briefs. See ECF 97 at 18.

OSM made no effort to inform or involve the public in its decisions at issue. No notice was provided to the public regarding the existence of the FONSI, nor any notice indicating that it was placed in a reading room for public review. Under the applicable standards, the Court finds that this complete lack of notice violates the public participation and notice provisions of NEPA, and thus the Court recommends that Plaintiffs' motions be granted based on a lack of public notice.

C. <u>FEDERAL DEFENDANTS FAILED TO TAKE THE</u> <u>REQUIRED "HARD LOOK"</u>

As noted, if an agency decides that an EIS is not necessary based on an EA, the agency must issue a FONSI to briefly present the reasons why the proposed agency action will not have a significant impact on the environment. *Public Citizen*, 541 U.S. at 757–758. In reviewing a decision not to prepare an EIS, courts determine, under the arbitrary and capricious standard, "whether the agency has taken a 'hard look' at the consequences of its actions, based [its decision] on a consideration of the relevant factors, and provided a convincing statement of reasons to explain why a project's impacts are insignificant.'" *In Def. of Animals*,

-19-

Case 1:14-cv-00013-SPW Document 129 Filed 10/23/15 Page 20 of 26

Dreamcatcher Wild Horse and Burro Sanctuary v. U.S. Dept. of Int., 751 F.3d 1054, 1068 (9th Cir. 2014) (quoting Envtl. Prot. Info. Ctr., 451 F.3d at 1009).

Plaintiffs argue that OSM failed to analyze the mine expansion's effects on air quality, coal combustion, or reclamation. Because the FONSI itself fails to explain how OSM, in 2012, gave a hard look at the consequences of approving the mining plan amendment, the Court must agree. The FONSI, without any elaboration or explanation, simply states only the conclusion that it is based on the 2006 EA, which "has been independently evaluated by OSM and determined to assess the environmental impacts of the proposed action adequately and accurately and to provide sufficient evidence and analysis for this finding of no significant impact." $AR \ 16$. It does not explain, for example, why a sixyear-old document can be exclusively relied upon in this regard, particularly when that earlier document expressly stated that it was not analyzing site-specific mining or reclamation plans. See supra at 4-5.

Applying the applicable standards, the Court concludes that such conclusory statements do not comply with governing laws and regulations summarized above. Although the 2006 EA was attached to the FONSI, there is no indication as to why and how an EA created

-20-

Case 1:14-cv-00013-SPW Document 129 Filed 10/23/15 Page 21 of 26

before the mining plan amendment application was filed properly analyzes its effects. Based on the lack of the required non-delegable environmental analysis in the NEPA documents at issue here, the Court recommends that Plaintiffs' motions be granted to the extent that they argue OSM failed to take a hard look under NEPA at their recommended approval of the SCC mining plan amendment.

D. WAIVER

Defendants and Intervenors argue that Plaintiffs' did not alert the agency to its concerns early enough to provide a meaningful opportunity to rectify the alleged violations. *ECF 97* at 21; *ECF 93-1* at 24; *ECF 89* at 18.

In Department of Transportation v. Public Citizen, the Court highlighted the general principle that anyone challenging an agency's compliance with NEPA "must 'structure their participation so that it . . . alerts the agency to the [parties'] position and contentions' in order to allow the agency to give the issue meaningful consideration." 541 U.S. at 764 (quoting Vermont Yankee Nuclear Power Corp. v. Natural Resources Defense Council, Inc., 435 U.S. 519, 553 (1978)). The Ninth Circuit, however, has "declined to adopt a broad rule which would require participation in agency proceedings as a condition precedent to seeking

-21-

Case 1:14-cv-00013-SPW Document 129 Filed 10/23/15 Page 22 of 26

judicial review of an agency decision." 'Ilio'ulaokalani Coalition v. Rumsfeld, 464 F.3d 1083, 1092 (9th Cir. 2006) (internal quotations omitted). In 'Illio'ulaokalani Coalition, the court emphasizes the primary responsibility for NEPA compliance remains with the agency and that "an EA's or EIS' flaws might be so obvious that there is no need for a commentator to point them out specifically in order to preserve its ability to challenge a proposed action." Id. (quoting Public Citizen, 541 U.S. at 765).

Here, Plaintiffs could not waive their objections where the Federal Defendants failed to inform the public of its NEPA process. Though the Plaintiffs' arguments, if made at an earlier stage of the proceedings to either the State or to BLM, might have alerted OSM to their concerns, Plaintiffs cannot have waived claims against these Federal Defendants that they were not able to bring earlier due to a lack of public notice. Thus, the Court recommends that the Defendants' waiver argument be denied.

E. <u>REMEDY</u>

Having found Federal Defendants in violation of NEPA, it is necessary to determine the appropriate remedy. The Plaintiffs' Complaints each request the Court to vacate the mining plan approval

-22-

Case 1:14-cv-00013-SPW Document 129 Filed 10/23/15 Page 23 of 26

pending Federal Defendants' compliance with NEPA. *ECF 40* at 19–21; *NPRC*, No. CV-14-103-BLG-SPW-CSO, *ECF 1*. SCC is prohibited from operating without a mining plan approval, so mine operations would have to be suspended pending NEPA compliance.⁵

While vacating the mining plan approval is an available remedy under the APA, a court is not required to vacate every unlawful agency action. *Natl. Wildlife Federation v. Espy*, 45 F.3d 1337, 1343 (9th Cir. 1995). Because a remedy is controlled by principles of equity, a court may remand without vacatur to allow the agency action to remain in force until the action can be considered or replaced. *Humane Soc. of U.S. v. Locke*, 626 F.3d 1040, 1053 n.7 (9th Cir. 2010). To determine whether a procedurally invalid agency decision should be left in place or vacated, the Ninth Circuit has found that courts should consider "how serious the agency's errors are and the disruptive consequences of an interim change that may itself be changed." *California Communities Against Toxics v. U.S. E.P.A.*, 688 F.3d 989, 992 (9th Cir. 2012) (internal quotation omitted).

⁵ At the hearing, counsel for NPRC appeared to amend this position by stating: "It is not the intention of my clients to shut down this mine operation. Tr. at 119.

Case 1:14-cv-00013-SPW Document 129 Filed 10/23/15 Page 24 of 26

The Secretary's decision to approve the mining plan amendment at issue here was the result of a long application process involving multiple state and federal agencies. A vacatur at this point, seven years after the initial application for the mining plan amendment was filed and three years after its approval, would have detrimental consequences for SCC and its employees, for the State of Montana, and for other agencies involved in this process. *See, e.g., Tr. at 106-109.* Not only production at the mine, but also reclamation and remediation efforts, would come to a halt. Additionally, a vacatur may result in duplication of efforts regarding the State permitting process, which was accomplished in what appears to be a correct and thorough manner, with proper notice. Equity warrants a decision to allow the mining plan amendment approval to remain in force, provided that Federal Defendants must correct the errors in its NEPA process.

Based on the circumstances of this case, the Court recommends that vacatur be deferred for a period of 180 days from the date of a final order on the pending motions for summary judgment. The Court further recommends that Federal Defendants, during this time period, be required to correct the NEPA violations by preparing an updated environmental assessment, taking a hard look at the direct and indirect

-24-

Case 1:14-cv-00013-SPW Document 129 Filed 10/23/15 Page 25 of 26

environmental effects of the SSC mining plan amendment, and complying with applicable public notice and participation requirements. See Ctr. for Biological Diversity v. Nat'l Highway Traffic Safety Admin., 538 F.3d 1172, 1225 (9th Cir. 2008) ("If ... an EA is so procedurally flawed that we cannot determine whether the proposed rule or project may have a significant effect, the court should remand for the preparation of a new EA"). See also Wildearth Guardians v. U.S. Office of Surface Mining, Reclamation and Enforcement, et al., 2015 WL 2207834 (D. Colo. May 8, 2015) (remanding case to OSM to take a hard looks at environmental effects of mining plan revision and to provide public notice and opportunity for public involvement before reaching its decisions).

The Court additionally recommends that Plaintiffs be awarded reasonable attorney's fees under the Equal Access to Justice Act, 28 U.S.C. § 2412, because there are no special circumstances here to make such an award unjust, and because the position of the Federal Defendants was not substantially justified.

V. <u>CONCLUSION</u>

Based on the foregoing, IT IS RECOMMENDED that Defendants' and Defendant-Intervenors' summary judgment motions (*ECF 97, 93*,

-25-

Case 1:14-cv-00013-SPW Document 129 Filed 10/23/15 Page 26 of 26

and 89) be DENIED, and Plaintiffs' summary judgment motions (ECF 76 and 78) be GRANTED in part, as set forth herein.

NOW, THEREFORE, IT IS ORDERED that the Clerk shall serve a copy of the Findings and Recommendations of United States Magistrate Judge upon the parties. The parties are advised that pursuant to 28 U.S.C. § 636, any objections to the findings and recommendations must be filed with the Clerk of Court and copies served on opposing counsel within fourteen (14) days after entry hereof, or objection is waived.

DATED this 23rd day of October, 2015.

<u>/s/ Carolyn S. Ostby</u> United States Magistrate Judge

-26-

Appendix A

Case 1:14-cv-00013-SPW Document 135	Filed 01/21/16 Page 1 OFILED
IN THE UNITED STATES I FOR THE DISTRICT O BILLINGS DIV	F MONTANA
WILDEARTH GUARDIANS,	CV 14-13-BLG-SPW
Plaintiff,	
vs.	OPINION and ORDER
U.S. OFFICE OF SURFACE MINING, RECLAMATION AND ENFORCEMENT, AL KLEIN, in his official capacity as Western Regional Director of the Office of Surface Mining Reclamation and Enforcement, Denver, Colorado, and SALLY JEWELL, in her capacity as U.S. Secretary of the Interior,	
Defendants,	
and	
STATE OF MONTANA, SPRING CREEK COAL LLC, NATIONAL MINING ASSOCIATION,	
Defendant-Intervenors.	
NORTHERN PLAINS RESOURCE COUNCIL INC., WESTERN ORGANIZATION OF RESOURCE COUNCILS INC,	CV 14-103-BLG-SPW
Plaintiffs,	
vs.	
SALLY JEWELL, in her official capacity as U.S. Secretary of the Interior, U.S. OFFICE	
1	-

Case 1:14-cv-00013-SPW Document 135 Filed 01/21/16 Page 2 of 10

OF SURFACE MINING RECLAMATION AND ENFORCEMENT,

Defendants,

and

STATE OF MONTANA, SPRING CREEK COAL LLC, NATIONAL MINING ASSOCIATION,

Defendant-Intervenors.

Plaintiffs WildEarth Guardians ("WildEarth") and Northern Plains Resource Council and Western Organization of Resource Councils (collectively "Northern Plains") initiated these actions after the Federal Defendants approved a mining plan modification for the Spring Creek Mine. WildEarth, Northern Plains, Defendant-Intervenor State of Montana ("State"), Defendant-Intervenors Spring Creek Coal LCC and the National Mining Association (collectively "Spring Creek"), and the Federal Defendants have moved for summary judgment.

On October 23, 2015, United States Magistrate Judge Carolyn Ostby issued Findings and Recommendations on the pending motions. In the Findings and Recommendations, Judge Ostby concluded that the Office of Surface Mining Reclamation and Enforcement ("OSMRE") violated the public participation and notice provisions of the National Environmental Policy Act ("NEPA") by not notifying the public of a Finding of No Significant Impact ("FONSI"). Judge Ostby also concluded that OSMRE failed to take the requisite "hard look" at the

2

Case 1:14-cv-00013-SPW Document 135 Filed 01/21/16 Page 3 of 10

consequences of approving the mining plan amendment. Judge Ostby further found that because of the lack of public notice, WildEarth and Northern Plains did not waive their objections. Because of these NEPA violations, Judge Ostby recommends that this Court grant in part the motions filed by WildEarth and Northern Plains and deny the motions filed by the Federal Defendants, the State, and Spring Creek. To remedy the NEPA violations, Judge Ostby recommends that this Court defer vacating the mining plan approval for 180 days to allow the Federal Defendants to correct the NEPA violations.

Spring Creek, the Federal Defendants, and the State timely objected and are therefore entitled to de novo review of the specified findings or recommendations to which they object. 28 U.S.C. § 636(b)(1). Spring Creek objects to four of Judge Ostby's conclusions. First, Spring Creek argues that the Federal Defendants' failure to notify the public about the FONSI was harmless error. Second, Spring Creek argues that Judge Ostby erred by not examining the entire administrative record when she determined that the OSMRE failed to take a "hard look." Third, Spring Creek argues that WildEarth and Northern Plains waived their right to challenge the OSMRE's approval of the mining plan amendment. Fourth, Spring Creek objects to Judge Ostby's proposed remedy. The State and Federal Defendants do not challenge Judge Ostby's conclusions regarding the NEPA violations, but object to the proposed remedy.

3

Case 1:14-cv-00013-SPW Document 135 Filed 01/21/16 Page 4 of 10

The Court will address each objection separately. For the following reasons, this Court adopts the Findings and Recommendations with one exception. The Court modifies the Federal Defendants' deadline to correct the NEPA violations from 180 days to 240 days. Because the parties are familiar with the procedural and factual background of this case, it will not be restated here.

I. Harmless Error

Spring Creek argues that Judge Ostby erred by not applying the harmless error rule to OSMRE's failure to provide public notice of the completed FONSI. Spring Creek contends that even if OSMRE had notified the public, OSMRE still would have approved the mining plan modification. The Court disagrees with Spring Creek and finds that the lack of public notification was not harmless.

One of NEPA's "twin aims" is to ensure "that the agency will inform the public that it has indeed considered environmental concerns in its decision making process." *Baltimore Gas & Elec. Co. v. Nat. Res. Def. Council, Inc.*, 462 U.S. 87, 97 (1983). An error cannot be harmless if it prevents "a proper, thorough, and public evaluation of the environmental impact of the Project." *Lands Council v. Powell*, 395 F.3d 1019, 1037 n. 25 (9th Cir. 2005). While an administrative decision should not be vacated based on a "trivial violation," 40 C.F.R. § 1500.3, a trivial violation is one that "does not frustrate NEPA's twin goals of ensuring that the decision-maker was otherwise fully informed as to the environmental

Case 1:14-cv-00013-SPW Document 135 Filed 01/21/16 Page 5 of 10

consequences of the proposed action and that members of the public had sufficient information with respect to the omitted topic." *Sierra Club v. Bosworth*, 199 F. Supp. 2d 971, 986 (N.D. Cal. 2002) (quoting *Laguna Greenbelt v. Department of Transportation*, 42 F.3d 517, 527 (9th Cir.1994)).

Regulation required the Federal Defendants to notify the public of the completed FONSI. 43 C.F.R. § 46.305(c). No party contests that the Federal Defendants did not comply with that regulation. Failure to provide public notice of a completed FONSI not only violated 43 C.F.R. § 46.305(c), but also prevented a public evaluation of OSMRE's decision to issue the FONSI. Since one of NEPA's purposes is to keep the public informed of environmental decisions, failing to publicize the completed FONSI cannot be harmless error. *Lands Council*, 395 F.3d at 1037 n. 25.

II. The "Hard Look"

Spring Creek argues that Judge Ostby erred by failing to examine the entire record before OSMRE when she concluded that the agency did not take the requisite "hard look." This Court disagrees and finds that Judge Ostby correctly concluded that OSMRE failed to take a hard look at the mining plan amendment under NEPA.

An agency's decision may be upheld only "on the basis articulated by the agency itself." *Motor Vehicle Mfrs. Ass'n of U.S., Inc. v. State Farm Mut. Auto.*

Case 1:14-cv-00013-SPW Document 135 Filed 01/21/16 Page 6 of 10

Ins. Co., 463 U.S. 29, 50 (1983). If the grounds stated in the agency decision are inadequate, courts cannot substitute any alternative grounds to support the finding. *Ctr. for Biological Diversity v. Kempthorne*, 466 F.3d 1098, 1103 (9th Cir. 2006). Here, the only information that OSMRE cited in the FONSI was the Environmental Assessment ("EA") prepared in 2006. AR 16. However, the Bureau of Land Management specifically stated in the EA that it does not authorize mining operation by issuing a lease. AR 27. Instead, the EA noted that:

After a lease has been issued but prior to mine development, the lessee must file a permit application package with the MDEQ and Office of Surface Mining Reclamation and Enforcement (OSMRE) for a surface mining permit and approval of the Mineral Leasing Act of 1920 (MLA) mining plan. An analysis of a detailed site-specific mining and reclamation plan occurs at that time.

Id. By relying on a document that specifically did not analyze "a detailed sitespecific mining and reclamation plan," OSMRE did not provide "a convincing statement of reasons to explain why [the] project's impacts are insignificant." *In Def. of Animals, Dreamcatcher Wild Horse & Burro Sanctuary v. U.S. Dep't of Interior*, 751 F.3d 1054, 1068 (9th Cir. 2014). If OSMRE relied upon other information in rendering its decision, it did not say so in the FONSI. The Court is precluded from speculating what other information OSMRE may have looked to prior to issuing the FONSI. Accordingly, the Court agrees with Judge Ostby that based on the administrative record, OSMRE failed to take the requisite hard look. Case 1:14-cv-00013-SPW Document 135 Filed 01/21/16 Page 7 of 10

III. Waiver

Spring Creek argues that WildEarth and Northern Plains waived their right to challenge the nonpublication of the FONSI by not participating in the administrative process leading to the mining plan's approval. A party may forfeit the opportunity to challenge an agency decision by not raising it during the administrative process. *Dep't of Transp. v. Pub. Citizen*, 541 U.S. 752, 764-65 (2004). However, OSMRE's lack of public notification of the FONSI prevented WildEarth and Northern Plains from raising their concerns. WildEarth and Northern Plains' absence from other aspects of the approval process does not prohibit their ability to challenge the FONSI. Since WildEarth and Northern Plains never had the opportunity to object to the FONSI, they could not have waived their right to challenge it.

IV. Remedy

As noted above, Judge Ostby recommends that this Court defer the vacatur of the mining plan amendment for 180 days. During that time period, Judge Ostby recommends that this Court allow the Federal Defendants to correct the NEPA deficiencies. Spring Creek and the State object to the automatic vacatur after the 180-day period and argue that this Court should later consider an appropriate remedy if the process is not completed after 180 days. The Federal Defendants ask for 240 days to complete a corrective NEPA analysis.

7

Case 1:14-cv-00013-SPW Document 135 Filed 01/21/16 Page 8 of 10

While WildEarth supports Judge Ostby's 180-day deadline, Northern Plains suggests a different course of action. Northern Plains recommends that this Court allow the Federal Defendants 240 days to complete the process. To ensure that OSMRE is making progress, Northern Plains suggests that the Court require monthly status reports. Northern Plains also would allow the Federal Defendants to seek leave to extend the 240-day deadline upon a showing of good cause. Good cause would include unforeseen circumstances or a decision to complete an Environmental Impact Statement.

The Court agrees with Northern Plains. Given the Federal Defendants' representations, 240 days is a more realistic deadline. Further, the Court finds that it would be appropriate to allow the Federal Defendants an opportunity to show good cause to extend the deadline. The Court cautions that the deadline will not automatically be extended; the Federal Defendants must make a showing that they have diligently attempted to complete the process within 240 days and subsequent developments have delayed the process.

V. Conclusion

For the foregoing reasons, IT IS HEREBY ORDERED:

1. With the exception of the proposed remedy, Judge Ostby's Findings and Recommendations (Doc. 129) are ADOPTED.

Case 1:14-cv-00013-SPW Document 135 Filed 01/21/16 Page 9 of 10

 WildEarth's and Northern Plains' summary judgment motions (Docs. 76 and 78) are GRANTED IN PART as set forth in the Findings and Recommendations.

3. Spring Creek's, the Federal Defendants', and the State's summary judgment motions (Docs. 89, 93, and 97) are DENIED.

4. Vacatur of the mining plan amendment is deferred for a period of 240 days. During that time period, the Federal Defendants shall correct the NEPA violations by preparing an updated environmental assessment, taking a hard look at the direct and indirect environmental effects of the mining plan amendment, and complying with the applicable public notice and participation requirements. The Federal Defendants may seek leave to extend the 240-day deadline upon a showing of good cause.

5. The Federal Defendants shall file monthly status reports by the last business day of each month during the 240-day time period. The first status report is due February 29, 2016.

6. WildEarth and Northern Plains are awarded reasonable attorney's fees under the Equal Access to Justice Act, 28 U.S.C. § 2412. Case 1:14-cv-00013-SPW Document 135 Filed 01/21/16 Page 10 of 10

DATED this 2/day of January, 2016.

. Watter SUSAN P. WATTERS

United States District Judge

10

APPENDIX B

STANDARD and SPECIAL LEASE STIPULATIONS DEVELOPED for LEASE BY APPLICATION TRACTS

SPECIAL STIPULATIONS - In addition to observing the general obligations and standards of performance set out in the current regulations, the lessee shall comply with and be bound by the following stipulations. These stipulations are also imposed upon the lessee's agents and employees. The failure or refusal of any of these persons to comply with these stipulations shall be deemed a failure of the lessee to comply with the terms of the lease. The lessee shall require his agents, contractors and subcontractors involved in activities concerning this lease to include these stipulations in the contracts between and among them. These stipulations may be revised or amended, in writing, by the mutual consent of the lessor and the lessee at any time to adjust to changed conditions or to correct an oversight.

(a) CULTURAL RESOURCES -

(1) Before undertaking any activities that may disturb the surface of the leased lands, the lessee shall conduct a cultural resource intensive field inventory in a manner specified by the Authorized Officer of the BLM (hereinafter referred to as the Authorized Officer) on portions of the mine plan area, or exploration plan area, that may be adversely affected by lease-related activities and which were not previously inventoried at such a level of intensity. Cultural resources are defined as a broad, general term meaning any cultural property or any traditional lifeway value, as defined below:

Cultural property: a definite location of past human activity, occupation, or use identifiable through field inventory (survey), historical documentation, or oral evidence. The term includes archaeological, historic, or architectural sites, structure, or places with important public and scientific uses, and may include traditional cultural or religious importance to specified social and/or cultural groups. Cultural properties are concrete, material places, and things that are classified, ranked, and managed through the system of inventory, evaluation, planning, protection, and utilization.

Traditional lifeway value: the quality of being useful in or important to the maintenance of a specified social and/or cultural group's traditional systems of (a) religious belief, (b) cultural practice, or (c) social interaction, not closely identified with definite locations. Another group's shared values are abstract, nonmaterial, ascribed ideas that one cannot know about without being told. Traditional lifeway values are taken into account through public participation during planning and environmental analysis.

The cultural resources inventory shall be conducted by a qualified professional cultural resource specialist; i.e., archaeologist, anthropologist, historian, or historical architect, as appropriate and necessary, and approved by the Authorized Officer (BLM if the surface is privately owned). A report of the inventory and recommendations for protection of any cultural resources identified shall be submitted to the Western Regional Director of the Office of Surface Mining (hereinafter referred to as the Assistant Director) by the Authorized Officer. Prior to any on-the-ground cultural resource inventory, the selected professional cultural resource specialist shall consult with the BLM, the Northern Cheyenne Cultural Protection Board, and the Crow Historic and Cultural Committee. The purpose of this consultation will be to guide the work to be performed and to identify cultural properties or traditional lifeway values within the immediate and surrounding mine plan area. The lessee shall undertake measures, in accordance with instructions from the Assistant Director to protect cultural resources on the leased lands. The lessee shall not commence the surface-disturbing activities until permission to proceed is given by the Assistant Director in consultation with the Authorized Officer.

(2) The lessee shall protect all cultural resource properties within the lease area from lease related activities until the cultural resource mitigation measures can be implemented as part of an approved mining and reclamation plan or exploration plan.

(3) The cost of carrying out the approved site mitigation measures shall be borne by the lessee.

(4) If cultural resources are discovered during operations under this lease, the lessee shall immediately bring them to the attention of the Assistant Director, or the Authorized Officer if the Assistant Director is not available. The lessee shall not disturb such resources except as may be subsequently authorized by the Assistant Director. Within two (2) working days of notification, the Assistant Director will evaluate or have evaluated any cultural resources discovered and will determine if any action may be required to protect or preserve such discoveries. The cost of data recovery for cultural resources discovered during lease operations shall be borne by the surface managing agency unless otherwise specified by the Authorized Officer.

(5) All cultural resources shall remain under the jurisdiction of the United States until ownership is determined under applicable law.

(6) If Cultural Resource Site 24BH404 is disturbed, SCCC will be required to mitigate the loss the site of according the mitigation plan outlined in Appendix D.

(b) PALEONTOLOGICAL RESOURCES -

If a paleontological resource, either large and conspicuous, and/or of significant scientific value is discovered during construction, the find will be reported to the authorized officer immediately. Construction will be suspended within 250 feet of said find. An evaluation of the paleontological discovery will be made by a BLM approved professional paleontologist within five (5) working days, weather permitting, to determine the appropriate action(s) to prevent the potential loss of any significant paleontological value. Operations within 250 feet of such discovery will not be resumed until written authorization to proceed is issued by the Authorized Officer. The lessee will bear the cost of any required paleontological appraisals, surface collection of fossils, or salvage of any large conspicuous fossils of significant interest discovered during the operation.

(c) PUBLIC LAND SURVEY PROTECTION -

The lessee will protect all survey monuments, witness corners, reference monuments, and bearing trees against destruction, obliteration, or damage during operations on the lease areas. If any monuments, corners or accessories are destroyed, obliterated or damaged by this operation, the lessee will hire an appropriate county surveyor or registered land surveyor to reestablish or restore the monuments, corners, or accessories at the same locations, using surveying procedures in accordance with the "Manual of Surveying Instructions for the Survey of Public Lands of the United States." The survey will be recorded in the appropriate county records, with a copy sent to the authorized officer.

(d) RESOURCE RECOVERY AND PROTECTION PLAN (R2P2) -

Notwithstanding the approval of a resource recovery and protection plan (R2P2) by the BLM, lessor reserves the right to seek damages against the operator/lessee in the event (i) the operator/lessee fails to achieve maximum economic recovery (MER) [as defined at 43 CFR 3480.0-5.2(21)] of the recoverable coal reserves or (ii) the operator/lessee is determined to have caused a wasting of recoverable coal reserves. Damages shall be measured on the basis of the royalty that would have been payable on the wasted or unrecovered coal.

The parties recognize that under an approved R2P2, conditions may require a modification by the operator/lessee of that plan. In the event a coal bed or portion thereof is not to be mined or is rendered unmineable by the operation, the operator shall submit appropriate justification to obtain approval by the authorized officer to leave such reserves unmined. Upon approval by the authorized officer, such coal beds or portions thereof shall not be subject to damages as described above. Further, nothing in this section shall prevent the operator/lessee from exercising its right to relinquish all or a portion of the lease as authorized by statute and regulation.

In the event the authorized officer determines that the R2P2 as approved will not attain MER as the result of changed conditions, the authorized officer will give proper notice to the operator/lessee as required under applicable regulations. The authorized officer will order a modification if necessary, identifying additional reserves to be mined in order to attain MER. Upon a final administrative or judicial ruling upholding such an ordered modification, any reserves left unmined (wasted) under that plan will be subject to damages as described in the first paragraph under this section.

Subject to the right to appeal hereinafter set forth, payment of the value of the royalty on such unmined recoverable coal reserves shall become due and payable upon determination by the authorized officer that the coal reserves have been rendered unmineable or at such time that the lessee has demonstrated an unwillingness to extract the coal.

The BLM may enforce this provision either by issuing a written decision requiring payment of the Minerals Management Service (MMS) demand for such royalties, or by issuing a notice of non-compliance. A decision or notice of non-compliance issued by the lessor that payment is due under this stipulation is appealable as allowed by law.

(e) MULTIPLE MINERAL DEVELOPMENT

Operations will not be approved which, in the opinion of the authorized officer, would unreasonably interfere with the orderly development and/or production from a valid existing mineral lease issued prior to this one for the same lands.

The BLM realizes that coal mining operations conducted on Federal coal leases issued within producing oil and gas fields may interfere with the economic recovery of oil and gas; just as Federal oil and gas leases issued in a Federal coal lease area may inhibit coal recovery. BLM retains the authority to alter and/or modify the R2P2 for coal operations on those lands covered by Federal mineral leases so as to obtain maximum resource recovery.

(f) LAND USE

SCCC will be required to release the affected portions of Land Use Lease MTM-74913 if the lease by application is approved.

(g) RECLAMATION/WILDLIFE -

SCCC will be required to reclaim disturbed habitats within the areas designated as Unsuitable for Lease with Exceptions and Suitable with Stipulations back to wildlife habitat as outlined in the reclamation requirements of state and federal mine permits that would be revised as a result of approving the lease by application.

SCCC will be required to mitigate the loss of the prairie falcon eyrie in Section 14, T.8S., R.39E. according the mitigation plan outlined in Appendix C.

SCCC will be required to consult with the USFWS and secure a nest take permit for any golden eagle nests identified within the SCCC disturbance boundary. The take of the inactive nests would occur one year prior to disturbance of the site.

APPENDIX C

SPRING CREEK MINE OBSERVED WILDLIFE SPECIES LIST SPECIAL STATUS SPECIES AFFECTS DETERMINATIONS SUMMARY TABLES FOR FEDERAL LEASE MODIFICATION APPROVAL - MTM 94378

Appendix C

SPRING CREEK MINE OBSERVED WILDLIFE SPECIES LIST

MAMMALS	Historical Occurrence in Annual Monitoring Area (1994-2009)	2010	2011	2012	2013	2014 and/or 2015 Annual Area	2014 and/or 2015 Expanded Area
SHREWS							
Sorex species Sorex spp.	Once						
BATS					1		
Myotis species <i>Myoti</i> s spp.	Regularly	X*		X*	X*	X*	
Big brown bat Eptesicus fuscus	Unknown			X*	X*	X*	
Spotted bat Euderma maculatum	Unknown					X*	
Townsend's Big-eared Bat ¹ Corynorhinus townsendii	Never						
Eastern red bat Lasiurus borealis	Unknown			X*			
Hoary bat ² Lasiurus cinereus	Unknown			X*	X*	X*	
Little brown myotis ² Myotis lucifugus	Unknown			X*	X*	X*	
Silver-haired bat Lasionycteris noctivagans	Unknown			X*	X*	X*	
Western small-footed myotis Myotis ciliolabrum	Unknown			X*	X*	X*	
Long-eared myotis Myotis evotis	Unknown			X*	X*	X*	
Fringed myotis ² Myotis thysanodes	Unknown				X*	X*	
HARES AND RABBITS			•		1		
Cottontail species Sylvilagus spp.	Regularly	X*	X*	X*	X*	X*	X
White-tailed jackrabbit Lepus townsendii	Occasionally						
RODENTS		•					•
Least chipmunk Tamias minimus	Often	Х			X		
Yellow-bellied marmot Marmota flaviventris	Infrequently						
Thirteen-lined ground squirrel Spermophilus tridecemlineatus	Infrequently						X
Black-tailed prairie dog ^{1,2} Cynomys ludovicianus	Regularly	X	Х	×	X*	X*	X
Northern pocket gopher Thomomys talpoides	Regularly		x			х	

MAMMALS	Historical Occurrence in Annual Monitoring Area (1994-2009)	2010	2011	2012	2013	2014 and/or 2015 Annual Area	2014 and/or 2015 Expanded Area
Olive-backed pocket mouse Perognathus fasciatus	Rarely						
Ord's kangaroo rat Dipodomys ordii	Infrequently						
Beaver Castor canadensis	Once						Х
Plains harvest mouse Reithrodontomys montanus	Once						
Western harvest mouse Reithrodontomys megalotis	Once						
Deer mouse Peromyscus maniculatus	Infrequently		X			Х	X
Northern grasshopper mouse Onychomys leucogaster	Once						
Bushy-tailed woodrat Neotoma cinerea	Regularly						
Prairie vole Microtus ochrogaster	Twice					X*	
Muskrat Ondatra zibethicus	Once						
Porcupine Erethizon dorsatum	Regularly		X			Х	X
CARNIVORES							
Coyote Canis latrans	Regularly	X*	X	X	X*	X*	X
Red fox Vulpes vulpes	Infrequently			X*		X*	
Raccoon Procyon lotor	Twice						Х
Mink Mustela vison	Once						
Striped skunk Mephitis mephitis	Twice						
Badger Taxidea taxus	Occasionally		X			X*	
Mountain lion Puma concolor	Once					X*	
Bobcat Lynx rufus	Infrequently						
Black bear Ursus americanus	Twice			Х			X

BIRDS	Historical Occurrence in Annual Monitoring Area (1994-2009)	2010	2011	2012	2013	2014 and/or 2015 Annual Area	2014 and/or 2015 Expanded Area
LOONS AND GREBES		1	l	L	L		
Pied-billed grebe Podilymbus podiceps	Infrequently			X		X*	
Eared grebe Podiceps nigricollis	Rarely		X*				
Horned Grebe ² Podiceps auritus	Never						
Western grebe Aechmophorus occidentalis	Twice						
PELICANS			1				
American white pelican ² Pelecanus erythrothynchos	Rarely					X*	
CORMORANTS			1				
Double-crested cormorant Phalacrocorax auritus	Occasionally		X*			X*	
BITTERNS, HERONS, AND IBISES			1			1	1
Great blue heron ² Ardea herodias	Regularly	X*	X*	X		X*	
GEESE AND DUCKS							
Canada goose Branta canadensis	Regularly		X*	X*	X*	X*	Х
Green-winged teal Anas crecca	Regularly	X*	X*		X*		
Mallard Anas platyrhynchos	Regularly	X*	X*	X*	X*	X*	Х
Northern pintail Anas acuta	Rarely					X*	
Blue-winged teal Anas discors	Occasionally				X*	X*	X
Cinnamon teal Anas cyanoptera	Once		X*				
Northern shoveler Anas clypeata	Regularly			X*		X*	
Gadwall Anas strepera	Regularly	X*	X*	X*		X*	
American wigeon Anas americana	Regularly		X*	X*		X*	
Redhead Aythya americana	Infrequently		х				
Ring-necked duck Aythya collaris	Occasionally		X*		X*	X*	

BIRDS	Historical Occurrence in Annual Monitoring Area (1994-2009)	2010	2011	2012	2013	2014 and/or 2015 Annual Area	2014 and/or 2015 Expanded Area
Lesser scaup Aythya affinis	Infrequently					X*	
Greater scaup Aythya marila	Once						
Ruddy Duck Oxyura jamaicensis	Once					X*	
Common goldeneye Bucephala clangula	Twice						
Bufflehead Bucephala albeola	Rarely						
Hooded merganser Lophodytes cucullatus	Once		X*				
Common merganser Mergus merganser	Rarely						
DIURNAL RAPTORS							
Turkey vulture Cathartes aura	Regularly	X		X	X*	X*	X
Osprey Pandion haliaetus	Regularly	X*	X*	X*	X*	X*	Х
Bald eagle ^{1,2} Haliaeetus leucocephalus	Infrequently					X	X
Golden eagle ^{1,2} Aquila chrysaetos	Regularly	X	X	X*	Х	X	X
Northern harrier Circus cyaneus	Regularly	X	Х		Х	Х	X
Sharp-shinned hawk Accipiter striatus	Twice						
Cooper's hawk Accipiter cooperii	Infrequently						
Northern goshawk ² Accipiter gentilis	Once						
Swainson's hawk Buteo swainsoni	Rarely						
Red-tailed hawk Buteo jamaicensis	Regularly	X*	X*	X*	X*	X*	X
Ferruginous hawk ^{2,3} Buteo regalis	Once				X		
Rough-legged hawk Buteo lagopus	Twice				Х		X
American kestrel Falco sparverius	Regularly	X	X	X	X*	X*	X

PIPDS	Historical Occurrence in Annual	2010	2011	2012	2012	2014 and/or	2014 and/or
BIRDS	Monitoring Area (1994-2009)	2010	2011	2012	2013	2015 Annual Area	2015 Expanded Area
Merlin Falco columbarius	Once						
Prairie falcon ² Falco mexicanus	Regularly					X*	
Peregrine falcon ^{1,2,3} Falco peregrinus	Twice						
COOTS AND RAILS							
American coot Fulica americana	Rarely					X*	
CRANES							
Sandhill crane Grus canadensis	Twice	X	Х				
GALLINACEOUS BIRDS							
Gray partridge Perdix perdix	Occasionally		X*	Х		X*	Х
Ring-necked pheasant Phasianus colchicus	Infrequently						
Ruffed grouse Bonasa umbellus	Twice						
Greater sage-grouse ^{1,3} Centrocercus urophasianus	Regularly	X*	Х	Х		X	
Sharp-tailed grouse Tympanuchus phasianellus	Regularly	Х	Х	Х	X*	X*	
Wild turkey Meleagris gallopavo	Occasionally	Х					
SHOREBIRDS, AVOCETS, GULLS, AND TERNS						•	•
Killdeer Charadrius vociferus	Regularly	X*	X*	X*	X*	X*	Х
American avocet Retrocurvirostra americana	Infrequently					X*	
Lesser yellowlegs Tringa flaviþes	Twice			X*			
Solitary sandpiper Tringa solitaria	Rarely						
Willet Catoptrophorus semipalmatus	Occasionally		X*		X*		
Spotted sandpiper Actitis macularia	Regularly		X*	X*	X*	X*	
Upland sandpiper ² Bartramia longicauda	Regularly					Х	
Long-billed curlew ^{2,3} Numenius americanus	Rarely						
Marbled godwit ² Limosa fedoa	Once						

Appendix C

BIRDS	Historical Occurrence in Annual Monitoring Area (1994-2009)	2010	2011	2012	2013	2014 and/or 2015 Annual Area	2014 and/or 2015 Expanded Area
Wilson's snipe Gallinago delicata	Infrequently						
Wilson's phalarope Phalaropus tricolor	Infrequently				X*		
Ring-billed gull Larus delawarensis	Twice						
Franklin's Gull ³ Larus pipixcan	Once						
PIGEONS AND DOVES			I	I			
Rock pigeon Columba livia	Infrequently			X*	X	X	Х
Mourning dove Zenaida macroura	Regularly	X*	X*	X*	X*	X*	Х
OWLS							
Great horned owl Bubo virginianus	Regularly	X		X*	X*	X*	Х
Burrowing owl ^{1,2,,3} Athene cunicularia	Regularly	Х	Х	Х		X	
Short-eared owl ² Asio flammeus	Twice			Х			
CUCKOOS			l			1	I
Black-billed Cuckoo ² Coccyzus erythropthalmus	Never						
Yellow-billed Cuckoo ^{1,2} Coccyzus americanus	Never						
GOATSUCKERS						1	
Common nighthawk Chordeiles minor	Regularly	X*	X*	X	X*	X*	Х
Common poorwill Phalaenoptilus nuttallii	Regularly						
WOODPECKERS			I			1	1
Lewis' woodpecker ^{2,3} Melanerpes lewis	Occasionally						
Red-headed woodpecker ^{1,2,3} Melanerpes erythrocephalus	Twice	X*					
Hairy woodpecker Picoides villosus	Twice			X*			
Downy woodpecker Picoides pubescens	Twice				X*		
Northern flicker Colaptes auratus	Regularly	X*	х	х	X*	х	х

BIRDS	Historical Occurrence in Annual Monitoring Area (1994-2009)	2010	2011	2012	2013	2014 and/or 2015 Annual Area	2014 and/or 2015 Expanded Area
FLYCATCHERS							
Western wood-pewee Contopus sordidulus	Never					Х	
Hammond's flycatcher Empidonax hammondii	Never					X	
Dusky flycatcher Empidonax oberholseri	Once						
Say's phoebe Sayornis saya	Regularly		X*	X*	X*	X*	Х
Western kingbird Tyrannus verticalis	Regularly		X*	X*	X*	X*	Х
Eastern kingbird Tyrannus tryannus	Regularly	Х	X*	X*	Х	X*	Х
Cassin's kingbird Tyrannus vociferans	Twice						
LARKS						•	l
Horned lark Eremophila alpestris	Regularly	X*	Х	X*	X*	X*	X
SWALLOWS			L		I	1	
Tree swallow Tachycineta bicolor	Once						
Violet-green swallow Tachycineta thalassina	Regularly				X*	X*	
Cliff swallow Hirundo pyrrhonota	Regularly	X*	X*	X*	X*	X*	Х
Barn swallow Hirundo rustica	Regularly	X*	X*	X*		X*	Х
Bank swallow Riparia riparia	Once						
JAYS, MAGPIES, AND CRO	WS					•	I
Gray jay Perisoreus canadensis	Once						
Pinyon jay ^{1,2} Gymnorhinus cyanocephalus	Regularly					X*	Х
Scrub Jay Aphelocoma coerulescens	Once				X*		
Clark's nutcracker ² Nucifraga columbiana	Rarely						
Black-billed magpie Pica hudsonia	Regularly	X*	X*	X*	X*	X*	Х
American crow Corvus brachyrhynchos	Regularly			Х		Х	
Common raven Corvus corax	Rarely	Х	Х		X*	X*	Х

SPRING CREEK MINE OBSERVED WILDLIFE SPECIES LIST (Contin	nued)
--	-------

BIRDS	Historical Occurrence in Annual Monitoring Area (1994-2009)	2010	2011	2012	2013	2014 and/or 2015 Annual Area	2014 and/or 2015 Expanded Area
CHICKADEES						7 li cu	74.64
Black-capped chickadee Parus atricapillus	Regularly		X			X*	X
NUTHATCHES							
Red-breasted nuthatch Sitta canadensis	Occasionally						
White-breasted nuthatch Sitta carolinensis	Rarely						
WRENS		I	I				
Rock wren Salpinctes obsoletus	Regularly	X*	X*	X*	X*	X*	X
House wren Troglodytes aedon	Regularly					X	
Bewick's wren Thryomanes bewickii	Never			х			
GNATCATCHERS AND THRUSHES							
Ruby-crowned kinglet Regulus calendula	Once						
Blue-gray gnatcatcher ^{1,3} Polioptila nigriceps	Once						
Mountain bluebird Sialia currocoides	Regularly	X*	X*	X*	X*	X*	X
Townsend's solitaire Myadestes townsendi	Occasionally		X				
American robin Turdus migratorius	Regularly	X	X*	X*	X*	X*	X
MIMIC THRUSHES							
Sage thrasher ^{1,3} Oreoscoptes montanus	Rarely						
Brown thrasher Toxostoma rufum	Twice					X*	
PIPITS							
American Pipit Anthus rubescens	Once						
Sprague's Pipit ^{2,3} Anthus spragueii	Never						
SHRIKES	· · · · · · · · · · · · · · · · · · ·						
Loggerhead shrike ^{1,2,3} Lanius ludovicianus	Regularly		X*	X*		X*	
STARLINGS	· · · · · · · · · · · · · · · · · · ·						
European starling Strunus vulgaris	Regularly	X*	X	X			X

Appendix C

SPRING CREEK MINE OBSERVED WILDLIFE SPECIES LIST (Continued)
--

BIRDS	Historical Occurrence in Annual Monitoring Area (1994-2009)	2010	2010 2011 2012		2013	2014 and/or 2015 Annual Area	2014 and/or 2015 Expanded Area
VIREOS						1	I
Plumbeous vireo Vireo plumbeus WARBLERS	Rarely					X*	
Orange-crowned warbler Oreothlypis celata	Once						
Yellow warbler Setophaga petechia	Regularly					Х	Х
American redstart Setophaga ruticilla	Never						Х
Magnolia warbler Setophaga magnolia	Once						
Yellow-rumped warbler Setophaga coronata	Regularly		Х			X*	Х
Black-and-white warbler Mniotilta varia	Once						
Common yellowthroat Geothlypis trichas	Once						
SPARROWS AND TOWHEE							
Green-tailed towhee ³ Pipilo cholorurus	Once						
Spotted towhee Pipilo maculatus	Regularly		Х	Х	X*	X*	Х
Chipping sparrow Spizella passerina	Regularly		Х	X	X*	X	Х
Brewer's sparrow ^{1,2,,3} Spizella breweri	Regularly		X*	X*	X*	X*	Х
Vesper sparrow Pooecetes gramineus	Regularly	X*	X*	X*	X*	X*	Х
Lark sparrow Chondestes grammacus	Regularly	X*		X*	X*	X*	Х
Lark bunting Calamospiza melanocorys	Regularly	X*	X*	X*	X*	X*	Х
Song sparrow Melospiza melodia	Once						
Savannah sparrow Passerculus sandwichensis	Once						
Grasshopper sparrow Ammodramus savannarum	Never	X	X*	X	X*	X*	
White-crowned sparrow Zonotrichia leucophrys	Infrequently					X	

BIRDS	Historical Occurrence in Annual Monitoring Area (1994-2009)	2010	2011	2012	2013	2014 and/or 2015 Annual Area	2014 and/or 2015 Expanded Area
Chestnut-collared Longspur ^{1,2} Calcarius ornatus	Never						
Dark-eyed junco Junco hyemalis	Infrequently						
BLACKBIRDS, MEADOWLARKS, AND ORIOLES		1	1	•	1	1	
Red-winged blackbird Agelaius phoneniceus	Regularly	X	X*	X	X*	X*	X
Western meadowlark Sturnella neglecta	Regularly	X*	X*	х	X*	X*	х
Yellow-headed blackbird Xanthocephalus xanthocephalus	Twice			Х			
Brewer's blackbird Euphagus cyanocephalus	Regularly	Х	X		X*	X*	Х
Common grackle Quiscalus quiscula	Occasionally	Х	X*	Х	X*		
Brown-headed cowbird Molothrus ater	Occasionally			Х	X*	X*	Х
Bullock's oriole Icterus bullockii	Occasionally				X*	X*	X
FINCHES						•	
Red crossbill Loxia curvirostra	Rarely		X				
Pine siskin Carduelis pinus	Rarely						
Cassini's finch ² Haemorhous cassinii	Never						
American goldfinch Carduelis tristis	Occasionally			х	X	X*	Х
WEAVER FINCHES	1	I	1	1	1	1	1
House sparrow Passer domesticus	Twice						

BLM Sensitive Species
 Animals on the Montana natural; Heritage Program Species of Concern, updated June 23, 2015.

³ USFWS 2008 Birds of Conservation Concern

* Observed in the SCM permit area.

USFWS Bird Species of Conservation Concern: 27 (16 Observed in SCC Wildlife Survey Area)

MNHP Species of Concern: 25 (23 Observed in SCC Wildlife Survey Area)

Appendix C

SPRING CREEK MINE OBSERVED WILDLIFE SPECIES LIST (Continued)

REPTILES/AMPHIBIANS	Historical Occurrence in Annual Monitoring Area (1994-2009)	2010	2011	2012	2013	2014 and/or 2015 Annual Area	2014 and/or 2015 Expanded Area
SALAMANDERS							
Tiger salamander Ambystoma tigrinum TRUE TOADS	Rarely						
Plains spadefoot ^{1,2} Spea bombifrons	Infrequently						
Great Plains toad ^{1,2} Bufo cognatus	Infrequently						
Woodhouse's toad Bufo woodhousei	Regularly		X*			X*	
TREE FROGS							
Boreal chorus frog Pseudacris triseriata	Regularly	X*	X*	X*	Х	X*	Х
TRUE FROGS							
Northern leopard frog² Rana pipiens	Infrequently						Х
TURTLES							
Snapping turtle ^{1,2} Chelydra serpentina	Never						
Spiny softshell ^{1,2} Apalone spinifera	Never						
Western painted turtle Chrysemys picta	Rarely				X*		
SPINY LIZARDS							
Common sagebrush lizard Sceloporus graciosus	Infrequently						
Greater short-horned lizard ² Phrynosoma hernandesi	Rarely			X*			
COLUBRID SNAKES	-		•				•
Eastern yellowbelly racer Coluber constrictor	Twice						
Western milksnake ^{1,2} Lampropeltis gentilis	Never						
Bullsnake Pituophis melanoleucas	Rarely	Х				Х	
Common garter snake Thamnophis sirtalis	Twice						
Wandering garter snake Thamnophis elegans	Rarely						Х
PIT VIPERS	•					•	
Prairie rattlesnake Crotalus viridis	Never						

I BLM Sensitive Species

2 Animals on the Montana Natural Heritage Program Species of Concern List, updated June 23, 2015.
3 USFWS 2008 Birds of Conservation Concern
* Observed in the SCM permit area.

Total Potential Vertebrate Wildlife Species: 39 Species Actually Observed in SCC Wildlife Survey Area: 28

Federally Listed Threatened and Endangered Species and Species with the Potential to Occur in the Study Area (Determined Using USFWS IPaC System)

Species	Status	In Range (Yes/No)	Habitat Present (Yes/No)	Affects Determination (brief rationale)
Black-footed ferret Mustela nigripes	E/Exp	Yes	Yes	May affect, not likely to adversely affect. See discussion, section 4.10.4.1
Sprague's pipit Anthus spragueii	С	Yes	Yes	May affect, not likely to adversely affect. See discussion, section 4.10.4.1

E/Exp: Endangered/Experimental Population-Non-Essential, C: Candidate

Current Montana Natural Heritage Program Vertebrate Species of Concern¹ in the SCM Lease Modification Project Area (on-line species lists last updated 6/23/2015)

Species	T/R ²	State Rank	Habitat
BIRDS	II		
Common loon Gavia immer	8S & 9S/40E	S3B	Mountain lakes with emergent vegetation
Burrowing owl Athene cunicularia	8S & 9S/39E 8S & 9S/40E	S3B	Open grassland/abandoned burrows
Ferruginous hawk Buteo regalis	8S & 9S/39E 8S & 9S/40E	S3B	Sagebrush/grasslands
Great Blue Heron Ardea herodias	8S & 9S/40E 9S/39E	S3	Riparian woodlands
Franklin's gull Leucophaeus pipixcan	8S & 9S/39E 8S & 9S/40E	S3B	Wetland/lake with emergent vegetation
Golden eagle Aquila chrysaetos	8S & 9S/39E 8S & 9S/40E	S3	Generalist
Loggerhead shrike Lanius ludovicianus	8S & 9S/39E 8S & 9S/40E	S3B	Shrublands
Long billed curlew Numenius americanus	8S & 9S/39E 8S & 9S/40E	S3B	Grasslands
Northern goshawk Accipiter gentilis	8S & 9S/39E 8S & 9S/40E	S3	Mixed conifer
Peregrine falcon Falco peregrinus	8S & 9S/39E 8S & 9S/40E	S3	Cliffs
Sage thrasher Oreoscoptes montanus	8S & 9S/39E 8S & 9S/40E	S3B	Sagebrush
Baird's sparrow Ammodramus bairdii	8S & 9S/39E 8S & 9S/40E	S3B	Grassland
Brewer's sparrow Spizella breweri	8S & 9S/39E 8S & 9S/40E	S3B	Sagebrush
White-faced ibis Plegadis chihi	9S/39E8S & 9S/40E	S3B	Wetland/lake with emergent vegetation
Red-headed woodpecker Melanerpes erythrocephalus	8S & 9S/39E 8S & 9S/40E	S3B	Riparian forest
Yellow-bellied cuckoo Coccyzus americanus	8S & 9S/40E	S3B	Prairie riparian forests

APPENDIX D

CULTURAL RESOURCE MANAGEMENT INSIDE SMP C1979012

Appendix D

Site ID (NHRP Eligible in BOLD & shaded)	Pit Area	Planned Disturbance Date (estimated 1200' offset from coal block)	Actual Disturbance Date	Additional Investigation Required (Yes or No)	Mitigation Required (Yes or No)	Summary of Mitigation Efforts	Mitigation (Year Planned or Completed)
24BH548	2 SOUTH	2011	2011	Ν	N/A	N/A	N/A
24BH1600	4 SOUTH	2012	2013	Ν	N	N/A	N/A
24BH1745	4 NORTH	2012	2013	Ν	N	N/A	N/A
24BH3402	2 EAST	2012	2013	Ν	N	N/A	N/A
24BH3403	2 EAST	2012	2012	N	N	N/A	N/A
24BH3405	2 EAST	2012	2015	N	N	N/A	N/A
24BH544	2 EAST	2012	2012	Ν	N/A	N/A	N/A
24BH547	2 EAST	2012	2012	Ν	N/A	N/A	N/A
24BH550	2 EAST	2012	2012	Ν	N/A	N/A	N/A
24BH551	2 EAST	2012	2012	Ν	N/A	N/A	N/A
24BH558	4 SOUTH	2012	2011	N	N/A	N/A	N/A
24BH566	2 WEST	2012	2012	N	N/A	N/A	N/A
24BH569	2 WEST	2012	2012	Ν	N/A	N/A	N/A
24BH571	2 WEST	2012	2012	Ν	N/A	N/A	N/A
24BH577	2 EAST	2012	2012	Ν	N/A	N/A	N/A
2524	I WEST	2013	2013	Ν	N/A	N/A	N/A
LI5	I WEST	2013	2013	Ν	N/A	N/A	N/A
24BH2254	4 SOUTH	2014	2014	Ν	Y	Completed in 2002 by	2002
2532	I WEST	2014	2014	N	N/A	N/A	N/A
24BH2531	I EAST	2014	2014	N	N	N/A	N/A
24BH3394	2 WEST	2014	2014	N	N	N/A	N/A
24BH3395	2 WEST	2014	2014	N	N	N/A	N/A
24BH570	I WEST	2014	2014	N	N/A	N/A	N/A
24BH572	I WEST	2014	2014	N	N/A	N/A	N/A
24BH1589	2 WEST	2015		N	Y	Mitigation Done &	2013
24BH2320	4 SOUTH	2015		N	N	N/A	N/A
24BH3380	6 WEST	2015		N	N	N/A	N/A
24BH1737	4	2016		N	Y	Report sent to	2012-13
24BH1599	4 SOUTH	2016	2014	N	N	N/A	N/A
24BH1744	4 NORTH	2016		N	N	N/A	N/A
24BH1749	4 NORTH	2016		N	N	N/A	N/A
24BH3407 2526	2 EAST I WEST	2016 2016		N	N	N/A N/A	N/A N/A
				N	N/A		
24BH2530 24BH2534	I EAST	2016 2016		N N	N N	N/A N/A	N/A N/A
24BH2334 24BH3377				N		N/A N/A	
24BH3400	4 NORTH 6 EAST	2016			N N	N/A	N/A N/A
24BH567	I EAST	2016		N	N	N/A	N/A
24BH568	I EAST	2016		N	N	N/A	N/A N/A
24BH585	6	2016		N	N	N/A	N/A
24BH592	4 SOUTH	2016	<u> </u>	N	N	N/A N/A	N/A N/A
24BH3409	2 EAST	2016		N	N	N/A	N/A
24BG3385	2 EAST	2016		N	N	N/A	N/A
24BG3384	2 WEST	2016		N	N	N/A	N/A
24BH3379	6	2010		N	N	N/A	N/A
24BH3408	2 EAST	2017		N	N	N/A	N/A
	6	2017		N	N	N/A	N/A
24BH581				N	N/A	N/A	N/A
24BH581		2017		I N			N/A
LI4	2 EAST	2017		N	N	NI/A	
L14 24BG3386	2 EAST 2 EAST	2018		N	N N	N/A N/A	-
L14 24BG3386 24BH2533	2 EAST 2 EAST I EAST	2018 2018		Ν	N	N/A	N/A
L14 24BG3386 24BH2533 24BH3401	2 EAST 2 EAST I EAST I EAST	2018 2018 2018		N N	N N	N/A N/A	N/A N/A
L14 24BG3386 24BH2533 24BH3401 24BH3410	2 EAST 2 EAST 1 EAST 1 EAST 2 EAST	2018 2018 2018 2018		N N N	N N N	N/A N/A N/A	N/A N/A N/A
L14 24BG3386 24BH2533 24BH3401	2 EAST 2 EAST I EAST I EAST	2018 2018 2018		N N	N N	N/A N/A	N/A N/A
L14 24BG3386 24BH2533 24BH3401 24BH3410 24BH3411	2 EAST 2 EAST 1 EAST 1 EAST 2 EAST 2 EAST 4	2018 2018 2018 2018 2018 2018		N N N N	N N N N	N/A N/A N/A N/A Mag Tested 2015,	N/A N/A N/A N/A

Site ID (NHRP Eligible in BOLD & shaded)	Pit Area	Planned Disturbance Date (estimated 1200' offset from coal block)	Actual Disturbance Date	Additional Investigation Required (Yes or No)	Mitigation Required (Yes or No)	Summary of Mitigation Efforts	Mitigation (Year Planned or Completed)
24BG3397	2 EAST	2020		Ν	N	N/A	N/A
24BH1743	4 NORTH	2020		N	N	N/A	N/A
24BH2003	2 EAST	2020		N	N	N/A	N/A
24BH3079	2 EAST	2020		N	N	N/A	N/A
24BH3080	2 EAST	2020		N	N	N/A	N/A
24BH3081	2 EAST	2020		N	N	N/A	N/A
D1324BH3391	2 EAST	2020		N	N	N/A	N/A
24BH3080	2 EAST	2021		N	N	N/A	N/A
24BH3210	2 EAST	2021		N	N	N/A	N/A
24BH1059	4 SOUTH	2022		N	N	N/A	N/A
24BH3212	2 EAST	2022		N	N	N/A	N/A
24BH1583	2 WEST	2023		N	N	N/A	N/A
24BH1584	2 WEST	2023		N	N	N/A	N/A
24BH3211	2 EAST	2023		N	N	N/A	N/A
24BH3213	2 EAST	2023		N	N	N/A N/A	N/A
24BH1736	4 NORTH	2025		N	Y	Mag Tested 2015, drafting report	2020
24BH3406	6 WEST	2026		Ν	N	N/A	N/A
24BH1739	4 NORTH	2028		N	Y	Mag Tested 2015, drafting report	2025
24BH508	6	2028		N	N	N/A	N/A
24BH1598	4 WEST	Future	N/A	N	Y	Report sent to	2015
24BH1068	I EAST	Future	N/A	Ν	N	N/A	N/A
24BH1740	4 NORTH	Future	N/A	Ν	N	Tested 2015, drafting report	N/A
24BH2318	4 SOUTH	Future	N/A	N	N	N/A	N/A
24BH3404	6 SOUTH	Future	N/A	N	N	N/A	N/A
24BH3392	2 EAST	Future 2018		Ν	Y	Data Recovery Apvd., test in '16	2016
2525	I WEST	N/A	N/A	Ν	N/A	N/A	N/A
2527	I SOUTH	N/A	N/A	Ν	N/A	N/A	N/A
24BH1048	I WEST	N/A	N/A	Ν	Y	Completed in 1992 by	N/A
24BH1619	I WEST	N/A	N 1 / A		N/A	N/A	N/A
24BH1734		IN/A	N/A	N	IN/A	IN/A	IN/A
	4 NORTH	N/A N/A	N/A N/A	N N	N/A N/A	N/A	N/A
24BH1735							
	4 NORTH	N/A	N/A	Ν	N/A	N/A	N/A
24BH1735	4 NORTH 4	N/A N/A	N/A N/A	N N	N/A N	N/A N/A	N/A N/A
24BH1735 24BH1738	4 NORTH 4 4 NORTH	N/A N/A N/A	N/A N/A N/A	Z Z Z	N/A N N/A	N/A N/A N/A	N/A N/A N/A
24BH1735 24BH1738 24BH1741	4 NORTH 4 NORTH 4 NORTH	N/A N/A N/A N/A	N/A N/A N/A N/A	Z Z Z Z	N/A N N/A N/A	N/A N/A N/A N/A	N/A N/A N/A N/A
24BH1735 24BH1738 24BH1741 24BH1747	4 NORTH 4 4 NORTH 4 NORTH 4 NORTH	N/A N/A N/A N/A N/A	N/A N/A N/A N/A N/A	N N N N N	N/A N /A N/A N/A	N/A N/A N/A N/A N/A	N/A N/A N/A N/A N/A
24BH1735 24BH1738 24BH1741 24BH1747 24BH2008	4 NORTH 4 NORTH 4 NORTH 4 NORTH 6 EAST	N/A N/A N/A N/A N/A N/A	N/A N/A N/A N/A N/A	N N N N N N	N/A N/A N/A N/A N/A	N/A N/A N/A N/A N/A N/A	N/A N/A N/A N/A N/A
24BH1735 24BH1738 24BH1741 24BH1747 24BH2008 24BH2010	4 NORTH 4 NORTH 4 NORTH 4 NORTH 6 EAST 6 EAST	N/A N/A N/A N/A N/A N/A	N/A N/A N/A N/A N/A N/A	N N N N N N N N	N/A N/A N/A N/A N/A N/A	N/A N/A N/A N/A N/A N/A N/A	N/A N/A N/A N/A N/A N/A
24BH1735 24BH1738 24BH1741 24BH1747 24BH2008 24BH2010 24BH2253	4 NORTH 4 NORTH 4 NORTH 4 NORTH 4 NORTH 6 EAST 6 EAST 4 SOUTH	N/A N/A N/A N/A N/A N/A N/A	N/A N/A N/A N/A N/A N/A N/A	N N N N N N N N N N N	N/A N/A N/A N/A N/A N/A N/A	N/A N/A N/A N/A N/A N/A N/A N/A	N/A N/A N/A N/A N/A N/A N/A
24BH1735 24BH1738 24BH1741 24BH1747 24BH2008 24BH2010 24BH2253 24BH2255	4 NORTH 4 NORTH 4 NORTH 4 NORTH 6 EAST 6 EAST 6 EAST 4 SOUTH 4 NORTH	N/A N/A N/A N/A N/A N/A N/A N/A	N/A N/A N/A N/A N/A N/A N/A N/A	N	N/A N/A N/A N/A N/A N/A N/A N/A	N/A	N/A N/A N/A N/A N/A N/A N/A N/A
24BH1735 24BH1738 24BH1741 24BH1747 24BH2008 24BH2010 24BH2253 24BH2255 24BH2255 24BH2319	4 NORTH 4 NORTH 4 NORTH 4 NORTH 6 EAST 6 EAST 6 EAST 4 SOUTH 4 NORTH 4 SOUTH	N/A N/A N/A N/A N/A N/A N/A N/A N/A	N/A N/A N/A N/A N/A N/A N/A N/A N/A	N	N/A N/A N/A N/A N/A N/A N/A N/A N/A	N/A	N/A N/A N/A N/A N/A N/A N/A N/A N/A
24BH1735 24BH1738 24BH1741 24BH1747 24BH2008 24BH2010 24BH2253 24BH2255 24BH2255 24BH2319 24BH2521	4 NORTH 4 NORTH 4 NORTH 4 NORTH 6 EAST 6 EAST 6 EAST 4 SOUTH 4 NORTH 4 SOUTH I WEST	N/A N/A N/A N/A N/A N/A N/A N/A N/A N/A	N/A N/A N/A N/A N/A N/A N/A N/A N/A	N N	N/A N/A N/A N/A N/A N/A N/A N/A N/A N/A	N/A	N/A N/A N/A N/A N/A N/A N/A N/A N/A
24BH1735 24BH1738 24BH1741 24BH1747 24BH2008 24BH2010 24BH2253 24BH2255 24BH2255 24BH2319 24BH2521 24BH2529	4 NORTH 4 NORTH 4 NORTH 4 NORTH 4 NORTH 6 EAST 6 EAST 4 SOUTH 4 NORTH 4 SOUTH 1 WEST I WEST	N/A N/A N/A N/A N/A N/A N/A N/A N/A N/A	N/A N/A N/A N/A N/A N/A N/A N/A N/A N/A	N N <t< td=""><td>N/A N/A N/A N/A N/A N/A N/A N/A N/A N/A</td><td>N/A N/A Description N/A N/A Description N/A Description N/A N/A N/A Description N/A Description N/A Description N/A Descon Description<</td><td>N/A N/A N/A</td></t<>	N/A N/A N/A N/A N/A N/A N/A N/A N/A N/A	N/A Description N/A N/A Description N/A Description N/A N/A N/A Description N/A Description N/A Description N/A Descon Description<	N/A
24BH1735 24BH1738 24BH1741 24BH1747 24BH2008 24BH2010 24BH2253 24BH2255 24BH2255 24BH2319 24BH2521 24BH2529 24BH2841	4 NORTH 4 NORTH 4 NORTH 4 NORTH 4 NORTH 6 EAST 6 EAST 4 SOUTH 4 NORTH 4 SOUTH 1 WEST 1 WEST 4 NORTH	N/A N/A N/A N/A N/A N/A N/A N/A N/A N/A	N/A	N N <t< td=""><td>N/A N/A N/A N/A N/A N/A N/A N/A Y Y Y</td><td>N/A N/A N/A</td><td>N/A N/A N/A</td></t<>	N/A N/A N/A N/A N/A N/A N/A N/A Y Y Y	N/A	N/A
24BH1735 24BH1738 24BH1741 24BH1747 24BH2008 24BH2010 24BH2253 24BH2255 24BH2255 24BH2319 24BH2521 24BH2529 24BH2529 24BH2841 24BH2842	4 NORTH 4 NORTH 4 NORTH 4 NORTH 4 NORTH 6 EAST 6 EAST 6 EAST 4 NORTH 4 NORTH 1 VORTH 1 WEST 1 WEST 4 NORTH 4 NORTH	N/A N/A N/A N/A N/A N/A N/A N/A N/A N/A	N/A	N N <t< td=""><td>N/A N N/A N/A</td><td>N/A N/A N/A</td><td>N/A N/A N/A</td></t<>	N/A N N/A	N/A	N/A
24BH1735 24BH1738 24BH1741 24BH1747 24BH2008 24BH2010 24BH2253 24BH2255 24BH2255 24BH2319 24BH2521 24BH2529 24BH2529 24BH2841 24BH2842 24BH2869	4 NORTH 4 NORTH 4 NORTH 4 NORTH 4 NORTH 6 EAST 6 EAST 6 EAST 4 SOUTH 4 NORTH 4 NORTH 1 WEST 1 WEST 4 NORTH 4 NORTH 4 SOUTH	N/A	N/A	N N <t< td=""><td>N/A N N/A N/A</td><td>N/A N/A N/A</td><td>N/A N/A N/A</td></t<>	N/A N N/A	N/A	N/A
24BH1735 24BH1738 24BH1741 24BH1747 24BH2008 24BH2010 24BH2253 24BH2255 24BH2255 24BH2319 24BH2521 24BH2529 24BH2529 24BH2841 24BH2842 24BH2869 24BH3219	4 NORTH 4 NORTH 4 NORTH 4 NORTH 4 NORTH 6 EAST 6 EAST 6 EAST 4 NORTH 4 NORTH 4 SOUTH 1 WEST 1 WEST 1 WEST 4 NORTH 4 NORTH 4 SOUTH 1 WEST 1 WEST 2 WEST	N/A	N/A	N N <td< td=""><td>N/A N N/A N/A</td><td>N/A N/A N/A</td><td>N/A N/A N/A</td></td<>	N/A N N/A	N/A	N/A
24BH1735 24BH1738 24BH1741 24BH1747 24BH2008 24BH2010 24BH2253 24BH2255 24BH2255 24BH2319 24BH2521 24BH2529 24BH2529 24BH2841 24BH2842 24BH2869 24BH3219 24BH3297	4 NORTH 4 NORTH 4 NORTH 4 NORTH 4 NORTH 6 EAST 6 EAST 6 EAST 4 NORTH 4 NORTH 1 SOUTH 4 NORTH 1 WEST 1 WEST 4 NORTH 4 NORTH 4 NORTH 4 NORTH 4 NORTH 4 NORTH 4 SOUTH 2 WEST 6 EAST	N/A	N/A	N N <td< td=""><td>N/A N N/A N/A</td><td>N/A N/A N/A</td><td>N/A N/A N/A</td></td<>	N/A N N/A	N/A	N/A
24BH1735 24BH1738 24BH1741 24BH1747 24BH2008 24BH2010 24BH2253 24BH2255 24BH2255 24BH2319 24BH2521 24BH2529 24BH2529 24BH2841 24BH2842 24BH2869 24BH3219 24BH3297 24BH3381	4 NORTH 4 NORTH 4 NORTH 4 NORTH 4 NORTH 6 EAST 6 EAST 6 EAST 4 SOUTH 4 NORTH 4 SOUTH 1 WEST 1 WEST 4 NORTH 4 NORTH 4 SOUTH 2 WEST 6 EAST 6 NORTH	N/A	N/A	N N <td< td=""><td>N/A N N/A N/A</td><td>N/A N/A N/A</td><td>N/A N/A N/A</td></td<>	N/A N N/A	N/A	N/A
24BH1735 24BH1738 24BH1741 24BH1747 24BH2008 24BH2008 24BH2253 24BH2253 24BH2255 24BH2255 24BH2521 24BH2521 24BH2529 24BH2841 24BH2842 24BH2869 24BH3219 24BH3297 24BH3381 24BH3382 24BH3387	4 NORTH 4 NORTH 4 NORTH 4 NORTH 4 NORTH 6 EAST 6 EAST 6 EAST 4 NORTH 1 WORTH 4 NORTH 4 NORTH 4 NORTH 1 WEST 1 WEST 1 WEST 4 NORTH 4 NORTH 4 NORTH 2 WEST 6 EAST 6 NORTH 6 EAST 6 NORTH 6 EAST 2 WEST 2 WEST 2 WEST	N/A	N/A N/A	N N <td< td=""><td>N/A N N/A N/A</td><td>N/A N/A N/A</td><td>N/A N/A N/A</td></td<>	N/A N N/A N/A	N/A	N/A N/A
24BH1735 24BH1738 24BH1741 24BH1747 24BH2008 24BH2008 24BH2253 24BH2253 24BH2255 24BH2255 24BH2521 24BH2521 24BH2529 24BH2841 24BH2842 24BH2869 24BH3219 24BH3297 24BH3381 24BH3382 24BH3387 24BH3388	4 NORTH 4 NORTH 4 NORTH 4 NORTH 4 NORTH 6 EAST 6 EAST 6 EAST 4 NORTH 1 4 NORTH 4 NORTH 4 NORTH 1 4 NORTH 4 NORTH 4 NORTH 4 NORTH 4 NORTH 4 NORTH 4 NORTH 4 SOUTH 2 WEST 6 EAST 6 NORTH 6 EAST 2 WEST 2 WEST 2 WEST 2 WEST	N/A	N/A N/A	N N <td< td=""><td>N/A N N/A N/A</td><td>N/A N/A N/A</td><td>N/A N/A N/A</td></td<>	N/A N N/A N/A	N/A	N/A
24BH1735 24BH1738 24BH1741 24BH1747 24BH2008 24BH2008 24BH2253 24BH2253 24BH2255 24BH2255 24BH2521 24BH2521 24BH2529 24BH2841 24BH2842 24BH2869 24BH3219 24BH3297 24BH3381 24BH3382 24BH3387	4 NORTH 4 4 NORTH 4 NORTH 4 NORTH 6 EAST 6 EAST 6 EAST 4 NORTH 4 NORTH 4 NORTH 4 SOUTH 1 WEST 1 WEST 4 NORTH 4 NORTH 4 NORTH 2 WEST 6 EAST 6 NORTH 6 EAST 2 WEST 2 WEST	N/A N/A	N/A N/A	N N <td< td=""><td>N/A N N/A N/A</td><td>N/A N/A N/A</td><td>N/A N/A N/A</td></td<>	N/A N N/A N/A	N/A	N/A

Appendix D

Site ID (NHRP Eligible in BOLD & shaded)	Pit Area	Planned Disturbance Date (estimated 1200' offset from coal block)	Actual Disturbance Date	Additional Investigation Required (Yes or No)	Mitigation Required (Yes or No)	Summary of Mitigation Efforts	Mitigation (Year Planned or Completed)
24BH579	6 EAST	N/A	N/A	Ν	N/A	N/A	N/A
24BH583	6 EAST	N/A	N/A	Ν	N/A	N/A	N/A
24BH584	6 EAST	N/A	N/A	Ν	N/A	N/A	N/A
24BH587	6 EAST	N/A	N/A	Ν	N/A	N/A	N/A
L22	I WEST	N/A	N/A	N/A	N/A	N/A	N/A
24BH2516	I WEST	N/A	N/A	N	Y	Annual Photos	On going
24BH404	4	No	N/A	N	Y	Report sent to	2012-13

APPENDIX E

PUBLIC SCOPING MAILING LISTS, PUBLIC SCOPING and LBAI EA REVIEW COMMENTS SUMMARIES and LBAI EA REVIEW COMMENT RESPONSE LOG (INDIVIDUAL LETTERS RECEIVED HAVE NOT BEEN INCLUDED)

First Name	Public Outreach Mailing Li Last Name/Job Title	Agency					
NA	Environmental Protection Specialist	National Park Service - Air Quality					
Matt	McKeown	Rocky Mtn Region Solicitor					
Peter	Morgan	Sierra Club					
Taylor	Jones	WildEarth Guardians					
NA	NA	Advisory Council on Historic Preservation					
Mitchell	Leverette-Division Chief	BLM WO320					
Don	Sutherland	Bureau of Indian Affairs					
NA	NA	Defenders of Wildlife					
Hal	Quinn	National Mining Association					
NA	NA	NPS 2310					
NA	NA	U.S. Department of Energy					
NA	NA	US EPA					
Dan	Roane	NA					
Jason M. Ryan	Business Analytics Director	US Western Surface Operations					
NA	NA	Big Horn Conservation District					
NA	Weed Control Supervisor	Big Horn County					
NA	Commissioners	Big Horn County					
Michael	Gulledge	Billings Gazette					
Jamie	Connell-State Director	BLM - Montana State Office					
Coal	Coordinator	BLM Montana State Office					
Darryl LaCounte	Regional Director	Bureau of Indian Affairs					
NA	Superintendent	Bureau of Indian Affairs-Crow Agency					
NA	District Manager	Bureau of Land Management					
NA	NA	Custer Gallatin National Forest					
NA	Water Protection Bureau	Department of Environmental Quality					
NA	Air Resources Management	Department of Environmental Quality - Air Resources Management					
NA	Regional Supervisor	Department of Fish, Wildlife & Parks					
NA	Regional Supervisor	Department of Fish, Wildlife and Parks					
NA	Safety Bureau	Department of Labor and Industry					
NA	Administrator	Department of Natural Resources and Conservation - Water Resources Division					
NA	Administrator	Department of Natural Resources and Conservation - Trust Land Management Divisior					
Jenny	Harbine	Earthjustice					
Steve	Bullock	Governor of Montana					
Doug	McRae	Greenleaf Livestock					

Public Outreach	Mailing	l ist	(addresses	deleted)
	i iaiiiig	LISC		acietta

First Name	Last Name/Job Title	Agency					
Greg	Julian	Dept of Nat Res & Conservation Mineral Management Service					
NA	NA	Montana Association of Counties					
NA	NA	Montana State Historic Preservation Office					
Rae	Peppers	MT State Representative House District 41					
Carolyn	Pease-Lopez	MT State Representative House District 42					
Sharon	Stewart-Peregoy	MT State Senator Senate District 21					
NA	NA	Northern Cheyenne Cultural Commission					
Natalie	Snyders	Northern Plains Resource Council					
Mike	Scott	Sierra Club					
NA	NA	US Army Corps of Engineers					
NA	NA	US Army Corps of Engineers, Omaha District					
NA	NA	US Environmental Protection Agency					
NA	Ecological Services	US Fish and Wildlife Service					
NA	NA	US Geological Survey					
NA	State Office	US Natural Resources Conservation Service					
Ryan	Zinke	US Representative-Montana					
Jon	Tester	US Senator-Montana					
Steve	Daines	US Senator-Montana					
Clint	McRae	NA					
Daniel	Hadley	NA					
NA	NA	Montana Environmental Information Center					
Don	Bailey	NA					
Shiloh	Hernandez	Western Environmental Law Center					
	Administrator	Apache Tribe of Oklahoma					
Amy M.	Atwood	Center for Biological Diversity					
NA	NA	BNSF Railway Company					
NA	NA	National Wildlife Federation					
NA	Division of Habitat Resource Conservation	US Fish & Wildlife Service					
NA	Managing Editor	Associated Press					
NA	NA	Biodiversity Conservation Alliance					
NA	Mayor	City of Sheridan					
Darryl	Maunder	Cloud Peak Energy					
Shannon	Anderson	Powder River Basin Resource Council					
NA	County Engineer	Sheridan County					
NA	County Planner	Sheridan County					
Mayor	City of Sheridan	City Hall					
Roger	Miller-President	Trout Unlimited					
Mark	Rogaczewski	WDEQ Land Quality Division					

First Name	Last Name/Job Title	Agency
Mike	Evers	WWC Engineering
Jonathan	Downing	Wyoming Mining Association
Alan & Jimmie	Pierce	NA
Albert & Debra	Pierce	NA
NA	NA	Fidelity Exploration
Florence	Young	
James & Margoriem	Hamilton	NA
Jeanette M	Davis	NA
Kathy & Dr. Michael	Strahan	Wolf Mountain Coal
Kevin	Smith	Department of Natural Resources and Conservation
Lane	Larson	NA
Mark & Mary Kay	Van Haele	NA
NÁ	NA	RAIL LINK Decker
Robyn	Kimble	(Schultz Coal Co.)
Ron	Quinn	Decker Coal Company
Todd	Yeager	Bureau of Land Management
Walter J. & Lila V.	Taylor	NA

Tribal Consultation Mailing List (addresses deleted)

Crow Tribal Council Crow Tribe Northern Cheyenne Tribal Council Northern Cheyenne Tribe Standing Rock Sioux Tribal Council Standing Rock Sioux Tribe Santee Sioux Tribal Council Apache Tribe of Oklahoma Cheyenne-Arapaho Tribes of Oklahoma Comanche Nation Kiowa Business Committee Cheyenne River Sioux Tribal Council Cheyenne River Sioux Tribe **Crow Creek Sioux Tribe** Flandreau Santee Sioux Tribe Lower Brule Sioux Tribal Council Oglala Sioux Tribal Council **Oglala Sioux Tribe** Rosebud Sioux THPO Rosebud Sioux Tribal Council Rosebud Sioux Tribe Arapahoe Business Council Eastern Shoshone Tribe Northern Arapaho Business Council Northern Arapaho Tribe Shoshone Business Council

Summary of Substantive LBA1 Public Scoping Comments

Commenter	Date	Address/Email	Water Quality	Air Quality	Wildlife	Level of NEPA/ NEPA Process	Noise	Reclamation	Climate Change	Permitting	Economy	Pro Mining	Notes	# of Comments
Department of the Army	3/4/2016	P.O. Box 2256 Billings MT 59103	Ι							I			Mentions discharge permits for waters of the United States	I
David Lagesse	3/7/2016	justdavengwen@comcast.net									I	I		I
Western Fuels Association	3/7/2016	1901 Energy Court Suite 328 Gillette, WY 82718									I	I		I
D. Steven Degenfelder	3/8/2016	4491 Sunrise Drive Casper, WY 82604									I	Ι		I
Robert K. Green	3/9/2016	Frenchtown, MT									I	I		I
Northern Plains Resource Council	3/10/2016	220 S. 27th St. Suite A Billings, MT 59101	Ι	I	I	-	I	I	I					I
Keith Walters	3/11/2016	keith.walters@cldpk.com				I					I	I	Wants to limit the NEPA analysis	I
NEPA Environmental Protection Agency	3/11/2016	1595 Wynkoop St. Denver, CO 80202- 1129		I		Ι			I					I
Holland & Hart	3/11/2016	acemrich@hollandhart.com				I					I	I	Submitted on behalf of Spring Creek Coal LLC	I
Thunder Basin Coal Company LLC	3/11/2016					I						I		I
Eric Barlow (WY state representative)	3/12/2016	eric.barlow@wyoleg.gov				Ι						I		I
Wild Earth Guardians	3/12/2016	2590 Walnut St. Denver, CO 80205	Ι	I	Ι	-		I	I	I			Ensure that SMCRA permit is adequate	I
Wyoming Analytical Laboratories, Inc.	3/15/2016	1660 Harrison St. Laramie, WY 82070									I	I		I
Colorado Mining Association	3/16/2016	216 16th St. Suite 1250 Denver, CO 80202				I					I	I		I
Form Letter in Support of Spring Creek	3/5/2016										1,875	1,875	1,875 form letters in support of Spring Creek	1,875
		Total by Topic	3	3	2	8	I	2	3	2	1,883	1,885		1,889
		Percent of Toal Number of Comments	0.2%	0.2%	0.1%	0.4%	0.1%	0.1%	0.2%	0.1%	99.7%	99.8 %		

Summary of Substantive LBA1 EA Review Comments

Commenter	Date	Address/Email	Water Quality	Air Quality	Wildlife	Level of NEPA/ NEPA Process	Noise	Reclamation	Climate Change	Permitting	Economy	Pro Mining	Cultural resources	Typographical errors	Notes	# of Comments	# Non Form- Letter Comments
USFWS	6/29/2016	585 Shepard Way, Suite I Helena, Montana 59601-6287			I									I	Mostly concerned with wildlife (GRSG)	I	I
Linn Barrett	6/27/2016	4305 29th Street Road Greeley, CO 80634	I	I											Concerned with air and water contamination	I	I
Dr. Emmerson Bull Chief	6/7/2016	Emerson.Bullchief@cr ow-nsn.gov											I		Wants to add tribal consultation into inadvertent discoveries	1	I
Cheyenne and Arapaho tribal historic preservation office	5/23/2016	P.O. Box 167 Concho, Oklahoma 73022											I		lf inadvertent discoveries are made, please contact THPO	I	I
Holland & Hart (Andrew Emrich)	7/18/2016	acemrich@hollandhar t.com					I	I		I	I		I	I	Multiple pages of comments and updates	I	I
Gov. Bullock	6/30/2016	P.O. Box 200801 Helena Montana 59620-0801									I	I			Governor's letter in support of SCM	I	I
Gov. Mead	7/5/2016	2323 Carey Ave. Cheyenne, WY 82002									I	I			Governor's letter in support of SCM	I	I
Caleb Laieski	6/27/2016	<u>caleb_m_laieski@yah</u> oo.com		I					I						General comment for no action alternative	I	I
Lindleif Hall Law Office	7/19/2016	blh@blhmtlaw.com	I												Concerned with water quality and effects on the surface and groundwater in the area	I	I
Billings Chamber of Commerce (Bruce MacIntyre)	6/27/2016	P.O. Box 31177 Billings MT 59107- 1177									I	I			Comment supporting mining at SCM	I	I
Beauford Munson	6/23/2016	4496 Monforton School Road Bozeman, MT 59718									I	I			Comment supporting mining at SCM	I	I
Northern Plains Resource Council	6/16/2016	<u>info@northernplains.</u> org								I					Requesting a 2 week extension of comment period	I	I
Northern Plains Resource Council	7/19/2016	<u>info@northernplains.</u> org				I		I	I	I				I	Comment concerned with lack of EIS and slow reclamation	I	I
Ellen Pfister	6/24/2016	P.O. Box 330 Shepherd, MT 59079	I		I			I						I	Comment mostly concerned with reclamation	I	I

Commenter	Date	Address/Ema il	Water Quality	Air Quality	Wildlife	Level of NEPA/ NEPA	Noise	Reclamation	Climate Change	Permitting	Economy	Pro Mining	Cultural resources	Typographic al errors	Notes	# of Comments	# Non Form- Letter Comments
Sierra Club	7/1/2016	Nathaniel.shoaff@sier raclub.org				I			I						Concerned with climate change	Ι	I
Thunder Basin Coal Company	7/19/2016	lcraft@archcoal.com				I				ļ		I			Concerned with the additional EA required	Ι	I
Treasure State Resources Association	6/27/2016	<u>info@treasurestatere</u> <u>sources.org</u>									I	I			Concerned with economic impact of no action alternative	-	I
Western fuels association	7/14/2016	1901 Energy Court Suite 328 Gillette, WY 82718				I					I	I			Concerned about the additional EA required	I	I
Wild Earth Guardians	7/19/2016	2590 Walnut St. Denver CO 80205				I			I	I					Concerned about climate change and social cost of coal	I	I
Wyoming mining association	7/14/2016	P.O. Box 866 Cheyenne, WY 82003									I	I			Concerned about previously noted vacated court decision	I	I
Yellowstone County Commissioner s	6/28/2016	P.O. Box 35000 Billings Mt 59107- 5000									I	I			General pro mining comment	I	I
Ryan Zinke Montana representative	6/28/2016	222 north 32nd st Suite 900 billings MT 59101									I	I			General pro mining comment	I	I
Wild Earth Guardian Form Letters	7/22/2016	Submitted by email	I	I					I						Contains multiple duplicate form letters from single individuals	4,245	I
l Support Spring Creek Form Letters	7/22/16- 7/26/16	Submitted by email									I	I			Contains multiple duplicate form letters from single individuals	2,079	I
Senator Steve Daines (MT)	7/14/2016	320 Hart Senate Office Building Washington, DC 20510									I	I			Letter from US Senator in support of spring creek mine and jobs	I	I
		Total by Topic	4	3	2	5	I	3	5	5	12	12	3	4		6,347	25
		Percent of Total Number of Comments	16.0%	12.0%	8.0%	20.0%	4.0%	12.0%	20.0%	20.0%	48.0%	48.0%	12.0%	16.0%			

LBAI EA Review Comment Response Log

Commenter	Comment	Response	Final Revision
USFWS	Sprague's pipit is no longer T&E (as of 4/5/16), status in EA should be updated	OSMRE is in agreement with the comment	Sections 3.3.4.1 and 4.10.4.1 have been revised to remove the discussions for the Sprague's pipit
USFWS	Typos on page 3-19, Sec 3.3, Wildlife and page 3- 20, Sec 3.3.2 Raptors (Remnant text typos)	Couldn't find errors	None
USFWS	Page 3-20 Sec 3.3.3 Sage grouse. This section needs to reference most current Montana executive order No. 12-2015	OSMRE is in agreement with the comment	Section 3.3.3 has been revised to update the Executive Order (EO) number and include an explanation of the effect of the EO on existing operations
USFWS	Section 3.3 should include discussion regarding how elements of Executive Order No. 12-2015 apply or do not apply to the project. A required state permit is not referenced in EA, project coordination with Montana department of natural resources and conservation, Conservation and Resource development division regarding order No. 12-2015 recommended	OSMRE is in agreement with the comment	Section 3.3 has been revised to correctly reference EO 12-2015. OSMRE has revised the section 4.10.3.1.1 of the EA to include discussions regarding how the Proposed Action is affected by EO 12-2015

Commenter	Comment	Response	Final Revision
USFWS	Page 4-4 table 4-1: says mitigation would be required for loss of "critical grouse areas". Recommend specifically describing the mitigation in the EA. Recommend a compensatory mitigation proposal be commensurate with the degree of impacts, offset unavoidable impacts remaining after application of avoidance and minimization measures and provide a net conservation gain for grouse	OSMRE understands the concerns regarding the potential effects to sage-grouse. Executive Order 12-2015 outlines circumstances that require compensatory mitigation	As stated in the revised section 4.10.3.1.1, the tracts included in the Proposed Action are entirely within SCM's SMP C1979012 permit boundary and are not subject to Executive Order 12-2015, which requires compensatory, mitigation. SCC is currently operating under an approved HRRP, which includes measures to reduce impacts to sage-grouse and establish or enhance post-mine wildlife habitat
USFWS	Page 4-4 table 4-1 states a falcon nest site will be mined. Discuss direct and indirect effects and mitigation in section 4.10.2 Raptors. Page B-3 of appendix B under (g) Reclamation and wildlife states that SCCC will mitigate according mitigation plan outlined in appendix C. USFVVS could not find this plan in appendix C	Table 4-1 incorrectly indicated that a prairie falcon nest would be mined	Table 4-1 has been revised to remove the reference to removal o the prairie falcon nest

Commenter	Comment	Appendix E Response	Final Revision
USFWS	Page 4-29 through 4-31 GRSG sections 4.10.3.1 and 4.10.3.3. Projected indirect effects to leks from mine proximity should be discussed. Including possible abandonment due to disturbance. Include clear descriptions of impact avoidance and minimization measures in EA	OSMRE understands the concerns regarding the potential effects to sage-grouse. Executive Order 12-2015 outlines circumstances that require compensatory mitigation	As stated in the revised section 4.10.3.1.1, the tracts included in the Proposed Action are entirely within SCM's SMP C1979012 permit boundary and are not subject to Executive Order 12-2015, which requires compensatory mitigation.
USFWS	Sec 4.10.3.3 states that "the plan is included in Section 17.24.312 of SMP C1979012 (SCC 2014). USFVVS could not find the habitat recovery and replacement plan, and SCC 2014 is not in reference list. Recommend summary of HRRP and impact avoidance, minimization, and compensation measures	OSMRE is in agreement with the comment	Section 4.10.3.3 has been revised to include a summary of the HRRP

Commenter	Comment	Response	Final Revision
USFWS	Throughout EA there is reference to SCM's participation in a large- scale conservation strategy. USFWS assumes this a reference to Thunder Basin Grasslands Prairie Ecosystem Association Candidate Conservation Agreement with Assurances (CCAA), Candidate Conservation Agreement (CCA), and Conservation Agreement (CA). EA should note that this agreement is not finalized, and summarize agreement and measures SCM will take	OSMRE is in agreement with the comment	Section 4.10.3.1.1 has been revised to include a detailed discussion of the Thunder Basin Grasslands Prairie Ecosystem Association. Page 4-34 in section 4.10.3.3 has been revised to add the TBGPEA participation as a mitigation measure
USFWS	Page 4-31 Section 4.10.4.1.1. A determination of effect should be provided for black-footed ferret	OSMRE is in agreement with the comment	Section 4.10.4.1.1 has been revised to add a determination of effect for the black-footed ferret
Linn Barrett	Recommends that OSM adopt the No Action Alternative to stop air and water contamination and carbon pollution	OSMRE understands the concerns regarding the potential effects regarding air and water contamination. The purpose of an EA is to describe the impacts of the proposed action. OSMRE analyzed the impacts on air and water resources for the both the no action and the Proposed Action in Section 4.4 and 4.5, respectively. These impacts, as well as impacts to other resources, are considered by the decision maker before a decision is made on the final agency action.	None
Dr. Emerson Bull Chief	"I noticed that there is not consultation with tribes in inadvertent discoveries. That section is in Appendix B (a) (4). Is it still possible to add this stipulation?"	OSMRE understands the concerns regarding inadvertent cultural resources discoveries	Section 4.12.4 has been added to the EA to address unanticipated cultural resources discoveries

Commenter	Comment	Appendix E Response	Final Revision
Cheyenne and Arapaho Tribal historic Preservation Office	If inadvertent discoveries are made, please stop work and notify THPO immediately	OSMRE understands the concerns regarding inadvertent cultural resources discoveries	Section 4.12.4 has been added to the EA to address unanticipated cultural resources discoveries and to include a commitment to consult with THPO
Holland and Hart	EA should explain how binding legal requirements inform and limit OSMRE's environmental analysis. Recommends expanding sec 1.2.1 with key legal principles	OSMRE understands the concerns regarding the legal requirements binding and limiting OSMRE's NEPA analysis. Section 1.2.1 currently includes references to BLM's leasing decision and MDEQ documents.	Section 1.2.1 has been revised to include more detailed information regarding specific documents used in the analysis and section 1.4 has been revised to provide additional information discussing the legal foundation for the EA
Holland and Hart	EA should consistently describe serious adverse consequences that would result from a decision to vacate the 2012 SCM mining plan. Such as inability to reclaim until new mine plan is issued	OSMRE understands the concerns regarding adverse impacts resulting from a decision to vacate the SCM mining plan. Chapter 4 includes discussions regarding an orderly shutdown process, which would require revisions to SMP C1979012 before reclamation proceeds	None
Holland and Hart	EA should expand Chapter 4 discussion of topography and physiography to summarize the status and pace of reclamation at SCM	OSMRE is in agreement with the comment	Section 4.2.1.1 has been revised to update the direct and indirect effects discussion related to Topography and Physiography

Commenter	Comment	Appendix E Response	Final Revision
Holland and Hart	EA should use consistent impacts language for each resource. In sec 4.1/p.4-1 OSMRE commits to using a "common scale", however terms that aren't in the scale are used in chap 4	OSMRE is in agreement with the comment	Impacts discussions throughout the EA have been updated to consistently use "common scale" terminology
Holland and Hart	Sec 2.1 notes that OSM will use the 18 Mtpy rate proposed by SCM, however it is permitted for up to 30 Mtpy. Clarify that the 18 Mtpy is not a cap and SCM may mine up to limits in air quality permit	OSMRE understands that the EA process does not set the production rate but rather analyzes the impacts based on an estimated annual recovery rate. OSMRE is analyzing the impacts to resources at 18 Mtpy because that is the current best estimate of the actual coal mining that will occur at SCM; however, we recognize that this is not a limit on production. Instead, the mine can recover coal at a rate best suited for the current demand and economic conditions as long as that rate does not exceed the maximum rate prompted under the most current WDEQ air quality permit. SMP C197012 does not set the maximum production rate	Section 2.1 has been revised to clearly state that the recovery rate is set by the most current air quality permit
Holland and Hart	Table 2-1 incorrectly shows that the No Action Alternative life of mine acres to be disturbed is 553.8, should be 5,553.8	OSMRE is in agreement with the comment	Table 2-1 has been revised to correct the error
Holland and Hart	Table 4-1 added disturbance row incorrectly shows additional disturbance as 1,224 acres (554.2 acres already disturbed), should state 503.7 acres (124.2 acres already disturbed)	OSMRE is in agreement with the comment	Table 4-1 has been revised to correct the error
Holland and Hart	Sec 4.3.2/p 4-6 describes status of CBNG wells. Clarify that the CBNG field near the project area (CX field) had been closed and abandoned	OSMRE is in agreement that CBNG production from the CX Field has declined /stopped in recent years	Section 4.3.2 has been revised to indicate that no production from the CX Field has been reported since 2013

Commenter	Comment	Appendix E Response	Final Revision
Holland and Hart	Sec 4.4.1.1.1/p 4-8 Clarify why 2016 and 2018 were selected as high PM 10 years	Section 4.4.1.1.1 does include a statement as to why the two years were selected as the worst-case years	None
Holland and Hart	Sec 4.4.2.1.1/p 4-10 states that NOx emissions are shown on map 4-1, however map 4-1 only shows particulate emissions. Revise map to conform with narrative	OSMRE understands the concerns regarding apparent omission	NOx modeling was conducted but maximum concentrations locations were not provided in the modeling report. At stated in the EA., MDEQ does not require modeling for NOx. Values were provided to indicate that NOx emissions would not exceed MDEQ standards. The text referring to NOx locations on map 4-1 were removed. No changes to map 4-1 were made
Holland and Hart	Sec 4.4.4.1.1/p 4-13 states that GHG emissions for proposed action are "moderate", they should be described as "negligible"	The commenters concerns regarding the potential effects regarding overstating the impacts of GHG emissions were based on the small percentage of GHG emissions from coal mined at the SCM when compared to national and global emissions levels	The direct and indirect effects in section 4.4.4.1.1 have been revised to "minor" based on the fact that emissions would remain constant and because 2016-2021 emission are estimated to represent only 0.54 percent of the projected 2020 U.S. CO2 emissions; therefore, impacts would be potentially detectable, but slight meeting the definition o "minor" as described in the EA.

6		Appendix E	
Commenter	Comment	Response	Final Revision
Holland and Hart	Table 4-3 lists estimated emissions of 5 pollutants for years 2012-2015 and 2018-2021, include estimates from 2016 and 2017	OSMRE is in agreement with the comment	Table 4-3 has been revised to reflect 2016- 2021 emissions
Holland and Hart	Sec 4.4.3.2/p 4-13 clarify which, if any, Class I areas are included in cumulative effects	OSMRE understands the concerns regarding the Class I designated areas	Section 4.4.3.2 has been revised to included additional discussion of Class I area included in the EA
Holland and Hart	Sec 4.4.4.1.1/p 4-13 says " the total estimated CO2e emissions at the SCM" but references emissions from combustion and rail transport. Update narrative	OSMRE understands the concerns regarding the discussion of mine- related GHG emissions vs emissions related to transportation and combustion. The breakdown of emission sources will allow an evaluation of mine-related emissions and downstream emissions	Sections 3.1.4.4 and 4.4.4.1.1 have been revised to distinguish between GHG emissions associated with the mining process and emissions associated with transportation and combustion and to state that GHG emissions calculations included rail transport to destination locations
Holland and Hart	Revise table 4-4 as shown in comment	OSMRE understands the concerns regarding the discussion of mine- related GHG emissions vs emissions related to transportation and combustion	Table 4-4 has been revised to distinguish the mine related GHG emissions and the transportation and combustion related emissions
Holland and Hart	Sec 4.4.4.2 fails to distinguish between emissions at the mine and emissions from downstream sources	OSMRE understands the concerns regarding the discussion of mine- related GHG emissions vs emissions related to transportation and combustion (downstream emissions)	Section 4.4.2 has been revised to distinguish between mine-related emissions and downstream emissions

Commenter	Comment	Appendix E Response	Final Revision
Holland and Hart	Revise table 4-5 to conform with revised table 4-4	OSMRE understands the concerns regarding the discussion of mine- related GHG emissions vs emissions related to transportation and combustion	Table 4-5 has been revised to distinguish the mine related GHG emissions and the transportation and combustion related emissions
Holland and Hart	Assumption of significant reduction of CO2e emissions from no action alternative is misleading. Does not account for utilities replacing SCM coal with coal from other mines. CO2 emissions would likely stay level under no action alternative	OSMRE understands the concerns regarding the potential that under the No Action Alternative, coal may be replaced by coal from other locations; however, this is speculative and not supported, and there are other potential scenarios that could occur such as power plant shut down or decommissioning of generator units	None
Holland and Hart	Sec 4.4.4.2/p4-15 description of % of energy related GHG emissions is incomplete	OSMRE understands the concerns regarding the cumulative effects of the Proposed Action	Section 4.4.4.2 has been revised to update the GHG discussion
Holland and Hart	Sec 4.4.5/p 4-16 clarify that utilities will burn other coal if no action alternative is chosen, CO2 emissions unlikely to change	OSMRE understands the concerns regarding the potential that under the No Action Alternative, coal may be replaced by coal from other locations; however, this is speculative and not supported, and there are other potential scenarios that could occur such as power plant shut down or decommissioning of generator units	None
Holland and Hart	Sec 4.4.4.3/p 4-15 states that 97% of GHG is not controlled by SCM. When including rail transportation should be over 99%	OSMRE is in agreement with the comment	Section 4.4.4.3 has been revised to change the percentage for 97% to 99%

Commenter	Comment	Appendix E Response	Final Revision
Holland and Hart	Sec 4.4.5/p 4-16 social cost of carbon section needs updates to address the apparent misleading term "social cost of carbon", the fact that OSMRE has no authority to regulate GHGs, and state that OSMRE will not use the social cost of carbon in the analysis	OSMRE understands the concerns regarding the discussion of the social cost of carbon. The social cost of carbon issue is discussed in Section 4.4.5.2. which states that OSMRE has elected not to quantify the social cost of carbon. OSMRE believes that the discussion in 4.4.5.2 adequately covers the issue of the social cost of carbon	None
Holland and Hart	Sec 4.5.1.1.1/p 4-17 acreages are incorrect, update narrative with correct acreages	OSMRE is in agreement with the comment	Section 4.5.1.1.1 has been revised to update the acres
Holland and Hart	Sec 4.5.1.1.1/p 4-19 to 4- 21 maps 4-2, 4-3, 4-4 have faults that are mislabeled (with respect to movement direction) and need to explain drawdown contours	OSMRE is in agreement with the comment	Maps 4-2, 4-3, and 4-4 have been revised to correctly reflect conditions at the mine
Holland and Hart	Sec 4.6.1.1/p4-24 states that there are no AVFs in lease, Sec 4.6.1.2 states that mining has impacted AVFs	OSMRE is in agreement with the comment	Section 4.6.1.2 has been revised to correct the error
Holland and Hart	Clarify that there are no jurisdictional wetlands in the SCM permit, therefore no impacts	OSMRE is in agreement with the comment	Section 4.7.1.1 and 4.7.1.2 have been revised to add text regarding jurisdictional wetlands

Commenter	Comment	Appendix E Response	Final Revision
Holland and Hart	Sec 4.9.1.1/p 4-26 states that long-term impacts on reclaimed lands include loss of habitat/carrying capacity. Clarify that reclamation is performed according to regulatory standards and recent data indicate positive impact on wildlife habitat	OSMRE is in agreement with the comment	Section 4.9.1.1 has been revised to indicate that reclamation at the SCM is done according to MDEQ standards
Holland and Hart	Sec 4.10/p 4-27 should include positive impacts of reclamation on wildlife	OSMRE considered the benefits on wildlife. For example, the EA states throughout the wildlife section that "the reclamation of any GRSG habitat outlined by the existing HRRP would fulfill the reclamation requirements for mule deer and pronghorn and would provide quality habitat for both big game and grouse that might be impacted by the Proposed Action."	None
Holland and Hart	Sec 4.10.2.1.1/ p 4-29 talks about "reduced number" of raptors. Clarify this statement	OSMRE is in agreement with the comment	Section 4.10.2.1.1 has been revised to replace the word "reduced" with "limited" to indicate low number of nesting raptors and to add the word "only". The continuation of the sentence provides an explanation of the wording
Holland and Hart	Sec 4.10.4.1/p4-31 uses word "minimal". Minimal is not part of "common scale"	OSMRE is in agreement with the comment	Section 4.10.4.1 has been revised to describe effects using the common scale discussed in section 4.1
Holland and Hart	Sec 4.12.1.1/ p4-33 states that a plan for 24BH1748 is pending. Mitigation has been completed for this site	OSMRE is in agreement with the comment	Section 4.12.1.1 has been revised to correct the status of the mitigation

Commenter	Comment	Appendix E Response	Final Revision
Holland and Hart	Sec 4.14.1.1/p4-34 states that direct and indirect effects of noise are moderate to substantial. How is this measured and how is it substantial?	OSMRE understands the concerns regarding the noise discussion	Section 4.14.1.1 has been revised to distinguish between noise in the immediate vicinity of the mine compared to noise effects at more distant locations.
Holland and Hart	Sec 4.15.1.1/P 4-35 includes Big Horn County Road 380 among potentially impacted roads. It is 3 miles away from SCM does it need to be in the analysis? Table 4-6 states that new road crossings would need to be constructed. No new road crossings need to be constructed for this actions. table 4-6 also states that "some features" of mining would be visible from US 87, this statement is incorrect	OSMRE is in agreement with the comment	Section 4.15.1.1 has been revised to remove the reference to County Road 380. Table 4-6 has been revised to remove reference to new crossings and to US 87
Holland and Hart	Sec 4.16.1.1/P 4-36 states that non-hazardous waste is disposed on site. SCM's solid waste landfill has been closed and now municipal wastes are now shipped off-site. Need to describe waste generation and handling better	OSMRE is in agreement with the comment	Section 4.16.1.1 has been revised to add a more detailed discussion of hazardous and solid wastes, including disposal sites

Commenter	Comment	Response	Final Revision
Holland and Hart	Sec 4.17.1.1/p 4-37 discussion of socioeconomics does not include fed royalties which are estimated at approximately \$146 million for coal in MTM 94378. need to clarify how much money will go to Montana and the federal government (SCM estimates 236 million and 143 million respectively over the next 5 years)	OSMRE understands the concerns regarding the misrepresentation of royalties. The original EA discussed only the revenues from royalties	Section 4.17.1.1 has been revised to indicate the entire revenue sources.
Holland and Hart	Sec 4.17.1.2/P4-37, there is no discussion of the number of direct and indirect jobs loss under the no action alternatives. This section also contains an unrelated discussion about disturbance	OSMRE is in agreement with the comment	Section 4.17.1.2 has been revised to add the negative effects from the loss of jobs.
Holland and Hart	Sec 4.19 Table 4-6/p 4-39. description of topography and physiography line is incomplete. Wording about county road 380 and US 87 needs to be updated based on previous comment	OSMRE is in agreement with the comment	Table 4-6 has been revised to remove the reference to County Road 380 and US 87
Holland and Hart	Clarify scope of analysis stated in the first paragraph of the FONSI	OSMRE is in agreement with the comment	The FONSI has been revised to more clearly state the scope of the analysis

Commenter	Comment	Response	Final Revision
Holland and Hart	Page 2 of FONSI 2nd paragraph states that the proposed action would authorize mining at a maximum rate of 18 million tons per year. OSMRE is not setting a mining cap on coal production, but is using 18 Mtpy as an average for analysis	OSMRE is in agreement with the comment	Page 2 of the FONSI has been revised to indicate that OSMRE is not setting a cap on production
Holland and Hart	Clarify cultural resource discussions: site 24BH1737 has been mitigated and site 24BH1748 will be mitigated	OSMRE is in agreement with the comment	Section 4.12.1.1 has been revised to update the status of cultural resources mitigation
Holland and Hart	Last sentence under #9 /p6 on FONSI has "would be" repeated	OSMRE is in agreement with the comment	The FONSI has been revised to correct the error
Gov. Steve Bullock	Letter in support of mining, concerned about losing jobs	OSMRE understands the concerns regarding the potential effects from the loss of jobs and discussions related to this issue are included in this EA	Sections 4.17.1.1 and 4.17.1.2 have been revised to include additional discussions regarding the negative effects of job losses
Gov. Matt Mead	Letter in support of mining, concerned about losing jobs	OSMRE understands the concerns regarding the potential effects from the loss of jobs and discussions related to this issue are included in this EA	Sections 4.17.1.1 and 4.17.1.2 have been revised to include additional discussions regarding the negative effects of job losses
Caleb Laieski	General comment about carbon pollution and destruction of public land	OSMRE understands the concerns regarding the potential effects from impacts to public lands and discussions related to this issue are included in Sections 4.4.4 (GHG) and 4.11 (Ownership and Use of the Land) in this EA	None

Commenter	Comment	Response	Final Revision
Lindlief Hall Law Office	Concerned with water quality and effects on the surface and groundwater in the area	OSMRE understands the concerns regarding the potential effects from impacts to surface and groundwater quality and discussions related to this issue are included in Sections 4.5.1 and 4.5.2, respectively, in this EA	None
Billings Chamber of Commerce (Bruce MacIntyre)	Supporting mining because of the economic benefits	OSMRE understands the concerns regarding the potential negative effects to the economy resulting from the selection of the No Action Alternative. Discussions are included in the EA related to this issue	Sections 4.17.1.1 and 4.17.1.2 have been revised to include additional discussions regarding the negative effects of the No Action alternative
Beauford Munson	Supporting mining because of the economic benefits	OSMRE understands the concerns regarding the potential negative effects to the economy resulting from the selection of the No Action Alternative. Discussions are included in the EA related to this issue	Sections 4.17.1.1 and 4.17.1.2 have been revised to include additional discussions regarding the negative effects of the No Action alternative
Northern Plains Resource Council	Requesting a 2 week extension of the comment period	OSMRE evaluated the request and extended the time for review	None
Northern Plains Resource Council	OSM, BLM ,and MDEQ should prepare an EIS for the proposed action	OSMRE has completed the LBA1 EA to determine if there would be significant effects as a result of approving the mining plan modification or if an Environmental Impact Statement (EIS) is required. OSMRE has properly and fully analyzed the direct, indirect and cumulative impacts in this EA in accordance with CEQ regulations. In NEPA documents, significance is determined by context and intensity as defined by CEQ regulations at 40 CFR 1508.27. The impacts to all resources is analyzed in the EA in chapters 4 and 5, and the rationale for the conclusions reached is provided. For the reasons described in the FONSI, we have determined that there are no significant impacts for the preferred alternative (the Proposed Action). Thus, an EIS is not warranted	None
Northern Plains Resource Council	Concerned that reclamation was not sufficiently analyzed	The status of reclamation activities is included in section 2.2.2. This discussion states that reclamation, as determined using MDEQ bond release phases, is progressing according to responsibilities included in SCM's MDEQ-approved SMP C1979012 and SCM's BLM-approved R2P2	Section 4.2.1.1 has been revised to include additional discussions on reclamation

Commenter	Comment	Response	Final Revision
Northern Plains Resource Council	Table 2-2 has discrepancies between acreage and "Ratio of Total" data for 2015	OSMRE is in agreement with the comment	The values under 2015 Ratio of Totals were incorrect and Table 2-2 has been revised to correct the error. The 2015 acres did not change.
Northern Plains Resource Council	Draft EA fails to evaluate contemporaneous reclamation (or lack thereof) at SCM	Contemporaneous reclamation was addressed in section 4.9.1.1. The discussion was updated to include reference to MDEQ regulatory standards	Section 4.9.1.1 has been revised to add reference to MDEQ regulatory standard ARM 17.24.3
Northern Plains Resource Council	Concerned with the fact that there are 0 acres that have satisfied the requirements for phase 4 bond release	OSMRE understands the concerns related to bonding. As presented in section 2.2.2, the remaining portion of the bond (Phase IV) may be released after the permittee has successfully completed all surface coal mining and reclamation activities and all disturbed lands within any designated drainage basin (emphasis added) have been reclaimed in accordance with the Phase I, II, and III requirements. The requirement for completion of all reclamation within the drainage basin reduces the acreage of reclamation bond released incrementally within a drainage basin until the entire drainage basin has been reclaimed	None
Northern Plains Resource Council	OSM failed to evaluate a reasonable range of alternatives	Section 2.1 includes a full analysis of all reasonable alternatives. Reasonable alternatives include those that are practical or feasible from the technical and economic standpoint and using common sense, rather than simply desirable from the standpoint of the applicant. Thus, OSMRE reasonably evaluated two options — the No Action and Proposed Alternatives — which were determined, through scoping, to be practical or feasible. OSMRE did consider, but eliminate from detailed analysis other alternatives as described in Section 2.1.3	None
Northern Plains Resource Council	Impacts to climate of the proposed action are downplayed and dismissed in the draft EA	OSMRE understands the concerns regarding addressing impacts to the climate	The discussion on GHG/climate in sections 4.4.4 and 4.4.5 have been updated to include the CEQ's new guidance on addressing GHGs and add GHG effects of the Proposed Action on the environment
Northern Plains Resource Council	OSM failed to include vented methane in its assessment of GHG emissions	Vented methane was included in the GHG calculations, as stated in section 3.1.4.4	None

Commenter	Comment	Response	Final Revision
Northern Plains Resource Council	Production estimates in Draft EA are outdated and do not reflect recent developments in western coal markets	Production estimates included in the EA were based on the most current production numbers available, as determined from 2015 numbers obtained from the Montana Coal Council (mtcoal@aol.com)	None
Ellen Pfister	NOX levels should be monitored closer to homes next to the mining area	OSMRE understands concerns regarding NOx. The SCM is currently operating under the jurisdiction of Montana Air Quality Permit #1120-012. Section 3.1.4.2 and 4.4.2.1.1 include discussions of current and estimated NOx emissions at the mine. Results from currently active AQS monitoring sites in Rosebud County nearest to the SCM were well below the NAAQS 98th percentile concentration of 188 μ g/m3 (0.100 ppm) and below the MAAQS 98th percentile concentration of 608 μ g/m3 (0.30 ppm). These standards are in place to protect the public. The fact that NOx levels adjacent to the SCM are below the NAAQS and MAAQS indicates that effects from NOx levels on the public would be moderate and short term	None
Ellen Pfister	Asks about phase 4 bond release and its relation to the hydrologic balance	For any particular acre of the mine, the physical measures necessary for implementing drainage control are established during Phase I of reclamation, which consists of backfilling, regrading, and drainage control. The MDEQ reviews and approves regraded surface configurations prior to topsoil placement. Phase IV bond release in Montana ensures hydrologic reclamation has occurred. For Phase IV bond release to occur in Montana, an entire drainage must be reclaimed to the Phase IV criteria before any final bond release can take place. Phase IV bond release would only occur after Phases I, II, and III have been completed	None
Ellen Pfister	Page 3-13 Section 3.2.1., 4th paragraph is incomplete	Section 3.2.1 describes the current groundwater conditions (groundwater quality, groundwater flow, and the effects of CBNG production) at the SCM. These discussions are carried forward in Section 4.5.1 to assess the impacts to groundwater	None
Ellen Pfister	Concerned with reclaimed vegetation nutrition values	OSMRE understands concerns regarding reclamation. The SCM is required to reclaim according to regulations and guidelines MDEQ regulatory standard ARM 17.24.3. In addition, reclamation is progressing according to responsibilities included in SCM's MDEQ- approved SMP C1979012 and SCM's BLM-approved R2P2. Phase III bond release in granted only when revegetation has met the post- mining land use, which is rangeland and wildlife. This implies that the vegetation must have the nutritional value to sustain livestock and wildlife use	

Commenter	Comment	Response	Final Revision		
Ellen Pfister	Page 3-24 section 3.4 cultural resources 2nd paragraph ends in an incomplete sentence	OSMRE could not locate the reference incomplete sentence	None		
Ellen Pfister	Concerned with reclamation	OSMRE understands concerns regarding reclamation. The SCM is required to reclaim according to regulations and guidelines MDEQ regulatory standard ARM 17.24.3. SCC is required to submit annual reports to MDEQ that provides a detailed discussion of the amount and status of reclamation	Section 4.9.1.1 has been revised to add reference to MDEQ regulatory standard ARM 17.24.3		
Ellen Pfister	Concerned with aquifer reclamation and water quality	OSMRE understands concerns regarding aquifer restoration and water quality. Section 4.5.1 provides a discussion of groundwater quality effects. OSMRE has evaluated the potential effects and has determined the direct and indirect effects to groundwater resources resulting from the Proposed Action are expected to be moderate and short term on all tracts due to aquifer removal. Montana State regulations require surface coal mine permitees to replace any domestic, agricultural, industrial, or any other legitimate use groundwater supplies if, as a result of mining, a supply is diminished, interrupted, or contaminated, to the extent of precluding use of the water	None		
Sierra Club	Concerned with climate impacts	OSMRE understands concerns regarding climate impacts. OSMRE has included discussions of climate change impacts in sections 4.4.4 and 4.4.5. Climate impacts would be potentially long-term, but any contribution to climate change associated with direct/indirect emissions from mining of the LBA1 tracts would be minor and would diminish after the life of the mine	Section 4.4.4 and 4.4.5 have been revised to include discussions of new CEQ guidance related to GHG and climate change specific to NEPA analysis.		
Sierra Club	OSM hasn't met its NEPA obligations related to providing detailed analysis that will be "useful to a decision maker in deciding whether, or how, to alter [a project] to lessen cumulative environmental impacts."	OSMRE understands concerns regarding NEPA compliance. NEPA procedures and obligations are fully discussed in Chapter 1 and Chapter 4 provides a full disclosure of environmental direct, indirect, and cumulative impacts to meaningfully inform the public of the magnitude and consequences of these impacts	None		

Appendix E **Final Revision** Commenter Comment Response Sierra Club OSM hasn't performed a OSMRE understands concerns regarding GHG emissions. GHG Section 4.4.4 and 4.4.5 meaningful analysis of discussions are included in section 3.1.4.4 and in section 4.4. OSMRE have been revised, as GHG emissions. OSM has utilized the 2016 final CEQ guidance on consideration of GHG and appropriate, to include consideration of the needs to do more than climate change during NEPA analysis to the extent practicable just compare GHG 2016 final CEQ guidance emissions to state and related to GHG and national totals climate change specific to NEPA analysis. The CEQ guidance recommends that agencies consider the potential effects of a proposed action on climate change as indicated by assessing GHG emissions, and the effects of climate change on a proposed action and its environmental impact OSMRE understands concerns regarding GHG and the social cost of Sierra Club Concerned with lack of None carbon. The social cost of carbon is discussed in section 4.4.5.2. detail in GHG analysis, OSMRE has utilized the 2016 final CEQ guidance on consideration of such as the social cost of GHG and climate change during NEPA analysis to the extent practicable carbon OSMRE understands concerns regarding continued coal combustion. Sierra Club OSM must analyze how While not specific to Current conditions and effects related to coal combustion are GHG reduction targets, the proposed mine discussed in sections 3.1.4.3.2, 3.1.4.4, and 4.4. OSMRE has utilized the Section 4.4.4 and 4.4.5 expansion and continued 2016 final CEQ guidance on consideration of GHG and climate change coal combustion from have been revised to during NEPA analysis to the extent practicable SCM may affect the include discussions of country's ability to meet CEQ guidance related to its national and GHG and climate change international GHG specific to NEPA reduction targets analysis.

Commenter	Comment	Appendix E Response	Final Revision
Thunder Basin Coal Company	Concerned that an additional EA was required on an approved mine plan	OSMRE understands the concerns regarding the need for an additional EA for an action that had already been approved. Pursuant to NEPA, agencies can reevaluate effects to proposed actions on the basis of new information, which OSMRE is doing after the Court's January 21, 2016 decision. At the time of the Court's decision, OSMRE determined that a significant amount of time had elapsed since the original EA was completed for the BLM leasing process and that updates were required to address new regulations and to incorporate new data	None
Thunder Basin Coal Company	Noted that a judicial decision that expanded the air quality analysis has been overturned	Thank you for the information	None
Treasure State Resources Association	Concerned about economic impacts of closing mine	OSMRE understands the concerns regarding the economic effects of closing the mine. Additional discussions have been added to address the negative effects of mine closure on the economy of the state of Montana	Section 4.17 has been revised to include additional discussions on the positive effects of the Proposed action and the negative effects of closing the mine (the No Action Alternative)
Western Fuels Association	Concerned that an additional EA was required	OSMRE understands the concerns regarding the need for an additional EA for an action that had already been approved. Pursuant to NEPA, agencies can reevaluate effects to proposed actions on the basis of new information, which OSMRE is doing after the Court's January 21, 2016 decision. At the time of the Court's decision, OSMRE determined that a significant amount of time had elapsed since the original EA was completed for the BLM leasing process and that updates were required to address new regulations and to incorporate new data	None

Commenter	Comment	Response	Final Revision
Wild Earth Guardians	Concerned that no valid lease has actually been issued and OSM has no authority to review and recommend whether to approve mining	BLM prepared an Environmental Assessment for Spring Creek Coal Lease by Application MTM 94378 EA# MT-020-2007-34. After providing the public a 30-day public comment period and after conducting a public hearing on the proposed lease sale in Billings, MT, BLM issued a FONSI for the modified lease on March 2, 2007. BLM offered lease MTM 94378 for competitive sale on April 17, 2007. BLM signed and issued lease MTM 94378 to SCC on November 9, 2007 with an effective date of December 1, 2007. This information is included in Section 1.2 of this EA. OSMRE has no authority to determine the validity of a federal coal lease. And OSMRE is not aware of a decision by BLM—the agency responsible for issuing and managing the lease—or an administrative or judicial tribunal that has determined that the MTM 94378 lease is not valid	None
Wild Earth Guardians	Concerned that there is no EIS	OSMRE understands the concerns regarding the level of NEPA analysis. According to NEPA guidance provided in BLM Handbook H-1790-1, an EA is intended to be a concise public document that provides sufficient evidence and analysis. OSMRE has completed the EA process and has not identified significant negative effects. for determining the significance of effects from a proposed action (40 CFR 1508.9) and that serves as a basis for reasoned choice. Based upon the EA analysis, either an EIS or a FONSI will be prepared.	Section 1.2.1 (Statutory and Regulatory Background) and sectio 1.4 (Regulatory Framework and Necessary Authorizations) include the rationale for selecting an EA for the level of NEPA analysis. Chapter 4 of the EA contains an analysis of the potential impacts of the Proposed Action compared to the No Action Alternative. Based on the conclusions of that analysis, OSMRE determined that additional analysis in an EIS is not necessary

Commenter	Comment	Appendix E Response	Final Revision
Wild Earth Guardians	EA fails to address impacts of similar and cumulative actions	OSMRE understands the concerns regarding addressing impacts of similar and cumulative actions. Cumulative impacts discussions will be revised throughout the EA to clarify the estimates of cumulative impacts	Cumulative impacts discussions have been revised throughout the EA to clarify the estimates of cumulative impacts
Wild Earth Guardians	EA does not address the reasonably foreseeable impacts of coal exports	OSMRE understands the concerns regarding the potential effects of coal exports. The EA adequately assesses the effects of domestic consumption of the Proposed Action. As discussed in Section 1.2, approximately 27 percent of coal produced at the SCM was exported abroad. The impacts assessments for resources that might relate to exports were evaluated using total estimated annual production, which included coal that might be exported. Therefore, exporting the coal would not result in any significant effects not address in the EA	Sections 3.1.4.4 and 4.4.4.1.1 has been revised to state that GHG emissions calculations included rai transport to destination locations
Wild Earth Guardians	EA inappropriately dismisses assessing carbon costs	OSMRE understands concerns regarding GHG and the social cost of carbon. The social cost of carbon is discussed in section 4.4.5.2. OSMRE elected to use methods other than social cost of carbon because the GHG emissions associated with the project are mostly from the indirect effects of coal combustion and there is no consensus on the appropriate fraction of social cost of carbon tied to electricity generation that should be assigned to the coal producer	The social cost of carbon issue is discussed in Section 4.4.5.2, which explains that OSMRE ha elected not to quantify the social cost of carbor
Wyoming Mining association	Concerned about the evaluating air quality impacts based on the vacated WildEarth Guardians v. OSMRE, Nos. 15-1186 and 15-1236 (10th Cir. June 17, 2016) court decision. As such this vacated decision cannot serve as legal precedent for OSMRE.	OSMRE understands the concerns regarding the use of legal documents that have been vacated. While the evaluation of indirect air quality impacts may seem inappropriate to some, this issue is of great importance to others. NEPA requirements call for analyzing direct and indirect impacts of a Proposed Action. Please refer to the Final Guidance for Federal Departments and Agencies on Consideration of Greenhouse Gas Emissions and the Effects of Climate Change in National Environmental Policy Act Reviews at https://www.whitehouse.gov/administration/eop/ceq/initiatives/nepa/ghg- guidance for examples of scenarios that may require analysis of emissions.	None
Wyoming Mining association	Concerned about loss of jobs	OSMRE understands the concerns regarding the potential effects from the loss of jobs and discussions related to this issue are included in this EA	Sections 4.17.1.1 and 4.17.1.2 have been revised to include additional discussions regarding the negative effects of job losses

Appendix E						
Commenter	Comment	Response	Final Revision			
Yellowstone County Commissioners	Concerned about economy and loss of jobs	OSMRE understands the concerns regarding the potential effects from the loss of jobs and the negative effects to the economy and discussions related to this issue are included in this EA	Sections 4.17.1.1 and 4.17.1.2 have been revised to include additional discussions regarding the negative effects of job losses			
		OSMRE understands the concerns regarding the potential effects from the loss of jobs and the negative effects to the economy and discussions related to this issue are included in this EA	Sections 4.17.1.1 and 4.17.1.2 have been revised to include additional discussions regarding the negative effects of job losses			
l support Spring Creek Form Letters	Concerned about jobs and economy, pro mining. Multiple submissions upset with EA process. Contains unknown number of duplicate submittals by single individuals	OSMRE understands the concerns regarding the potential effects from the loss of jobs and the negative effects to the economy and discussions related to this issue are included in this EA	Sections 4.17.1.1 and 4.17.1.2 have been revised to include additional discussions regarding the negative effects of job losses			
Senator Steve Daines	Concerned about economy and loss of jobs	OSMRE understands the concerns regarding the potential effects from the loss of jobs and the negative effects to the economy and discussions related to this issue are included in this EA	Sections 4.17.1.1 and 4.17.1.2 have been revised to include additional discussions regarding the negative effects of job losses			

Appendix F

APPENDIX F

GREENHOUSE GAS EMISSIONS CALCULATIONS (Completed by WWC Engineering)

Direct		Emission Factor	Unit Used	Tonnes CH4	Kg CO2-e	Tonnes CO2-e	
uel	Diesel (Gal.)	10.15 Kg CO2/gal	4,182,346	42,701,753	42,450,812	42,451	1
	Gasoline (Gal.)	8.81 kg CO2/gal	65,371	573,957	575,919	576	
	Propane (Gal.)	3.8240 mmBtu/barrel X 63.07 kg CO ₂ /mmBtu X 1 barrel/42 gal	62,577	357,940	359,340	359	
	Sub total					43,386	1
Electricity	Electricity (Kwh)*	665.75lb CO2/MWh X 1 MWh/1000KWh X 1 Kg/2.2 lb X 1 tonne/1000Kg	63,119,000		19,076,603	19,077	1
Blasting	ANFO or Emulsion Use (Tonnes)	tonnes CO2/Tonne explosive*	17,520			2,701	1
Methane Release		(41 cf CH4/ton)*.4 [methane remaining after recovery]				142,833	1
	Sub total					207,997	1
Indirect							1
Rail	Transport of coal (one-way)	Recovered Tons X one-way miles			410,190,284	410,190	
	Rail Cars (round trip)	# Trips X Unloaded Train Tons X 2200 miles			161,377,512	161,378	
	Locomotives (round trip)	# Trips X Locomotive Tons X 2200 miles			37,654,753	37,655	
	Sub total					609,223	
Combustion		Kg CO2/short ton			28,807,592,000	28,807,592	Assumes all coal recovered would be combusted at power
	Sub total					29,416,815	1
	Grand Total					29,624,812	1

Variables

underes				
Tons mined	17,200,000 From SCC			
% Shipped to U.S. Power Plants	73% From SCC			
Tons Shiiped to U.S. Power Plants	12,556,000 Calculated (Not used as this analysis assumes that all coal recovered would be burned in power plants)			
Cars per Train	130 From SCC		Fuel	
Tons per Empty Car	23 http://www.bnsf.com/customers/equipment/coal-cars/ [see diagrams]	Direct	Electricity	19,077
Tons coal per Car	119 http://www.bnsf.com/customers/equipment/coal-cars/ [see diagrams]		Mining	145,535
Tons coal/trip	15,470 Calculated		Total Mining Sources	207,997
Tons per Unloaded Train (Cars Only)	2990 Calculated		Total Haulage	609,223
Locomotives Tons	200 http://www.4rail.net/reference_nam_bnsf_locos1.php	Indirect	Combustion	28,807,592
Tons per Unloaded Train - Total	3790 Calculated		Total	29,624,812
Tons per Loaded Train (Cars Only)	18,460 Calculated	0 1		
Ton Miles per Gallon	476 https://www.epa.gov/sites/production/files/2015-12/documents/emission-factors_nov_2015.pdf			817,22
Trips	1112 Calculated			
Railroad Miles (one way)	1,100 From SCC			
cf Mehtane/Ton coal	41 Need Source from Darryl			
methan recovery factor	0.4 Need Source from Darryl			
lbs CO2e/Mwh	665.7 https://www.epa.gov/sites/production/files/2015-12/documents/emission-factors_nov_2015.pdf			
Kg per lb	0.454			
Mwh per Kwh	0.100			
tonnes CO2/Tonne explosive	0.17 http://www.bhpbilliton.com/~/media/bhp/documents/society/regulatory/_coal/bma/cavalridgemineproject/creisgreen	housegases.pdf?la=en		
Kg CO2e/Gal. Diesell fuel	10.21 http://www.epa.gov/sites/production/files/2015-07/documents/emission-factors_2014.pdf			
Kg CO2e/Gal. Gasoline	8.78 http://www.epa.gov/sites/production/files/2015-07/documents/emission-factors_2014.pdf			
Kg CO2e/Gal. Propane	5.72 http://www.epa.gov/sites/production/files/2015-07/documents/emission-factors_2014.pdf			
Kg CO2e/Kwh	0.303 http://www.epa.gov/sites/production/files/2015-07/documents/emission-factors_2014.pdf			
Metric Tons/U.S. Tons	0.907			
CH4 Converstion to CO2e	25 http://www3.epa.gov/climatechange/Downloads/ghgemissions/US-GHG-Inventory-2015-Main-Text.pdf			
Combustion [CO2.ton]	1,675 https://www.epa.gov/sites/production/files/2016-03/documents/stationaryemissions_3_2016.pdf			
m3 per cubic foot	0.0283			
Kg per m3	0.7157			

Direct		Emission Factor	Unit Used	Tonnes CH4	Kg CO2-e	Tonnes CO2-e]
Fuel	Diesel (Gal.)	10.15 Kg CO2/gal	4,237,968	720,455	43,015,375	43,015	
	Gasoline (Gal.)	8.81 kg CO2/gal	71,906	734,160	633,492	633	
	Propane (Gal.)	3.8240 mmBtu/barrel X 63.07 kg CO ₃ /mmBtu X 1 barrel/42 gal	89,652	787,145	514,815	515	
	Sub total			010000000000		44,164	1
Electricity	Electricity (Kwh)*	665.75lb CO2/MWh X 1 MWh/1000KWh X 1 Kg/2.2 lb X 1 tonne/1000Kg	65,189,000		17,358,788	17,359]
Blasting	ANFO or Emulsion Use (Tonnes)	tonnes CO2/Tonne explosive*	20,267			613	
Methane Release		(41 cf CH4/ton)*.4 [methane remaining after recovery]				615,450,452]
1010 0910 30032007 04097 0505	Sub total					615,512,588	
Indirect							
Rail	Transport of coal (one-way)	Recovered Tons X one-way miles			7,232,662	7,233	
Press. 1	Rail Cars (round trip)	# Trips X Unloaded Train Tons X 2200 miles			2,686,991	2,687	
	Locomotives (round trip)	# Trips X Locomotive Tons X 2200 miles			626,965	627	
	Sub total					10,547	
Combustion		Kg CO2/short ton			442,500,000	442,500	Assumes all coal recovered would be combusted at power plant
2 P Mark 2 P P P Mark Colored V P	Sub total					453,047]
	Grand Total					615,965,635	1

Variables

Tons mined	17,700,000		Fuel	44,164	
% Shipped to U.S. Power Plants	73% From 5CC	Direct	Electricity	17,359	
Tons Shiiped to U.S. Power Plants	12,921,000 Calculated (Not used as this analysis assumes that all coal recovered would be burned in power plants)		Mining	615,451,065	
Cars per Train	130 From SCC		Total Mining Sources	615,512,588	
Tons per Empty Car	23 http://www.bnsf.com/customers/equipment/coal-cars/ [see diagrams]		Total Haulage	10,547	615,523,135
Tons coal per Car	119 http://www.bnsf.com/customers/equipment/coal-cars/ [see diagrams]	Indirect	Combustion	442,500	
Tons coal/trip	15,470 Calculated		Total	615,965,635	
Tons per Unloaded Train (Cars Only)	2990 Calculated	20 A.			
Locomotives Tons	200 http://www.4rail.net/reference_nam_bnsf_locos1.php				
Tons per Unloaded Train - Total	3790 Calculated				
Tons per Loaded Train (Cars Only)	18,460 Calculated				
Ton Miles per Gallon	476 https://www.epa.gov/sites/production/files/2015-12/documents/emission-factors_nov_2015.pdf				
Trips	1144 Calculated				
Railroad Miles (one way)	1,100 From SCC				
cf Mehtane/Ton coal	41 Need Source from Darryl				
methan recovery factor	0.4 Need Source from Darryl				
lbs CO2e/Mwh	665.7 https://www.epa.gov/sites/production/files/2015-12/documents/emission-factors_nov_2015.pdf				
Kg per lb	0.454				
Mwh per Kwh	0.100				
tonnes CO2/Tonne explosive	0.17 http://www.bhpbilliton.com/~/media/bhp/documents/society/regulatory/_coal/bma/cavalridgemineproject/creisg	eenhousegases.pdf?la=en			
Kg CO2e/Gal. Diesell fuel	10.21 http://www.epa.gov/sites/production/files/2015-07/documents/emission-factors_2014.pdf				
Kg CO2e/Gal. Gasoline	8.78 http://www.epa.gov/sites/production/files/2015-07/documents/emission-factors_2014.pdf				
Kg CO2e/Gal. Propane	5.72 http://www.epa.gov/sites/production/files/2015-07/documents/emission-factors_2014.pdf				
Kg CO2e/Kwh	0.303 http://www.epa.gov/sites/production/files/2015-07/documents/emission-factors_2014.pdf				
Metric Tons/U.S. Tons	0.907				
CH4 Converstion to CO2e	25 http://www3.epa.gov/climatechange/Downloads/ghgemissions/US-GHG-Inventory-2015-Main-Text.pdf				
Combustion [CO2.ton]	1,675 https://www.epa.gov/sites/production/files/2016-03/documents/stationaryemissions_3_2016.pdf				
m3 per cubic foot	0.0283				
Kg per m3	0.7157				

Direct		Emission Factor	Unit Used	Tonnes CH4	Kg CO2-e	Tonnes CO2-e	
Fuel	Diesel (Gal.)	10.15 Kg CO2/gal	4,279,970	727,595	43,441,696	43,442	
	Gasoline (Gal.)	8.81 kg CO2/gal	71,910	734,201	633,527	634	
	Propane (Gal.)	3.8240 mmBtu/barrel X 63.07 kg CO ₂ /mmBtu X 1 barrel/42 gal	89,650	787,127	514,804	515	
	Sub total					44,590]
Electricity	Electricity (Kwh)*	665.75lb CO2/MWh X 1 MWh/1000KWh X 1 Kg/2.2 lb X 1 tonne/1000Kg	63,119,000		16,807,580	16,808	
Blasting	ANFO or Emulsion Use (Tonnes)	tonnes CO2/Tonne explosive*	19,133			579	
Methane Release		(41 cf CH4/ton)*.4 [methane remaining after recovery]				601,541,967	
	Sub total					601,603,944	
Indirect							
Rail	Transport of coal (one-way)	Recovered Tons X one-way miles			6,909,456	6,909	
2	Rail Cars (round trip)	# Trips X Unloaded Train Tons X 2200 miles			2,686,991	2,687	
	Locomotives (round trip)	# Trips X Locomotive Tons X 2200 miles			626,965	627	
	Sub total					10,223	
Combustion		Kg CO2/short ton			432,500,000	432,500	Assumes all coal recovered would be combusted at power plan
	Sub total					442,723]
	Grand Total					602,056,891	

Variables

Variables					
Tons mined	17,300,000		Fuel	44,590]
% Shipped to U.S. Power Plants	73% From SCC	Direct	Electricity	16,808	
Tons Shiiped to U.S. Power Plants	12,629,000 Calculated (Not used as this analysis assumes that all coal recovered would be burned in power plants)		Mining	601,542,546	
Cars per Train	130 From SCC		Total Mining Sources	601,603,944	
Tons per Empty Car	23 http://www.bnsf.com/customers/equipment/coal-cars/ [see diagrams]		Total Haulage	10,223	601,614,167
Tons coal per Car	119 http://www.bnsf.com/customers/equipment/coal-cars/ [see diagrams]	Indirect	Combustion	432,500	
Tons coal/trip	15,470 Calculated		Total	442,723	1
Tons per Unloaded Train (Cars Only)	2990 Calculated				10
Locomotives Tons	200 http://www.4rail.net/reference_nam_bnsf_locos1.php				
Tons per Unloaded Train - Total	3790 Calculated				
Tons per Loaded Train (Cars Only)	18,460 Calculated				
Ton Miles per Gallon	476 https://www.epa.gov/sites/production/files/2015-12/documents/emission-factors_nov_2015.pdf				
Trips	1118 Calculated				
Railroad Miles (one way)	1,100 From SCC				
cf Mehtane/Ton coal	41 Need Source from Darryl				
methan recovery factor	0.4 Need Source from Darryl				
lbs CO2e/Mwh	665.7 https://www.epa.gov/sites/production/files/2015-12/documents/emission-factors_nov_2015.pdf				
Kg per lb	0.454				
Mwh per Kwh	0.100				
tonnes CO2/Tonne explosive	0.17 http://www.bhpbilliton.com/~/media/bhp/documents/society/regulatory/_coal/bma/cavalridgemineproject/creisgreenhousegases.pdf?lasen				
Kg CO2e/Gal. Diesell fuel	10.21 http://www.epa.gov/sites/production/files/2015-07/documents/emission-factors_2014.pdf				
Kg CO2e/Gal. Gasoline	8.78 http://www.epa.gov/sites/production/files/2015-07/documents/emission-factors_2014.pdf				
Kg CO2e/Gal. Propane	5.72 http://www.epa.gov/sites/production/files/2015-07/documents/emission-factors_2014.pdf				
Kg CO2e/Kwh	0.303 http://www.epa.gov/sites/production/files/2015-07/documents/emission-factors_2014.pdf				
Metric Tons/U.S. Tons	0.907				
CH4 Converstion to CO2e	25 http://www3.epa.gov/climatechange/Downloads/ghgemissions/US-GHG-Inventory-2015-Main-Text.pdf				
Combustion [CO2.ton]	1,675 https://www.epa.gov/sites/production/files/2016-03/documents/stationaryemissions_3_2016.pdf				
m3 per cubic foot	0.0283				
Kg per m3	0.7157				

Direct		Emission Factor	Unit Used	Tonnes CH4	Kg CO2-e	Tonnes CO2-e	
Fuel	Diesel (Gal.)	10.15 Kg CO2/gal	4,459,279	758,077	45,261,682	45,262	
	Gasoline (Gal.)	8.81 kg CO2/gal	79,846	815,228	703,443	703	
	Propane (Gal.)	3.8240 mmBtu/barrel X 63.07 kg CO ₃ /mmBtu X 1 barrel/42 gal	120,717	1,059,895	693,202	693	
	Sub total		20 	327 - 265		46,658	
Electricity	Electricity (Kwh)*	665.75lb CO2/MWh X 1 MWh/1000KWh X 1 Kg/2.2 lb X 1 tonne/1000Kg	64,869,000		17,273,577	17,274	
Blasting	ANFO or Emulsion Use (Tonnes)	tonnes CO2/Tonne explosive*	22,734		22. 22	688	
Methane Release		(41 cf CH4/ton)*.4 [methane remaining after recovery]	- 21			591,110,604	
	Sub total					591,175,224	
Indirect						28 - 18 -	
Rail	Transport of coal (one-way)	Recovered Tons X one-way miles			6,671,900	6,672	
	Rail Cars (round trip)	# Trips X Unloaded Train Tons X 2200 miles			2,686,991	2,687	
	Locomotives (round trip)	# Trips X Locomotive Tons X 2200 miles			626,965	627	
	Sub total					9,986	
Combustion		Kg CO2/short ton			425,000,000	425,000	Assumes all coal recovered would be combusted at power pla
	Sub total				626 258	434,986	
	Grand Total					591,620,195	

Variables

variables						
Tons mined	17,000,000			Fuel	46,658	1
% Shipped to U.S. Power Plants	73%	From SCC		Electricity	17,274	
Tons Shiiped to U.S. Power Plants	12,410,000	Calculated (Not used as this analysis assumes that all coal recovered would be burned in power plants)		Mining	591,111,292	
Cars per Train	130	From SCC		Total Mining Sources	591,175,224	10
Tons per Empty Car	23	http://www.brsf.com/customers/equipment/coal-cars/ [see diagrams]		Total Haulage	9,986	******
Tons coal per Car	119	http://www.brsf.com/customers/equipment/coal-cars/ [see diagrams]		Combustion	425,000	
Tons coal/trip	15,470	Calculated		Total	434,986	
Tons per Unloaded Train (Cars Only)	2990	Calculated	02		02	13
Locomotives Tons	200	http://www.4rail.net/reference_nam_bnsf_locos1.php				
Tons per Unloaded Train - Total	3790	Calculated				
Tons per Loaded Train (Cars Only)	18,460	Calculated				
Ton Miles per Gallon	476	https://www.epa.gov/sites/production/files/2015-12/documents/emission-factors_nov_2015.pdf				
Trips	1099	Calculated				
Railroad Miles (one way)	1,100	From SCC				
cf Mehtane/Ton coal	41	Need Source from Darryl				
methan recovery factor	0.4	Need Source from Darryl				
lbs CO2e/Mwh	665.7	https://www.epa.gov/sites/production/files/2015-12/documents/emission-factors_nov_2015.pdf				
Kg per Ib	0.454					
Mwh per Kwh	0.100	í l				
tonnes CO2/Tonne explosive	0.17	http://www.bhpbilliton.com/*/media/bhp/documents/society/regulatory/_coal/bma/cavalridgemineproject/c	reisgreenhousegases.pd	?la=en		
Kg CO2e/Gal. Diesell fuel	10.21	http://www.epa.gov/sites/production/files/2015-07/documents/emission-factors_2014.pdf				
Kg CO2e/Gal. Gasoline	8.78	http://www.epa.gov/sites/production/files/2015-07/documents/emission-factors_2014.pdf				
Kg CO2e/Gal. Propane	5.72	http://www.epa.gov/sites/production/files/2015-07/documents/emission-factors_2014.pdf				
Kg CO2e/Kwh	0.303	http://www.epa.gov/sites/production/files/2015-07/documents/emission-factors_2014.pdf				
Metric Tons/U.S. Tons	0.907					
CH4 Converstion to CO2e	25	http://www3.epa.gov/climatechange/Downloads/ghgemissions/US-GHG-Inventory-2015-Main-Text.pdf				
Combustion [CO2.ton]	1,675	https://www.epa.gov/sites/production/files/2016-03/documents/stationaryemissions_3_2016.pdf				
m3 per cubic foot	0.0283					
Kg per m3	0.7157					

Appendix F

2016-2021 (18 mmtpy) Spring Creek Mine GHG Calculation Notes

		(CO2e)					#s adjusted using 2015 #s		1.06	Adjustment Fac
		for OSM LBA1 EA	1					@ 17,000,000	@18,000,000	
							_	4,459,279	4,721,590	
Direct		Emission Factor	Unit Used	Tonnes CH4	Kg CO2-e	Tonnes CO2-e	•	79,846	84,543	1
uel	Diesel (Gal.)	10.15 Kg CO2/gal	4,721,590	48,207,429	48,207,429	48,207	1	120,717	127,818	
	Gasoline (Gal.)	8.81 kg CO2/gal	84,543	742,286	742,286	742		63,119,000	66,831,882	
	Propane (Gal.)	3.8240 mmBtu/barrel X 63.07 kg CO2/mmBtu X I barrel/42 gal	127,818	731,119	1,069,871	1,070		22,734	24,071	
	Sub total					50,020	1			
lectricity	Electricity (Kwh)	665.75lb CO2/MWh X I MWh/1000KWh X I Kg/2.2 lb X I tonne/1000Kg	66,831,882		20,198,756	20,199	1			
Blasting	ANFO or Emulsion Use (Tonnes)	tonnes CO2/Tonne explosive®	24,071			3,712	1			
Methane Release		(41 cf CH4/ton)*.4 [methane remaining after recovery]				149,477	1			
	Sub total					223,407				
ndirect										
Rail	Transport of coal (one-way)	Recovered Tons X one-way miles			449,234,898	449,235				
	Rail Cars (round trip)	# Trips X Unloaded Train Tons X 2200 miles			208,095,588	208,096				
	Locomotives (round trip)	# Trips X Locomotive Tons X 2200 miles			37,654,753	37,655				
	Sub total					694,985				
Combustion		Kg CO2/short ton			30,147,480,000	30,147,480	1			
	Sub total					30,842,465	1			
	Grand Total					31,065,872	1			

	Total	31,065,872	
Indirect	Combustion	30,147,480	
	Total Haulage	694,985	918,39
	Total Mining Sources	223,407	
	Mining	153,188	
Direct	Electricity	20,199	
	Fuel	50,020	

Tons mined	18,000,000
Cars per Train	130 From SCC
Tons per Empty Car	23 http://www.bnsf.com/customers/equipment/coal-cars/
Tons coal per Car	119 http://www.bnsf.com/customers/equipment/coal-cars/
Tons coal/trip	15,470 Calculated
Tons per Unloaded Train (Cars Only)	2990 Calculated
Locomotives Tons	200 http://www.4rail.net/reference_nam_bnsf_locos1.php
Tons per Unloaded Train - Total	3790 Calculated
Tons per Loaded Train (Cars Only)	18.460 Calculated
Ton Miles per Gallon	476 https://www.epa.gov/sites/production/files/2015-12/documents/emission-factors_nov_2015.pdf
Trips	1164 Calculated
Railroad Miles (one way)	1,100 From SCC
cf Mehtane/Ton coal	41 From CPE
methane recovery factor	0.4 From CPE
lbs CO2e/Mwh	665.7 https://www.epa.gov/sites/production/files/2015-12/documents/emission-factors_nov_2015.pdf
Kg per lb	0.454 Conversion
Mwh per Kwh	0.100 Conversion
Gallons of propane per barrel	42.000 http://www.neo.ne.gov/statshtml/79b.htm
tonnes CO2/Tonne explosive	0.17 http://www.bhpbilliton.com/~/media/bhp/documents/society/regulatory/_coal/bma/cavalridgemineproject/creisgreenhousegases.pdf?la=en
Kg CO2e/Gal. Diesell fuel	10.21 http://www.epa.gov/sites/production/files/2015-07/documents/emission-factors_2014.pdf
Kg CO2e/Gal. Gasoline	8.78 http://www.epa.gov/sites/production/files/2015-07/documents/emission-factors_2014.pdf
Kg CO2e/Gal. Propane	5.72 http://www.epa.gov/sites/production/files/2015-07/documents/emission-factors_2014.pdf
Kg CO2e/Kwh	0.303 http://www.epa.gov/sites/production/files/2015-07/documents/emission-factors_2014.pdf
kg CO2 per mmBtu	61.460 https://www.epa.gov/sites/production/files/2015-12/documents/emission-factors_nov_2015.pdf
Metric Tons/U.S. Tons	0.907 Conversion
CH4 Converstion to CO2e	25 http://www3.epa.gov/climatechange/Downloads/ghgemissions/US-GHG-Inventory-2015-Main-Text.pdf
Combustion [CO2.ton]	1,675 https://www.epa.gov/sites/production/files/2016-03/documents/stationaryemissions_3_2016.pdf
m3 per cubic foot	0.0283 Conversion
Kg per m3	0.7157 Conversion

Appendix F

2016-2021 (5 mmtpy) Spring Creek Mine GHG Calculation Notes

#s adjusted using 2016-2021 #s

-2021	#15					

	-	oro-zozi (5 minicpy) spring creek mine Grid Calculation No				
		(CO2e)				
		for OSM LBAT EA	5			
Direct		Emission Factor	Unit Used	Tonnes CH4	Kg CO2-e	Tonnes CO2-
Fuel	Diesel (Gal.)	10.15 Kg CO2/gai	1,311,553	13,390,953	13,390,953	13,391
	Gasoline (Gal.)	8.81 kg CO2/gal	23,484	206,191	206,191	206
	Propane (Gal.)	3.8240 mmBtu/barrel X 63.07 kg CO2/mmBtu X I barrel/42 gal	35,505	203,089	297,186	297
	Sub total					13,894
Electricity	Electricity (Kwh)	665.75lb CO2/MWh X I MWh/1000KWh X I Kg/2.2 lb X I tonne/1000Kg	18,564,412		5,610,766	5,611
Blasting	ANFO or Emulsion Use (Tonnes)	tonnes CO2/Tonne explosive*	6,315			974
Methane Release		(41 cf CH4/ton)*.4 [methane remaining after recovery]				41,521
	Sub total					62,000
Indirect						
Rail	Transport of coal (one-way)	Recovered Tons X one-way miles			34,663,187	34,663
	Rail Cars (round trip)	# Trips X Unloaded Train Tons X 2200 miles			57,804,330	57,804
	Locomotives (round trip)	# Trips X Locomotive Tons X 2200 miles			37,654,753	37,655
	Sub total					130,122
Combustion		Kg CO2/short ton			8,374,300,000	8,374,300
	Sub total					8,504,422
	Grand Total					8,566,422

	Total	8,566,422	1
Indirect	Combustion	8,374,300	
	Total Haulage	130,122	- 192,12
	Total Mining Sources	62,000	h
	Mining	42,495	-
Direct	Electricity	5,611	
	Fuel	13,894	

Tons mined	5,000,000
% Shipped to U.S. Power Plants	73% From SCC
Tons Shilped to U.S. Power Plants	3.650.000 http://www.bnsf.com/customers/equipment/coal-cars/
Cars per Train	130 http://www.bnsf.com/customers/equipment/coal-cars/
Tons per Empty Car	23 Calculated
Tons coal per Car	119 Calculated
Tons coal/trip	15,470 http://www.4rail.net/reference_nam_bnsf_locos1.php
ons per Unloaded Train (Cars Only)	2990 Calculated
Locomotives Tons	200 Calculated
Tons per Unloaded Train - Total	3790 https://www.epa.gov/sites/production/files/2015-12/documents/emission-factors_nov_2015.pdf
Tons per Loaded Train (Cars Only)	18,460 Calculated
Ton Miles per Gallon	476 From SCC
Trips	323 From CPE
Railroad Miles (one way)	1,100 From CPE
cf Mehtane/Ton coal	41 https://www.epa.gov/sites/production/files/2015-12/documents/emission-factors_nov_2015.pdf
methane recovery factor	0.4 Conversion
lbs CO2e/Mwh	665.7 Conversion
Kg per lb	0.454 http://www.neo.ne.gov/statshtml/79b.htm
Mwh per Kwh	0.100 http://www.bhpbilliton.com/~/media/bhp/documents/society/regulatory/_coal/bma/cavalridgemineproject/creisgreenhousegases.pdf?la=en
Gallons of propane per barrel	42.000 http://www.epa.gov/sites/production/files/2015-07/documents/emission-factors_2014.pdf
tonnes CO2/Tonne explosive	0.17 http://www.epa.gov/sites/production/files/2015-07/documents/emission-factors_2014.pdf
Kg CO2e/Gal. Diesell fuel	10.21 http://www.epa.gov/sites/production/files/2015-07/documents/emission-factors_2014.pdf
Kg CO2e/Gal. Gasoline	8.78 http://www.epa.gov/sites/production/files/2015-07/documents/emission-factors_2014.pdf
Kg CO2e/Gal. Propane	5.72 https://www.epa.gov/sites/production/files/2015-12/documents/emission-factors_nov_2015.pdf
Kg CO2e/Kwh	0.303 Conversion
kg CO2 per mmBtu	61.460 http://www3.epa.gov/climatechange/Downloads/ghgemissions/US-GHG-Inventory-2015-Main-Text.pdf
Metric Tons/U.S. Tons	0.907 https://www.epa.gov/sites/production/files/2016-03/documents/stationaryemissions_3_2016.pdf
CH4 Converstion to CO2e	25 Conversion
Combustion [CO2.ton]	1,675 Conversion

0.28 Adjustment Factor @ 17,000,000 @18,000,000 4,721,590 1,311,553 84,543 23,484 127,818 35,505

66,831,882 18,564,412 22,734 6,315

APPENDIX G

PM₁₀, PM_{2.5}, SO₂, NO_x, and Hg CONTRIBUTIONS FROM COAL COMBUSTION CALCULATIONS (Completed by WWC Engineering)

Appendix G

Parameters Used to Calculate Combustion Emissions

Btu per short ton	24,930,000
tons per kilogram	0.00110231
tons to generate IKilowatt-Hour	0.00052
tons to generate I Megawatt-Hour	0.52
PMI0 Emisions per Btu (kilogram per Megawatt-Hour)	0.39
PM10 Emisions per Btu (ton per Megawatt-Hour)	0.000429901
PM2.5 Emisions per Btu (kilogram per Megawatt-Hour)	0.305
PM2.5 Emisions per Btu (ton per Megawatt-Hour)	0.00013112
SO2 Emisions per Btu (kilogram per Megawatt-Hour)	7.192
SO2 Emisions per Btu (ton per Megawatt-Hour)	0.007927814
NOx Emisions per Btu (kilogram per Megawatt-Hour)	2.779
NOx Emisions per Btu (ton per Megawatt-Hour)	0.003063319
Hg Emisions per Btu (kilogram per Megawatt-Hour)	0.000028
Hg Emisions per Btu (ton per Megawatt-Hour)	0.0000031

Calculated Combustion Emissions Values

Years	2012	2013	2014	2015	Proposed Action 2016-2021	No Action 2018-2021	Total U.S. Emissions	2016-2021 Average % of U.S.
Tons mined (From SCC)	17,200,000	17,000,000	17,300,000	17,000,000	18,000,000	5,000,000	NA	NA
mw-h from coal mined	8,944,000	8,840,000	8,996,000	8,840,000	9,360,000	2,600,000	NA	NA
PM10 Emissions	3,845.0	3,800.3	3,867.4	3,800.3	4,023.9	1,117.7	20,616,000	0.02%
PM 2.5 Emissions	1,172.7	1,159.1	1,179.6	1,159.1	1,227.3	340.9	6,033,000	0.02%
SO2 Emissions	70,906.4	70,081.9	71,318.6	70,081.9	74,204.3	20,612.3	4,991,000	0.60%
NOx Emissions	27,398.3	27,079.7	27,557.6	27,079.7	28,672.7	7,964.6	12,412,000	0.23%
Hg Emissions	0.28	0.27	0.28	0.27	0.29	0.08	52.0	0.56%